NATURAL PROGRESSION



Sustainability Appraisal and Strategic Environmental Assessment for the Fareham Borough Local Plan 2036

> Sustainability Report for the Draft Plan October 2017

NATURAL PROGRESSION



Sustainability Appraisal and Strategic Environmental Assessment for the Fareham Borough Local Plan 2036

Sustainability Report for the Draft Plan

Client:	Fareham Borough Council
Report No.:	UE0192 SEA- Fareham LPR Draft Plan_5_171023
Version:	5
Status:	Final
Date:	October 2017
Author:	NP/HD
Checked:	AD
Approved:	NP

Contents

0 No	on-Technical Summary	i
0.1	About Sustainability Appraisal	i
0.2	About the Fareham Borough Local Plan 2036	i
0.3	Purpose and Context of the Sustainability Report	i
0.4	The Sustainability Appraisal Scoping Stage	ii
0.5	Appraisal of Strategic Alternatives	ii
0.6	Assessment of Alternative Options	iii
0.7	Likely Significant Effects of the Draft Local Plan	iii
0.8	Recommendations	iii
0.9	Monitoring	iii
0.10	Next Steps	iv
0.11	Consultation Arrangements	iv
1 Int	troduction	1
1.1	Purpose of this Report	1
1.2	The Fareham Borough Local Plan 2036	1
1.3	The Study Area	3
1.4	Sub-regional Context	4
1.5	Sustainable Development	4
2 M	ethodology	7
2.1	Integrated Sustainability Appraisal	7
2.2	Stages of Sustainability Appraisal	8
2.3	Approach to the Assessment	8
2.4	Limitations to the Assessment	11
3 Sc	oping	13
3.1	Scoping Report	13
3.2	Scoping Consultation	13
3.3	Policy, Plan and Programme Review	13
3.4	Baseline Data Collation	14

	3.5	Key Sustainability Issues	14
	3.6	The Sustainability Appraisal Framework	16
4	Test	ing Objectives and Identifying Alternatives	19
	4.1	Vision and Objectives of the Local Plan	19
	4.2	Assessing the Plan's Objectives against the SA Objectives	20
	4.3	Responding to the Requirements of the SEA Directive	21
	4.4	Alternatives to the Plan as Proposed: Draft Plan Stage	22
5	Ass	essment of Reasonable Alternatives	45
	5.1	Individual Developable Sites	45
	5.2	Strategic Alternatives for Residential and Employment Land	46
6	Ass	essment of Draft Local Plan	65
	6.1	High Level Assessment of Policies	65
	6.2	Detailed Assessment Matrices	65
	6.3	Appraisal Commentary by SA Objective	66
	6.4	SA1: To Provide Good Quality and Sustainable Housing for All	66
	6.5	SA2: To Conserve and Enhance Built and Cultural Heritage	70
	6.6	SA3: To Conserve and Enhance the Character of the Landscape	72
	6.7	SA4: To Promote Accessibility and Encourage Travel by Sustainable Means	74
	6.8	SA5: To Minimise Carbon Emissions and Promote Adaptation to Climate Change	75
	6.9	SA6: To Minimise Air, Water, Light and Noise Pollution	76
	6.10	SA7: To Conserve and Enhance Biodiversity	77
	6.11	SA8: To Conserve and Manage Natural Resources	78
	6.12	SA9: To Strengthen the Local Economy and Provide Accessible Jobs	78
	6.13	SA10: To Enhance the Vitality and Viability of Centres and Respect the Settlement Hierarchy	79
	6.14	SA11: To Create a Healthy and Safe Community	79
	6.15	Cumulative Effects Assessment	80
7	Miti	gation and Monitoring	83
	7.1	Summary of Mitigation	83
	7.2	Requirements for Monitoring	85
	7.3	Monitoring Framework	86
8	Sum	mary and Consultation Arrangements	89



8.1 Summary and Next Steps	89
8.2 Consultation Arrangements	90
References and Bibliography	91
Appendix A: Annex 1 of the SEA Directive	Α
Appendix B: Consultation Analysis	c
Appendix C: Policy, Plan & Programme Review	D
Appendix D: Baseline Data	F
Appendix E: Sustainability Appraisal Framework	н
Appendix F: High Level Assessment – Long List of Developa	ble Sites J
Appendix G: Rationale for Site Selection or Rejection	L
Appendix H: High Level Assessment – Strategic Residential	Alternatives N
Appendix I: High Level Assessment – Strategic Employment	Alternatives P
Appendix J: High Level Assessment – Draft Plan Policies	R
Appendix K: Detailed Assessment Matrices	т

List of Tables and Figures

Table 2.1: SA stages and those addressed in this report	8
Table 2.2: Significance matrix	11
Table 3.1: Receptor themes	15
Table 3.2: SA Objectives	17
Table 4.1: Local Plan Key Strategic Priorities	20
Table 4.2: Compatibility assessment between plan objectives and SA Objectives	21
Table 4.3: Strategic alternatives for residential development	25
Table 4.4: Strategic alternatives for employment development	31
Table 5.1: High level assessment of strategic alternatives for residential development	48
Table 5.2: High level assessment of strategic alternatives for employment development	61
Table 6.1: Cumulative, synergistic and indirect effects	80
Table 7.1: Summary of proposed mitigation	83
Table 7.2: Proposed monitoring framework	86
Figure 1.1: The five guiding principles of the UK Sustainable Development Strategy	5
Figure 4.1: Generating and refining development options and strategic alternatives	22
Figure 4.2: Strategic residential alternative 1A	33
Figure 4.3: Strategic residential alternative 1B	34
Figure 4.4: Strategic residential alternative 2A	35
Figure 4.5: Strategic residential alternative 2B	36
Figure 4.6: Strategic residential alternative 2C	37
Figure 4.7: Strategic residential alternative 2D	38
Figure 4.8: Strategic residential alternative 2E	39
Figure 4.9: Strategic residential alternative 2F	40
Figure 4.10: Strategic residential alternative 3A	41
Figure 4.11: Strategic residential alternative 3B	42
Figure 4.12: Strategic residential alternative 3C	43
Figure 6.1: Proposed allocations at the Draft Plan stage (borough)	67
Figure 6.2: Proposed allocations at the Draft Plan stage (west)	68
Figure 6.3: Proposed allocations at the Draft Plan stage (east)	69

Abbreviations

- ALC Agricultural Land Classification
- AQMA Air Quality Management Area
- BMV Best and Most Versatile (agricultural land)
- BOA Biodiversity Opportunity Areas
- BRT Bus Rapid Transit
- CCMA Coastal Change Management Area
- CEMP Construction Environmental Management Plan
- CHP Combined Heat and Power
- DAM Detailed Assessment Matrix
- Dpa Dwellings per annum
- Dph Dwellings per hectare
- DSP Development Sites and Policies
- GIS Geographic Information Systems
- HLA High Level Assessment
- HRA Habitats Regulations Assessment
- LCA Landscape Character Assessment
- LLCA Local Landscape Character Area
- LVIA Landscape and Visual Impact Assessments
- NO₂ Nitrogen dioxide
- NPPF National Planning Policy Framework
- NPPG National Planning Practice Guidance
- OAHN(u) Objectively Assessed Housing Need Update
- PPP Policies, plans or programmes

- PUSH Partnership for Urban South Hampshire
- SA Sustainability Appraisal
- SAC Special Area of Conservation
- SEA Strategic Environmental Assessment
- SHLAA Strategic Housing Land Availability Assessment
- SHMA Strategic Housing Market Assessment
- SINC Site of Importance for Nature Conservation
- SPA Special Protection Area
- SPS Spatial Position Statement
- SPZ Source Protection Zone
- SSSI Site of Special Scientific Interest



0 Non-Technical Summary

0.1 About Sustainability Appraisal

- 0.1.1 A Sustainability Appraisal (SA) is being carried out alongside development of the Fareham Borough Local Plan 2036.
- 0.1.2 Local Planning Authorities such as Fareham Borough Council use SA to assess plans against a set of sustainability objectives developed in consultation with local stakeholders and communities. This assessment helps the Council to identify the relative environmental, social and economic performance of possible strategic, policy and site options, and to evaluate which of these may be more sustainable.
- 0.1.3 SA is a statutory process incorporating the requirements of the European Union Strategic Environmental Assessment Directive.

0.2 About the Fareham Borough Local Plan 2036

0.2.1 The Local Plan will set the planning strategy for the borough and address emerging housing and employment needs for a period of 20 years up to 2036. The plan will encompass the entirety of the borough including Welborne but the Welborne Plan will continue to apply as well. The Draft Plan sets out proposed strategic and development management policies, development allocations and actions to meet the environmental, social and economic challenges facing the borough. When adopted the Local Plan will provide a strategy for the distribution, scale and form of development and supporting infrastructure, a set of proposals to deliver the strategy, policies against which to assess planning applications, and proposals for monitoring the success of the plan.

0.3 Purpose and Context of the Sustainability Report

- 0.3.1 The purpose of this Sustainability Report is to:
 - Identify, describe and evaluate the likely significant effects of the Local Plan and its reasonable alternatives; and
 - Provide an early and effective opportunity for statutory consultees, interested parties and the public to offer views on any aspect of the SA process which has been carried out to date.
- 0.3.2 The Sustainability Report contains:
 - An outline of the contents and main objectives of the Local Plan and its relationship with other plans, programmes and strategies;
 - Relevant aspects of the current state of the environment and key sustainability issues for the borough;
 - The SA Framework against which the Local Plan has been assessed;
 - An appraisal of alternative strategic directions that the Local Plan could reasonably take;

- An assessment of alternative options for meeting Local Plan strategy;
- An explanation of the likely significant effects of the Draft Plan in sustainability terms;
- The measures envisaged to prevent, reduce and as fully as possible offset any significant adverse effects which may arise as a result of the Local Plan;
- A description of the measures envisaged concerning monitoring; and
- The next steps for the SA.

0.4 The Sustainability Appraisal Scoping Stage

0.4.1 An SA Scoping Report was prepared and submitted to stakeholders for consultation in February 2016. This set out the intended scope and level of detail to be included in the Sustainability Report and included a plan, programme and strategy review, an evidence base for the assessment, key issues and environmental challenges to address, and an SA Framework of appraisal objectives against which the Local Plan could be assessed. Following consultation on the Scoping Report, the information presented in the document was updated to take account of the responses received.

0.5 Appraisal of Strategic Alternatives

0.5.1 Following the scoping stage, the SA team undertook an assessment of a number of strategic alternatives for the Local Plan. The

following bullets summaries those strategic alternatives which were considered to be reasonable, and which were therefore subject to appraisal in the following chapters:

- Option 1 is based on a Welborne delivery trajectory that delivers approximately 5,000 homes by 2036. This scenario relies on land ownership agreements occurring naturally, without the need for Compulsory Purchase, and on delivery starting as soon as a permission is granted. This option delivers approximately 1,000 houses more at Welborne over the plan period, than Options 2 or 3. There were two variants to Option 1, both of which included a range of brownfield and greenfield development allocations, the main difference being in the amount of greenfield development at Portchester and the site at Cranleigh Road in particular;
- Option 2 is based on a Welborne delivery trajectory that delivers approximately 4,000 homes by 2036. This allows for a much more realistic delivery scenario which is most likely to happen on balance of probability, given the evidence. This option delivers approximately 1,000 houses fewer at Welborne over the plan period than Option 1. There were six variants to Option 2, including a wide range of brownfield and greenfield development options; and
- Option 3 is also based a Welborne delivery trajectory that delivers approximately 4,000 homes by 2036. There were three variants to Option3, which included a number of brownfield and greenfield development options, but none of them included the Cranleigh Road site in Portchester.

0.5.2 The findings of the assessment of strategic alternatives subsequently informed and influenced the development of early drafts of the Local Plan.

0.6 Assessment of Alternative Options

- 0.6.1 The next stage was to assess alternative options for delivering the plan's overall strategy. A long list of 174 developable sites were considered as possible candidates for future development. This long list of sites was subject to two kinds of assessment.
- 0.6.2 Firstly each site was assessed against a range of spatial constraints data to ensure consistency in approach and robustness in site selection. The assessments examined the suitability of each site according to its relative accessibility, previous uses and potential for contamination, landscape or ecological impact, loss of agricultural land, flood risk, and proximity to sources of, or sensitive receptors to pollution. A range of designated features were also addressed, including nearby heritage assets, important landscapes and nature conservation sites. Secondly, a high level assessment was made of each site's relative sustainability performance against the SA Objectives. High level assessments were also carried out for the emerging strategic alternatives and policies for the Local Plan.

0.7 Likely Significant Effects of the Draft Local Plan

0.7.1 The Council used the initial site assessments and appraisal for strategic alternatives to select the preferred development strategy and proposed allocations for future development. The preferred

development strategy was then taken forward for more detailed assessment, together with the allocations and remaining policies for the Local Plan.

0.7.2 A summary of the potential effects of the Draft Plan, presented by SA Objective, is given at Chapter 6 of the main report. Overall, significant long-term positive sustainability effects are predicted to result from the Local Plan, particularly in relation to provision of housing, accessible travel, economy and jobs, and the vitality and viability of centres. Nevertheless, significant negative or mixed effects are also predicted, especially in relation to biodiversity, air, soil and water resources, heritage assets, landscape character, and natural resources, although many of these impacts have been minimise through the development strategy and are capable of being mitigated.

0.8 Recommendations

0.8.1 Whilst the Draft Plan as it stands brings a range of positive sustainability effects, a number of recommendations were proposed to help minimise negative impacts and maximise the sustainability performance of the plan. These are summarised at section 7.1 of the main report.

0.9 Monitoring

0.9.1 The Sustainability Report provides a proposed monitoring framework to measure the Local Plan's implementation in relation to aspects of the environmental, social and economic baseline which

are assessed as likely to be significantly affected, or where opportunities for an improvement in sustainability performance may arise. Monitoring for the SA will be aligned with or incorporated within monitoring that is scheduled for the plan itself, both to avoid duplication and ensure that appropriate remedial action can be taken. Monitoring measures are listed at section 7.3 of the main report.

0.10 Next Steps

0.10.1 Following publication of the Draft Plan, and its Sustainability Report and evidence base, representations will be analysed by the Council and the SA team. Modifications to both the Local Plan and its Sustainability Appraisal may be made in response to consultation, and any significant changes to the plan will be subject to additional appraisal. Further public consultation is scheduled for the Publication Local Plan and its Sustainability Report prior to an Examination in Public.

0.11 Consultation Arrangements

0.11.1 The Sustainability Report is being made available for consultation as part of the Draft Plan consultation in autumn 2017 and can be viewed at:

http://www.fareham.gov.uk/planning/farehamlocal planreview.aspx 0.11.2 Alternatively hard copies can be viewed at:

Planning Strategy and Regeneration Fareham Borough Council Civic Offices, Civic Way, Fareham, Hampshire PO16 7AZ

0.11.3 Responses to this consultation exercise should be sent to:

Planning Strategy and Regeneration Fareham Borough Council Civic Offices, Civic Way, Fareham, Hampshire PO16 7AZ planningpolicy@fareham.gov.uk

1 Introduction

1.1 Purpose of this Report

- 1.1.1 This Sustainability Report has been prepared for Fareham Borough Council as part of the combined Sustainability Appraisal (SA) and Strategic Environmental Assessment (SEA) process for the Fareham Borough Local Plan 2036.
- 1.1.2 The Sustainability Report has been produced in compliance with the Town and Country Planning (Local Planning) (England) Regulations 2012 and Environmental Assessment of Plans and Programmes Regulations 2004. It incorporates the Environmental Report which is required in accordance with EU Directive 2001/42/EC on Environmental Assessment of Plans and Programmes (the SEA Directive).
- 1.1.3 The report presents an appraisal of the Draft Plan which has been prepared in accordance with Regulation 18 of the 2012 Regulations, and forms part of the evidence base upon which the plan is based.

1.2 The Fareham Borough Local Plan 2036

- 1.2.1 Currently the development plan for Fareham Borough is comprised of the following documents:
 - Local Plan Part 1: Core Strategy (adopted August 2011);
 - Local Plan Part 2: Development Sites and Policies (DSP) Plan (adopted June 2015);
 - Local Plan Part 3: The Welborne Plan (adopted June 2015); and
 - Hampshire Minerals and Waste Plan (adopted October 2013).
- 1.2.2 During examination of the DSP and Welborne Plans the Inspector acknowledged that the Core Strategy was adopted prior to publication of the National Planning Policy Framework (NPPF; DCLG, 2012) and does not therefore constitute an up to date, NPPF-compliant development plan with respect to objectively assessed housing need. However, he was satisfied that the plans formed a sound interim basis for development provided that the development plan was subject to an early review to take account of objectively assessed housing needs, alongside a range of other considerations.
- 1.2.3 The new Local Plan will set the planning strategy for the borough and address emerging housing and employment needs for a period of 20 years up to 2036. It will encompass the entirety of the borough including Welborne but the Welborne Plan will continue to apply as well. The Draft Plan sets out proposed strategic and development management policies, development allocations and actions to meet the environmental, social and economic challenges facing the borough. When adopted the Local Plan will provide a strategy for the distribution, scale and form of development and supporting infrastructure, a set of proposals to



deliver the strategy, policies against which to assess planning applications, and proposals for monitoring the success of the plan.

- 1.2.4 The spatial development strategy proposed by the Draft Plan includes:
 - Provision for approximately 11,300 new dwellings and 130,000m² of new employment floorspace;
 - The strategic site at Welborne to provide a new Garden Village community delivering approximately 6,000 new dwellings and 20 hectares of employment land;
 - The strategic employment site at Daedalus to support the Enterprise Zone and deliver an additional 52,000m² over and above that already planned;
 - Strategic opportunities at Fareham Town Centre contributing around 600 dwellings as part of a wider regeneration strategy;
 - Greenfield clusters of residential-led development at Warsash-Greenaway Lane, Segensworth and Newgate Lane South, delivering approximately 1,575 dwellings; and
 - > Development allocations on previously developed and greenfield land to meet remaining needs, but otherwise strictly controlled development outside of urban areas.
- 1.2.5 Box 1 sets out the key facts relating to the Fareham Borough Local Plan 2036.

Box 1: Fareham Borough Local Plan 2036 – Key Facts								
Name of Responsible Authority:	Fareham Borough Council							
Title of programme:	Fareham Borough Local Plan 2036							
What prompted the plan (e.g. legislative, regulatory or administrative provision):	It is a Local Development Document prepared in accordance with the Planning and Compulsory Purchase Act 2004 and The Town and Country Planning (Local Planning) (England) Regulations 2012							
Subject (e.g. transport):	Spatial development planning							
Period covered:	2016 to 2036							
Frequency of updates:	As needed to maintain currency and relevance							
Area covered:	The administrative area of Fareham Borough							
Purpose and scope of the plan:	 Establishes the strategic spatial strategy Allocates sites to meet the borough's development needs between 2016 and 2036 Sets development management policies against which individual proposals can be assessed 							
Contact point:	Planning Strategy and Regeneration Fareham Borough Council Civic Offices, Civic Way, Fareham, Hampshire PO16 7AZ Telephone: 01329 236100 Email: <u>planningpolicy@fareham.gov.uk</u>							



1.3 The Study Area

- 1.3.1 Fareham borough is a coastal area lying between the two cities of Portsmouth and Southampton on the south coast of Hampshire. It covers an area of over 77 square kilometres, being 13 kilometres long from east to west and has a population of approximately 114,300 (June 2014) living in 47,553 households. Whilst over half of the land area is still rural, the borough is mainly urban in character consisting of a number of sizeable settlements which are located close to each other. In an area of high development pressure, there is a risk of further settlement coalescence. The majority of the population reside within Fareham which is the largest town with a population of around 35,800. The western ward settlements (Sarisbury, Locks Heath, Park Gate, Swanwick, Warsash and Titchfield Common) together are a similar size to Fareham (34,000 population), whilst Portchester in the east of borough has a population of 7,000 people¹. Other key settlements include Whiteley, Titchfield and Stubbington. The borough has been sub-divided into five spatial planning areas to guide development of the Local Plan: Fareham, Portchester, Crofton, Titchfield and the Western Wards.
- 1.3.2 The borough is well connected to the M27 motorway, which runs east-west through the north of the borough giving easy access to Southampton and Portsmouth, the rest of Hampshire and beyond; it does however suffer from heavy congestion, particularly at peak periods. Good rail links exist between Fareham, Portchester and Swanwick, particularly to Portsmouth and Southampton and further afield to Winchester, London and other major centres. The international airport near Southampton and the ferry port at Portsmouth give easy access to continental destinations. Regular passenger and vehicle ferry services also operate from Portsmouth and Southampton to the Isle of Wight.
- 1.3.3 Over 30,000 people (March 2011) commute to jobs outside the borough and consequently selfcontainment is low at 52%. Portsmouth is a major destination for out-commuters, which are almost matched in size by the number of in-commuters from Gosport to Fareham. The large flows of commuters in and out of the borough contribute to traffic congestion in and around Fareham and associated air quality issues.
- 1.3.4 The borough contains attractive countryside and coastal areas, its boundaries being defined by the river Hamble, the Solent and Portsmouth Harbour. For a borough of its size, there is an extensive variety of semi-natural landscapes including chalk downland, coastal saltmarsh and mudflats, grasslands, wetlands and ancient woodlands. The rich biodiversity of the area results in large parts of the coast from Burridge on the River Hamble, to Hill Head and Portsmouth Harbour being of international nature conservation value, whilst nationally important Sites of Special Scientific Interest (SSSI) are located at Portsdown Hill and in the estuaries of the Upper Hamble and Fareham Lake.
- 1.3.5 The borough has a rich cultural heritage as represented by the range of protected historic features, which extends to 432 listed buildings, 13 conservation areas, five scheduled monuments and one protected wreck. Particular features of interest include the grade I listed and scheduled monument of Portchester Castle, the scheduled monuments of Titchfield Abbey

¹ Neighbourhood Statistics: Key Figures for People and Society: Population and Migration. Accessed online [6/1/16].



and the WWI heavy anti-aircraft gunsite at Monument Farm, and the wreck of the Grace Dieu, the largest of Henry V's 'great ships' and probably one of the largest clinker vessels ever built.

1.3.6 Approximately 60% of the borough is rural and it benefits from an overall surplus of open space, although there is a varying shortfall in certain types of open space from settlement to settlement. The borough's coastal location results in parts of it being subject to periodic tidal flooding, though this is not widespread. The borough is crossed by three rivers, the Meon, Hamble and Wallington. Localised flooding is experienced along these, some of which is also tidal.

1.4 Sub-regional Context

- 1.4.1 Fareham Borough is a member of the Partnership for Urban South Hampshire (PUSH) and as such the Council is an active participant in strategic sub-regional planning both at the Member and Officer level. Further to the publication of the South Hampshire Strategic Housing Market Assessment (SHMA; GL Hearn, 2014) and Objectively Assessed Housing Need Update (OAHN(u); GL Hearn, 2016), the PUSH Spatial Position Statement (SPS; 2016) sets out the overall need for and distribution of development in South Hampshire to 2034. The SPS also considers environmental constraints and impacts, economic development and employment analysis, along with infrastructure capacity and consideration of what new infrastructure might be needed across South Hampshire.
- 1.4.2 The SPS forms a significant part of the statutory duty to co-operate with neighbouring authorities on planning issues with cross-boundary impacts which the Localism Act places on all local authorities. It sets overall development targets for Fareham borough of 10,460 dwellings and 119,000m² employment floorspace between 2011 and 2034. In planning for development over the period to 2036, the Draft Plan strategic housing provision of 11,300 exceeds OAHN(u) by 8%, while its strategic employment provision for 130,000m² exceeds the PUSH target by 9%.

1.5 Sustainable Development

1.5.1 The UK's sustainable development agenda is shaped by the Sustainable Development Strategy, Securing the Future (March, 2005) and in planning terms by the National Planning Policy Framework, which replaced previous national planning policy (Planning Policy Statements and Planning Policy Guidance notes) in March 2012. The NPPF includes a presumption in favour of sustainable development, which it goes on to interpret in a planning context with reference to the Sustainable Development Strategy.

The UK Sustainable Development Strategy

1.5.2 Securing the Future (2005) suggests that for a policy to be sustainable, it must respect all five of the principles set out in Figure 1.1. The strategy also recognises that some policies, while underpinned by all five principles, will place more emphasis on certain principles than others. The strategy states that "we want to achieve our goals of living within environmental limits and a just society, and we will do it by means of a sustainable economy, good governance, and



sound science" (Securing the Future, 2005). It states that the five guiding principles are promoted through four shared priorities:

"Sustainable Consumption and Production – Sustainable consumption and production is about achieving more with less. This means not only looking at how goods and services are produced, but also the impacts of products and materials across their whole lifecycle and building on people's awareness of social and environmental concerns. This includes reducing the inefficient use of resources which are a drag on the economy, so helping boost business competitiveness and to break the link between economic growth and environmental degradation.

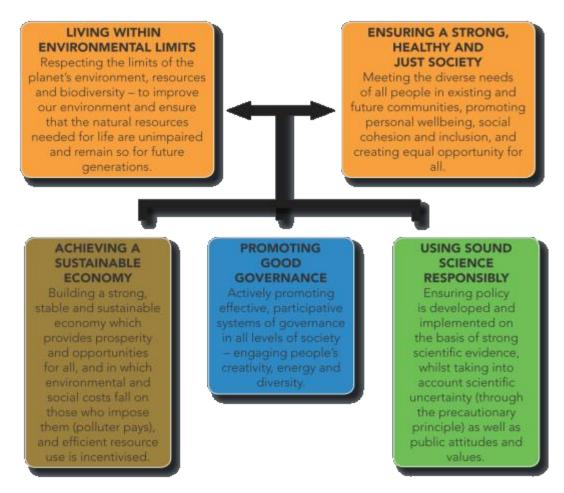


Figure 1.1: The five guiding principles of the UK Sustainable Development Strategy

"Climate Change and Energy – The effects of a changing climate can already be seen. Temperatures and sea levels are rising, ice and snow cover are declining, and the consequences could be catastrophic for the natural world and society. Scientific evidence points to the release of greenhouse gases, such as carbon dioxide and methane, into the atmosphere by human activity as the primary cause of climatic change. We will seek to secure a profound change in the way we generate and use energy, and in other activities that release these gases. At the same time we must prepare for the climate change that cannot now be avoided. We must set a good example and will encourage others to follow it.

UE

"Natural Resource Protection and Environmental Enhancement – Natural resources are vital to our existence and that of communities throughout the world. We need a better understanding of environmental limits, environmental enhancement and recovery where the environment is most degraded to ensure a decent environment for everyone, and a more integrated policy framework.

"Sustainable Communities – Our aim is to create sustainable communities that embody the principles of sustainable development at the local level. This will involve working to give communities more power in the decisions that affect them and working in partnership at the right level to get things done. The UK uses the same principles of engagement, partnership, and programmes of aid in order to tackle poverty and environmental degradation and to ensure good governance in overseas communities. These priorities for action within the UK will also help to shape the way the UK works internationally, in ensuring that our objectives and activities are aligned with international goals."

1.5.3 The Sustainability Appraisal for the Fareham Borough Local Plan 2036 incorporates these key principles at the heart of the assessment process.

2 Methodology

2.1 Integrated Sustainability Appraisal

- 2.1.1 The Local Plan is subject to the following assessments:
 - Sustainability Appraisal; and
 - Strategic Environmental Assessment.
- 2.1.2 A Habitats Regulations Assessment (under the Conservation of Habitats and Species Regulations 2010 (as amended)) is also being carried out, but is reported separately.
- 2.1.3 Strategic Environmental Assessment is a systematic process for evaluating the environmental consequences of proposed plans or programmes to ensure environmental issues are fully integrated and addressed at the earliest appropriate stage of decision making. Strategic Environmental Assessment was introduced to the UK through EU Directive 2001/42/EC. In England the Directive was transposed via the Environmental Assessment of Plans and Programmes Regulations 2004.
- 2.1.4 Sustainability Appraisals are broader and promote sustainable development through integration of environmental, social and economic considerations into the plan's preparation. Sustainability Appraisal is a requirement of the Planning and Compulsory Purchase Act 2004 and applies to local development documents. Integrated SA combines these processes to allow for a single appraisal to be carried out by integrating the requirements of SEA into the SA process. SA should therefore fulfil the requirements for producing an Environmental Report under Annex 1 of the SEA Directive (see Appendix A which also includes a compliance checklist).
- 2.1.5 In the interests of efficiency, following guidelines and the desire to avoid duplication, the two assessment types, SA and SEA, are integrated under the umbrella of SA and are being undertaken simultaneously for the Local Plan. The combined approach is based upon the following principles:
 - SA Objectives are used for appraising potential impacts of plan policies and proposals on various environmental, social and economic components;
 - Baseline and spatial information including environmental, social and economic factors is collected and collated. Predicted effects of plan policies and proposals are evaluated against the baseline and likely evolution thereof in the absence of the plan;
 - Alternative options and preferred options for the plan are appraised using an SA Framework, combined with careful consideration of baseline conditions; and
 - Decision-making criteria are devised for all SA Objectives to assist in monitoring delivery of the plan and any significant effects thereof.



2.2 Stages of Sustainability Appraisal

- 2.2.1 Table 2.1 provides a summary of the procedural steps for the appraisal, based on both the *Planning Practice Guidance*² and *A Practical Guide to the SEA Directive* (ODPM, 2005a). The steps shaded in blue are the stages addressed in this report. The second column indicates where information about each respective stage can be found in this document.
- 2.2.2 This Sustainability Report has been prepared to accompany consultation on the Draft Plan. It presents information on the SA process carried out to date and incorporates an appraisal of reasonable alternatives to the plan as proposed. Further assessment will take place following consultation. Chapter 8 discusses the next steps for the SA process.

Stage A: Setting the context & objectives, establishing the baseline and deciding on the scope	Location in this report
1. Identify other relevant policies, plans, programmes, & sustainability objectives	Section 3.3
2. Collect baseline information	Section 3.4
3. Identify environmental issues and challenges	Section 3.5
4. Develop the Sustainability Appraisal Framework	Section 3.6
5. Consult on the scope of the Sustainability Report	Section 3.2
Stage B: Developing and refining alternatives and assessing effects	
1. Test the Plan objectives against the SA Framework	Section 4.2
2. Develop the Plan options including reasonable alternatives	Section 4.4
3. Evaluate the likely effects of the Plan and alternatives	Sections 5 & 6
4. Consider ways of mitigating adverse, and maximising beneficial effects	Section 7.1
5. Propose measures to monitor the significant effects of implementing the Plan	Section 7.3
Stage C: Prepare the Sustainability Report	
Including all requirements of the SEA Directive	Entire document
Stage D: Seek representations on the Sustainability Report & Plan	
1. Consult the consultation bodies & public on the Plan and Sustainability Report	n/a
2. Appraise significant changes resulting from representations, amend the Plan	n/a
Stage E: Post-adoption reporting and monitoring	
1. Prepare and publish the Post-Adoption Statement	n/a
2. Monitor the significant effects of implementing the Plan	n/a
3. Respond to adverse effects	n/a

Table 2.1: SA stages and those addressed in this report

2.3 Approach to the Assessment

2.3.1 The proposed policies, site allocations and alternatives considered for inclusion in the Local Plan are assessed against the baseline and SA Framework using a four-stage process.

² DCLG (2015): Planning Practice Guidance: Strategic Environmental Assessment and Sustainability Appraisal Paragraph 013. Reference ID: <u>11-013-20140306</u>. Accessed online [6/5/17].



Spatial site assessment

2.3.2 Each potential site allocation is assessed against a range of spatial constraints data to ensure consistency in approach and robustness in site selection. The assessments examined the suitability of each site according to its relative accessibility, previous uses and potential for contamination, landscape or ecological impact, loss of agricultural land, flood risk, and proximity to sources of, or sensitive receptors to pollution. A range of designated features were also addressed, including nearby heritage assets, important landscapes and nature conservation sites. The assessment was carried out in ArcGIS 10.3 using 52 separate geo-environmental datasets (as listed at the end of the Site Options Assessment report³).

High level assessment

- 2.3.3 Drawing on the results of the site assessments, the high level assessment uses the SA Framework, review of plans, programmes and policies and baseline data to assess each policy and site proposal in broad terms. Findings are presented in matrix format. The main function of the high level assessment is to identify whether or not the policy options and the long list of sites considered for allocation are likely to bring positive, negative or uncertain effects in relation to the SA Objectives.
- 2.3.4 A benefit of this approach is that a wide range of policy and site options can be assessed and compared, which can then be scrutinised in further detail if a significant number of uncertainties or potential negative effects arise. Proposals are given a score against each SA Objective ranging from Strong Positive, Positive or Neutral, to Negative, Strong Negative or Mixed/Uncertain. This helps identify at a strategic level whether or not the assessment requires a more detailed examination or whether satisfactory conclusions may be drawn from the high-level assessment, without the need for further detailed analysis of a particular policy option or site. Within this SA, proposals which are taken forward for detailed assessment are those which are appraised as having greater negative than positive effects overall, or those with one or more strong negative impacts on at least one SA Objective.

Detailed assessment

- 2.3.5 Where potential negative effects or uncertainties are identified through the high level assessment in association with a particular policy, option or site, a secondary level of assessment takes place to examine the proposal in more detail. This process uses Detailed Assessment Matrices to scrutinise potential negative or uncertain effects identified by the high level assessment.
- 2.3.6 Detailed Assessment Matrices address the range of criteria identified in Annex II of the SEA Directive when determining the likely (positive or negative) significance of effects (Box 2 below), providing a greater level of detail than the high level assessment stage. Detailed Assessment Matrices thus include information relating to:
 - A description of the predicted effect;
 - > The duration of the effect: whether the effect is long, medium or short term;

³ The Site Options Assessment report can be viewed at: <u>http://www.fareham.gov.uk/planning/farehamlocalplanreview.aspx</u>



- The frequency of the effect: whether it will be intermittent or ongoing;
- Whether the effect is temporary or permanent;
- > The geographic importance of the receptor: local, sub/regional, national or international;
- > The magnitude of effect;
- The scale of significance;
- Whether mitigation is required/possible to reduce the effect; and
- Suggestions for mitigating the effect, or potential improvements to the proposals.
- 2.3.7 The Detailed Assessment Matrices include potential mitigation measures to limit predicted adverse effects where they arise. At a strategic level it is often difficult to assess significant effects in the absence of widespread data. Instead, orders of magnitude are used, based on the geographic importance of the receptor and impact magnitude. Table 2.2 illustrates this order of magnitude for positive and negative effects.

Box 2: Criteria for the assessment of significant effects

<u>Criteria for determining the likely significance of effects referred to in Article 3(5) of the SEA Directive</u> The characteristics of plans and programmes, having regard, in particular, to

a. the degree to which the plan or programme sets a framework for projects and other activities, either with regard to the location, nature, size and operating conditions or by allocating resources;

b. the degree to which the plan or programme influences other plans and programmes including those in a hierarchy;

c. the relevance of the plan or programme for the integration of environmental considerations in particular with a view to promoting sustainable development;

d. environmental problems relevant to the plan or programme;

e. the relevance of the plan or programme for the implementation of Community legislation on the environment (e.g. plans and programmes linked to waste management or water protection).

Characteristics of the effects and of the area likely to be affected, having regard, in particular, to

- a. the probability, duration, frequency and reversibility of the effects;
- b. the cumulative nature of the effects;
- c. the transboundary nature of the effects;

d. the risks to human health or the environment (e.g. due to accidents);

e. the magnitude and spatial extent of the effects (geographical area and size of the population likely to be affected);

f. the value and vulnerability of the area likely to be affected due to:

special natural characteristics or cultural heritage;

exceeded environmental quality standards or limit values; intensive land-use;

the effects on areas or landscapes which have a recognised national, Community or international protection status.

Cumulative effects assessment

2.3.8 As required by the SEA Regulations, cumulative, synergistic and indirect effects are identified and evaluated during the assessment. An explanation of these is as follows:



- Indirect effects are effects that are not a direct result of the plan, but occur away from the original action or as a result of a complex pathway;
- Cumulative effects arise where several developments each have insignificant effects but together have a significant effect, or where several individual effects of the plan have a combined effect; and
- Synergistic effects interact to produce a total effect greater than the sum of the individual effects.

		Impact Magnitude									
		Negative					Positive				
		High	Medium	Low	Negligible		Negligible	Low	Medium	High	
U a	International	Severe	Severe	Major	Moderate	_	Moderate	Major	Optimum	Optimum	
Iraphic rtance	National	Severe	Major	Moderate	Minor	Neutral	Minor	Moderate	Major	Optimum	
Geogi Impor	Regional	Major	Moderate	Minor	Negligible	_	Negligible	Minor	Moderate	Major	
	Local	Moderate	Minor	Negligible	Negligible		Negligible	Negligible	Minor	Moderate	

Table 2.2: Significance matrix

2.4 Limitations to the Assessment

2.4.1 It is acknowledged that there are a number of limitations and difficulties surrounding the Sustainability Appraisal process, predominantly stemming from the nature of strategic assessment at the plan level, using secondary data. These limitations often lead to assessment conclusions being based on professional judgement rather than empirical fact, informed by the best available data and experience of the assessor, together with contributions by statutory consultation bodies and other interested parties. These limitations, and any further limitations identified during later assessment stages, are stated to ensure that judgements based on professional opinion are clearly identified.

Limitations to scoping and baseline information

2.4.2 The main issue faced during scoping concerned the identification of relevant baseline information. In some cases data has not been available at the required resolution to allow key issues to be determined at the borough, settlement or spatial planning area scale. In addition, limited information is available on environmental limits and in some cases indicators are no longer monitored. In others, data are available but not collected to common standards or timeframes, making comparative assessments against regional or national benchmarks impractical. The Detailed Assessment Matrices include a column stating confidence of assessment according to a high, medium or low scoring. Many of the Detailed Assessment Matrices include ratings of medium or low confidence. This reflects the lack of data, information associated with environmental limits or that the assessment conclusions are informed appraisals rather than affirmative decisions. To address these issues, monitoring proposals should seek address data gaps as well as monitor the effects of the plan.

Implementation of the Local Plan

2.4.3 The sustainability effects of the Local Plan will largely be dependent on how the plan is implemented. The plan provides a broad picture of the location and type of new development, while setting standards for factors such as design and infrastructure provision. How the developments perform in sustainability terms is very much dependent on what happens at the micro-scale. For example if new development does not comply with the aspirations presented in the plan (for example related to water or energy efficiency, viability, infrastructure requirements and affordable housing) then the positive effects highlighted under the policies addressing these topics will be reduced. In another example, the effect on resource use of new development proposed through the plan will depend on the exact nature of how new houses, offices, shops and community facilities are designed and built, the layout of development, and the actions of the people who will live and work there. It is therefore noted that the sustainability performance of the plan will be dependent on the implementation of the policies and strategic allocations in particular.

Mitigation measures

- 2.4.4 The Detailed Assessment Matrices set out a number of mitigation measures for reducing the potential negative effects of the Local Plan. However, these are necessarily broad-brush in approach because the design of mitigation measures to offset the negative effects of the plan will sometimes only realistically be achievable at the project level. The extent to which proposed mitigation measures will offset adverse effects is therefore open to interpretation.
- 2.4.5 Consequently, the SA process has not attempted to "upgrade" the assessment results to more positive findings through a presumption that the proposed mitigation measures will be delivered and meet their full potential to offset potential negative effects. Clearly where uncertainty of mitigation prevails, monitoring of the residual effect is crucial.

Tension between environmental, social and economic factors

- 2.4.6 Sustainability Appraisal considers social and economic as well as environmental effects. An often stated weakness of the SA process is that environmental considerations can be underrepresented, while social and economic gains are over-emphasised. This may be for a number of reasons, such as the social and economic focus of a plan, the ambitious objectives of regeneration programmes, or the range and structure of an SA Framework.
- 2.4.7 Environmental sustainability considerations have been fully considered through the SA process for the Local Plan by utilising a set of SA Objectives which comprehensively represent environmental sustainability considerations. The summary of appraisal findings presented in Chapter 6 has purposefully separated the environmental sustainability objectives from the socio-economic objectives, and no attempt has been made to justify negative environmental effects on the basis of beneficial socio-economic effects. While the approach of separating out environmental effects is for transparency, the Council intends to take a balanced judgment as a whole, taking into account where net benefits outweigh the costs in formulating the plan's strategy.



3 Scoping

3.1 Scoping Report

- 3.1.1 The first phase of the SA was the scoping stage. Scoping is the process of deciding the scope and level of detail of an SA, including the environmental and sustainability effects to be considered, the assessment methods to be used, and the structure and contents of the Sustainability Report. The purpose of the Scoping Report is to set the criteria for assessment (including the SA objectives), and establish the baseline data and other information, including a review of relevant policies, programmes and plans.
- 3.1.2 The Scoping Report presents information in relation to the following tasks:
 - Identifying other relevant policies, plans and programmes, and sustainability objectives;
 - Collecting baseline information;
 - Identifying sustainability opportunities and challenges; and
 - Developing the SA Framework.

3.2 Scoping Consultation

- 3.2.1 The Scoping Report was published for consultation for a period of five weeks from 22 February to 29 March 2016⁴.
- 3.2.2 Responses were received from the three statutory consultation bodies (Environment Agency, Historic England and Natural England) and a range of other respondents. Appendix B contains an analysis of scoping consultation responses including a description of how the comments have been taken into account. Following receipt of responses the SA information, including baseline data and the SA Framework, was updated. The updated SA information is included in this Sustainability Report.

3.3 Policy, Plan and Programme Review

- 3.3.1 The Local Plan may be influenced in various ways by other policies, plans or programmes (PPPs), or by external sustainability objectives such as those put forward in other strategies or initiatives. The SA process aims to take advantage of potential synergies with these PPPs and address any inconsistencies and constraints.
- 3.3.2 The Scoping Report presented an evaluation of the key PPPs that are likely to be relevant to the SA process and development within Fareham borough. Each PPP is summarised with a review of the general issues it raises, together with any specific objectives or sustainability

⁴ The Scoping Report can be viewed at: <u>http://www.fareham.gov.uk/planning/local_plan/sustainabilityappraisal.aspx</u>



requirements that could affect or be addressed by the Local Plan. The review was updated in response to comments at the scoping consultation stage, and is re-published at Appendix C.

3.4 Baseline Data Collation

- 3.4.1 A key part of the scoping process is the collection of baseline data. The purpose of the baseline review is to help define key opportunities and challenges facing the area which might be addressed by the Local Plan. It provides an evidence base against which the predicted effects of the plans to be effectively appraised.
- 3.4.2 The baseline sections in the Scoping Report provided a review of social, economic and environmental conditions within the borough, and their likely evolution in the absence of the plan. The data were collated utilising a wide range of secondary data sources, mapped with Geographic Information Systems (GIS) data where available to provide a spatial perspective. The data are presented through tables, text and GIS mapping, and all data sources are referenced as appropriate. Where available, data are presented for each of the five spatial planning areas for the borough (Fareham, Portchester, Crofton, Titchfield and the Western Wards). This enables more specific information to be included on the communities and areas most affected by the key issues, to help identify areas most in need of change.
- 3.4.3 The baseline data are presented through a themed series of receptors of positive or negative effects; see Table 3.1. The themes incorporate the environmental receptors derived from Annex I(f) of the SEA Directive (see Appendix A): biodiversity, flora and fauna, population, human health, soil, water, air, climatic factors, material assets, cultural heritage (including architectural and archaeological heritage), landscape and the inter-relationship between these factors. These were expanded to reflect the purpose of a Sustainability Appraisal.
- 3.4.4 One of the purposes of consultation on the Scoping Report was to seek views on whether the data selected are appropriate. Comments were received from a range of stakeholders and in some cases new sources of baseline information were provided or suggested. The baseline data (as updated following scoping consultation) is contained in Appendix D. The main update to the baseline data is the new *Fareham Landscape Assessment* (LDA Design, 2017) which is comprised of a Landscape Character Assessment and a Sensitivity Assessment.

3.5 Key Sustainability Issues

3.5.1 Drawing on the PPP review and the baseline data, the Scoping Report also set out a series of key sustainability issues. The key issues enable the SA process to identify the potential scope of cumulative effects and to focus on the main constraints and opportunities which may be addressed through local development. The key issues were then used to inform the development of the SA Framework, and are listed alongside baseline data at Appendix D.

Table 3.1: Receptor themes

Theme	SEA Directive	Datasets				
		Transportation infrastructure				
Accessibility and		Car ownership, commuting and modal share				
transportation	Population	Traffic flows				
		Accessibility				
		Air pollution sources				
Air quality	Air	Air quality hotspots				
		Air quality management				
		Habitats				
Biodiversity and	Biodiversity, flora and	Species				
geodiversity	fauna	Nature conservation designations				
		Geological features				
		Greenhouse gas emissions: sources & trends				
		Energy consumption				
Climate change	Climatic factors	Effects of climate change				
		Climate change adaptation				
		Economic sectors				
		Business demography				
F f t	Material assets	Employment sectors				
Economic factors		Land supply				
		Education and skills				
		Schools capacity				
Green infrastructure	Interrelationships	Green infrastructure assets				
and ecosystems	between all other	Accessibility to semi-natural or open space				
services	receptors	Ecosystems services				
		Health indicators				
Health	Human health	Healthcare inequalities				
		Participation in sports and fitness activities				
		Historic development of the borough				
Historic environment	Cultural heritage	Designated and non-designated sites and areas				
	Cultural hentage	Archaeological assets				
		Heritage at risk				
		Housing stock, type, tenures and completions				
Housing	Population	House prices and affordability				
	Material assets	Housing market areas				
		Vacancy rates				
		Homelessness				
		Landscape and townscape character				
Landscape	Landscape	Landscape sensitivity assessment				
Landscope	Lundscupe	The South Downs National Park				
		Tranquillity				



Theme	SEA Directive	Datasets				
		Minerals				
		Waste and recycling				
Material assets	Material assets	Renewable energy				
		Infrastructure delivery				
		Previously developed land				
		Population size, structure, density and growth				
		Age and ethnicity				
Population and quality	Population	Migration and community patterns				
of life		Indices of Multiple Deprivation				
		Unemployment				
		Crime				
Soil	Soil	Soil resource				
2011	2011	Soil quality				
		Watercourses				
	Water resources					
Water	Water	Water quality				
		Flood risk				
		Coastal defence				

3.6 The Sustainability Appraisal Framework

- 3.6.1 The purpose of the SA Framework is to provide a means of ensuring that the Local Plan considers the sustainability needs of the area in terms of its social, environmental and economic effects. It enables the sustainability effects of the plan to be described, analysed and compared.
- 3.6.2 The SA Framework consists of sustainability objectives which, where practicable, can be expressed in the form of targets, the achievement of which is measurable using indicators. There is no statutory basis for setting objectives but they are a recognised way of considering the sustainability effects of a plan and comparing alternatives, and as such provide the basis from which effects of the plan can be tested consistently.
- 3.6.3 The SA Objectives were derived through consideration of the PPP review, the baseline data collection, and the key sustainability issues identified for the plan area. Alongside these, the SEA environmental receptors identified in Annex I (f) of the SEA Directive (Appendix A) were a key determinant when considering which SA Objectives should be used for appraisal purposes. The objectives address the social and economic requirements of Sustainability Appraisal, while also retaining a high degree of relevance to SEA. The SA Objectives seek to reflect each of these influences to ensure the assessment process is robust, balanced and comprehensive.
- 3.6.4 Following the receipt of responses on the Scoping Report, the SA Framework was updated to address the comments received. Table 3.2 lists the SA Objectives, while the full SA Framework of objectives and decision-making criteria is given at Appendix E.

Table 3.2: SA Objectives

#	Objective
1	To provide good quality and sustainable housing for all
2	To conserve and enhance built and cultural heritage
3	To conserve and enhance the character of the landscape
4	To promote accessibility and encourage travel by sustainable means
5	To minimise carbon emissions and promote adaptation to climate change
6	To minimise air, water, light and noise pollution
7	To conserve and enhance biodiversity
8	To conserve and manage natural resources (water, land, minerals, agricultural land, materials)
9	To strengthen the local economy and provide accessible jobs available to residents of the borough
10	To enhance the vitality and viability of centres and respect the settlement hierarchy
11	To create a healthy and safe community

This page is intentionally blank.

4 Testing Objectives and Identifying Alternatives

4.1 Vision and Objectives of the Local Plan

- 4.1.1 The vision for the Local Plan is reproduced in Box 3.
- 4.1.2 Key Strategic Priorities form the link between the vision and the development strategy and are listed in Table 4.1. They are the objectives needed to fulfil the vision. The policies and delivery programme within the Local Plan show how they can be achieved within the plan period. The vision and objectives build on and reflect Borough's emerging Corporate Strategy.

Box 3: Fareham Borough Local Plan 2036 Vision

Fareham Borough will offer a high quality of life to all residents and be an attractive, safe and pleasant place to live, work and visit. It will be a sustainable and increasingly prosperous place, with low levels of crime and unemployment and good access to community facilities, jobs, leisure, shops, open space and services.

The Borough will accommodate development to address the need for new homes and employment space in Fareham Borough. The new housing will address the particular needs in the Borough, such as our ageing population and creating attractive places to live.

The new employment space will be located in the most appropriate locations that are attractive to the market and acceptable in terms of environment impact. Existing employment areas and zones will be supported and all decisions made will seek a sustainable future for the employment provision in the Borough and its associated jobs.

Welborne Garden Village will see significant development and associated infrastructure provision, including new schools and works to Junction 10 of the M27.

Fareham Borough will retain its identity, including the identity of its individual settlements within the Borough, through measures that seek to retain the valued open landscapes and settlement definition. This will preserve one of the many aspects that are good about Fareham.

The special environments and heritage assets of the Borough will continue to be appropriately protected. The Borough's valued open spaces, sports provision and leisure and community facilities will be protected.

Fareham Borough will have a strong and diverse economy with improved levels of self-containment with people working from home, or close to home with opportunities for public transport use and other sustainable travel choices maximised.

The Town Centre and other retail areas will be retained and regeneration opportunities that support the town and district centres, whilst making efficient use of any developable land is these locations, will be encouraged.

Significant road improvements will take place, such as the Newgate and Stubbington bypass, which will relieve traffic congestion issues and associated air quality problem areas. Wherever possible other highway works will be undertaken to support development and minimise the impacts to our highway network and those that use it.



Table 4.1: Local Plan Key Strategic Priorities

Local Plan Key Strategic Priorities

Strategic Priority 1: Address the housing and employment needs by the end of the plan period in an appropriate and sustainable manner, creating places people want to live or where businesses want to locate.

Strategic Priority 2: Focus development within the urban area and away from the valued landscapes and spaces that contribute to settlement definition.

Strategic Priority 3: Ensure high quality design that responds to local character is integral to all development proposals in the Borough.

Strategic Priority 4: Ensure that infrastructure is planned prior to development, and delivered at the appropriate points alongside development, to meet the changing needs of our residents and businesses.

Strategic Priority 5: Provide a sustainable and secure future for Fareham Town Centre, district centres and other retail areas, maintaining and improving their vitality and viability.

Strategic Priority 6: In Fareham Town Centre utilise appropriate regeneration and redevelopment opportunities that also provide for some of the Borough's housing need as informed by 'Planning the Future of Fareham Town Centre'.

Strategic Priority 7: Create places that encourage healthy lifestyles and provide for the community through the provision of leisure and cultural facilities, recreation and open space and the opportunity to walk and cycle to destinations.

Strategic Priority 8: Provide new housing which incorporates a mix of tenure, size and type to meet the Borough's needs and enable accommodation for all, this includes addressing the specific needs of the ageing population.

Strategic Priority 9: Protect and enhance the Borough's landscape features, valued landscape, biodiversity and the local, national and international nature designations.

Strategic Priority 10: Appropriately manage and protect the Borough's historical assets including Conservation Areas, Listed Buildings and Scheduled Ancient Monuments.

Strategic Priority 11: Provide for the provision of Neighbourhood Planning in accordance with the Localism Act, other relevant Acts and Regulations.

Strategic Priority 12: Protect those things that are good and important to Fareham and its residents, businesses and visitors

Strategic Priority 13: Provide a mix of jobs and employment opportunities through protecting and further enhancing viable and important employment areas and zones, and providing for the future employment floorspace

4.2 Assessing the Plan's Objectives against the SA Objectives

4.2.1 Current guidelines on SA/SEA (the NPPG and ODPM, 2005a) require that the plan's objectives are assessed for compatibility with the SA Objectives. Table 4.2 presents a compatibility appraisal of the Local Plan Key Strategic Priorities against the SA Objectives to meet this requirement. The assessment shows that the plan objectives broadly support the full range of SA Objectives and that there is a good degree of compatibility between the two sets of objectives. Some potential for conflict exists between plan objectives which drive towards



economic, housing or larger scale development, and SA Objectives which provide for environmental protection, but these largely depend on the how the objective would be implemented.

SEA					Loca	al Plan S	Strateg	ic Prior	ities				
SEA V	1	2	3	4	5	6	7	8	9	10	11	12	13
1	 ✓ 	 ✓ 	 ✓ 	 ✓ 	\checkmark	 ✓ 	 ✓ 	\checkmark	?	?	\checkmark	\checkmark	\checkmark
2	?	~	~	?	?	?	 ✓ 	?	~	\checkmark	\checkmark	\checkmark	?
3	?	 ✓ 	 ✓ 	?	✓	 ✓ 	 ✓ 	?	 ✓ 	 ✓ 	 ✓ 	 ✓ 	?
4	?	✓	✓	✓	✓	✓	 ✓ 	 ✓ 	✓	✓	\checkmark	✓	?
5	?	 ✓ 	✓	✓	✓	✓	 ✓ 	?	✓	✓	\checkmark	✓	?
6	?	 ✓ 	 ✓ 	?	\checkmark	?	 ✓ 	?	 ✓ 	 ✓ 	 ✓ 	 ✓ 	?
7	?	~	 ✓ 	?	\checkmark	 ✓ 	 ✓ 	?	\checkmark	 ✓ 	 ✓ 	 ✓ 	?
8	?	~	~	?	\checkmark	?	 ✓ 	?	\checkmark	 ✓ 	 ✓ 	 ✓ 	?
9	 ✓ 	 ✓ 	√	\checkmark	\checkmark	 ✓ 	 ✓ 	 ✓ 	?	?	\checkmark	\checkmark	\checkmark
10	 ✓ 	 ✓ 	~	\checkmark	\checkmark	 ✓ 	 ✓ 	 ✓ 	\checkmark	 ✓ 	\checkmark	\checkmark	\checkmark
11	 ✓ 	 ✓ 	~	 ✓ 	\checkmark	 ✓ 	 ✓ 	 ✓ 	\checkmark	 ✓ 	 ✓ 	 ✓ 	\checkmark
 ✓ 		Comp	atible		?	Pote	entially i	ncompa	tible	×	Inc	ompati	ble

Table 4.2: Compatibility assessment between plan objectives and SA Objectives

4.3 Responding to the Requirements of the SEA Directive

4.3.1 The SEA Directive requires that the Environmental Report should consider:

'Reasonable alternatives taking into account the objectives and the geographical scope of the plan or programme' and give 'an outline of the reasons for selecting the alternatives dealt with' (Article 5.1 and Annex I (h)).

4.3.2 The NPPG⁵ additionally states that SA should compare the reasonable alternatives, including the preferred approach, and assess these against the baseline environmental, economic and social characteristics of the area and the likely situation if the Local Plan were not to be adopted. It should predict and evaluate the effects of the preferred approach and reasonable alternatives, and identify the significant positive and negative effects of each alternative. It should outline the reasons the alternatives were selected, the reasons the rejected options were not taken forward and the reasons for selecting the preferred approach in light of the alternatives.

⁵ DCLG (2015): Planning Practice Guidance: Strategic Environmental Assessment and Sustainability Appraisal Paragraph 018. Reference ID: <u>11-018-20140306</u>. Accessed online [6/5/17].



4.4 Alternatives to the Plan as Proposed: Draft Plan Stage

- 4.4.1 Following the conclusion of the scoping stage, the assessment team contributed to the development of reasonable alternatives for the Draft Plan. The purpose of this interaction between the SA and the plan was to inform and influence its development and to provide an early and effective sustainability input. The following sections describe the process carried out to date and how the identification and assessment of alternative options has informed and influenced the development of the Draft Plan.
- 4.4.2 The Draft Plan includes site specific allocations in order to meet the housing and employment needs of the borough. The approach to determining the selection of sites and a preferred development strategy began with an understanding of overall development needs, the extent to which they are already met, what existing commitments might contribute during the plan period, and which other land parcels are likely to be deliverable and acceptable in planning and sustainability terms. Figure 4.1 illustrates the process of generating and refining residential site options and strategic alternatives; a similar process was carried out for employment land. As can be seen, Sustainability Appraisal featured at three main stages during the generation and refinement of development options and strategic alternatives. "Site Selection Priorities" and "Additional Refining Points" are outlined in chapter three of the Draft Plan.

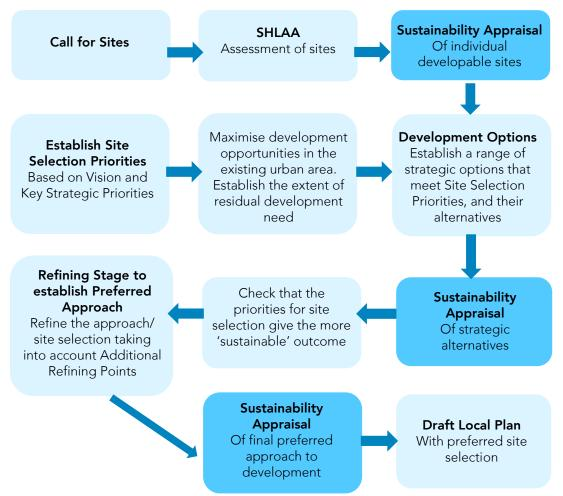


Figure 4.1: Generating and refining development options and strategic alternatives

Individual developable sites

- 4.4.3 In order to meet housing and employment needs for the next 20 years, the Council has to identify suitable sites and broad locations for both housing and employment use. During November and December 2015 the Council invited developers, landowners, agents, individuals and other interested parties to submit details of sites they wished to be considered for future housing or employment development in Fareham Borough. To be considered within the assessment, the sites submitted for potential housing development had to be capable of delivering 5 or more dwellings.
- 4.4.4 All of the sites submitted during the Call for Sites exercise were assessed for their development potential as part of the Strategic Housing Land Availability Assessment (SHLAA). The purpose of the SHLAA is to identify a future supply of land which is suitable, available and achievable for development uses over the plan period. This approach ensures that all potentially available land is assessed together as part of plan preparation to identify which sites or broad locations are the most suitable and deliverable for a particular use.
- 4.4.5 Following the Call for Sites and SHLAA, the Council identified a long list of 174 developable⁶ sites that could help to meet identified housing and employment land needs. The long listed sites, together with their approximate yield (number of dwellings or amount of employment floorspace), were supplied to the assessment team to carry out the initial spatial and high level assessments, as described at section 2.3. This process was carried out iteratively as the Council continued to identify all potentially available sites, with the results fed back to the Council in November 2016 and January, March, June and September 2017.
- 4.4.6 During this process 27 sites were excluded from the long list of developable sites. The final assessment results for the remaining 147 were presented in a Site Options Assessment report in September 2017⁷, a summary of which is provided at section 5.1 and Appendix F. The reasons for selecting or rejecting each individual site are listed in Appendix G

Strategic alternatives for residential and employment land

- 4.4.7 In total, eleven reasonable alternatives for a preferred residential development strategy were devised by the Council, formed of three main options each with a series of sub-options. Strategic alternatives for residential development are depicted on Figure 4.2 to Figure 4.12 and summarised in Table 4.3, together with an outline of the reasons for their selection and, where relevant, eventual rejection. Options 1A and 1B were not in the end considered to be reasonable alternatives but had already been assessed at the high level stage, the results of which are presented for information.
- 4.4.8 The availability of reasonable alternatives for a preferred employment development strategy was more limited, partly due to existing policy priorities such as the new community at

⁷ The Site Options Assessment report can be viewed at: <u>http://www.fareham.gov.uk/planning/farehamlocalplanreview.aspx</u>



⁶ Deliverable sites are those which are suitable, available and achievable, and are likely to be deliverable within years 1 to 5 of the plan period. Developable sites are those which are suitable, but have limited availability or achievability. They may become deliverable within years 6 to 10 of the plan period. Suitable sites are those which are suitable for a particular use, but are not currently available or achievable; they may become deliverable during years 10+ of the plan period.

Welborne and the Solent Enterprise Zone at Daedalus, and partly in consideration of the marketability of potential sites to commercial developers. Six strategic alternatives were devised, however, three of these were not considered to be reasonable and are not considered in the appraisal. Strategic alternatives for employment development are summarised in Table 4.4, together with an outline of the reasons for their selection and, where relevant, eventual rejection.

4.4.9 An appraisal of the strategic alternatives for residential and employment land is presented in Chapter 5.

Preferred development strategy

4.4.10 The preferred development strategy is comprised of residential option 2F and employment option 6. The reasons for selecting these as the preferred approach are:

Residential option 2F

- Maximises developable sites in the urban area;
- Focuses on regeneration and redevelopment opportunities in Fareham Town Centre;
- Focuses on larger developable housing sites (typically 400-700 homes in size) that are better placed (by virtue of their scale) to achieve place making and wider benefits whilst also being distributed in different areas of the Borough;
- A preference towards those sites that have lower landscape sensitivity;
- Provides a mix of site sizes; and
- A preference towards urban extension sites that provide a logical extension to the existing urban area and/or a defendable urban edge for the future.

Employment option 6

- Maximises developable sites in the urban area, in or adjacent to existing employment areas;
- A preference towards those sites that have lower landscape sensitivity; and
- Provides a mix of site sizes.
- 4.4.11 An appraisal of the preferred development strategy is presented in Chapter 6.

Table 4.3: Strategic alternatives for residential development

Option 1A	Option 1B
Summary:	Summary:
Option 1A is based on a Welborne delivery trajectory that delivers approximately 5,000 homes by 2036. This scenario relies on land ownership agreements occurring naturally, without the need for Compulsory Purchase, and on delivery starting as soon as a permission is granted. This option delivers approximately 1000 houses more at Welborne over the plan period, than Options 2 or 3.	Option 1B is based on a Welborne delivery trajectory that delivers approximately 5,000 homes by 2036. This scenario relies on land ownership agreements occurring naturally, without the need for Compulsory Purchase, and on delivery starting as soon as a permission is granted. This option delivers approximately 1000 houses more at Welborne over the plan period, than Options 2 or 3.
In addition to Welborne, Option 1A includes existing Local Plan residential allocations, regeneration sites in Fareham Town Centre and Warsash Maritime Academy, the site at Cranleigh Road, Portchester, and proposed allocations focused on three Greenfield Clusters: Warsash Greenaway Lane; Segensworth; and Portchester Downend.	In addition to Welborne, Option 1B includes existing Local Plan residential allocations, regeneration sites in Fareham Town Centre and Warsash Maritime Academy, and proposed allocations focused on three Greenfield Clusters: Warsash Greenaway Lane; Segensworth; and Portchester Downend. Reasons for selection:
Reasons for selection:	 Maximises brownfield development & the delivery of Welborne
 Maximises brownfield development & the delivery of Welborne Reduces spread of greenfield development by focus on 3 clusters Larger greenfield development sites are more likely to deliver meaningful infrastructure Greenfield clusters are all in areas of lower landscape sensitivity Allows for loss of a s78 planning appeal for the greenfield site at Cranleigh Road 	 Reduces spread of greenfield development d the dentery of Webonie Reduces spread of greenfield development by focus on 3 clusters Larger greenfield development sites are more likely to deliver meaningful infrastructure Greenfield clusters are all in areas of lower landscape sensitivity Allows for win of a s78 planning appeal for the greenfield site at Cranleigh Road
Reasons for rejection: Not considered to be a reasonable alternative because:	
 Not considered to be a reasonable alternative because: Relies on very challenging/unrealistic delivery scenario at Welborne Relies on challenging delivery of Fareham Town Centre sites 	 Relies on very challenging/unrealistic delivery scenario at Welborne Relies on challenging delivery of Fareham Town Centre sites Planning appeal for the site at Cranleigh Road was eventually lost

Option 2A

Summary:

Option 2A is based on a Welborne delivery trajectory that delivers approximately 4,000 homes by 2036. This trajectory allows for a much more realistic delivery scenario which is most likely to happen on balance of probability, given the evidence. This option delivers approximately 1000 houses fewer at Welborne over the plan period than Option 1.

In addition to Welborne, Option 2A includes existing Local Plan residential allocations, regeneration sites in Fareham Town Centre and Warsash Maritime Academy, the sites at Cranleigh Road and Romsey Avenue, Portchester, and proposed allocations focused on three Greenfield Clusters: Warsash Greenaway Lane; Segensworth; and Portchester Downend.

Reasons for selection:

- Maximises brownfield development & the realistic delivery of Welborne
- Reduces spread of greenfield development by focus on 3 clusters
- Larger greenfield development sites are more likely to deliver meaningful infrastructure
- Greenfield clusters are all in areas of lower landscape sensitivity
- Allows for loss of a s78 planning appeal for the greenfield site at Cranleigh Road
- Residual need met on neighbouring site at Romsey Avenue

Reasons for rejection:

- Relies on challenging delivery of Fareham Town Centre sites
- Portchester Downend cluster cannot be wholly delivered as an appropriate highway solution has not been confirmed
- Disproportionate distribution of development across Borough; majority of greenfield development focused in just Warsash and Portchester

Option 2B

Summary:

Option 2B is based on a Welborne delivery trajectory that delivers approximately 4,000 homes by 2036. This allows for a much more realistic delivery scenario which is most likely to happen on balance of probability, given the evidence. This option delivers approximately 1000 houses fewer at Welborne over the plan period than Option 1.

In addition to Welborne, Option 2B includes existing Local Plan residential allocations, regeneration sites in Fareham Town Centre and Warsash Maritime Academy, the site at Cranleigh Road, Portchester, proposed allocations focused on three Greenfield Clusters (Warsash Greenaway Lane; Segensworth; and Portchester Downend) and a range of sites near Swanwick railway station.

Reasons for selection:

- Maximises brownfield development & the realistic delivery of Welborne
- Reduces spread of greenfield development by focus on 3 clusters
- Larger greenfield development sites are more likely to deliver meaningful infrastructure
- Greenfield clusters are all in areas of lower landscape sensitivity
- Allows for loss of a s78 planning appeal for the greenfield site at Cranleigh Road
- Residual need met through a range of small sites in a highly sustainable location close to Swanwick railway station

Reasons for rejection:

- Relies on challenging delivery of Fareham Town Centre sites
- Portchester Downend cluster cannot be wholly delivered as an appropriate highway solution has not been confirmed
- Disproportionate distribution of development across Borough; majority of greenfield development focused in just Warsash, Portchester and Park Gate/Swanwick

Option 2C	Option 2D
Summary:	<u>Summary:</u>
Option 2C is based on a Welborne delivery trajectory that delivers approximately 4,000 homes by 2036. This trajectory allows for a much more realistic delivery scenario which is most likely to happen on balance of probability, given the evidence. This option delivers approximately 1000 houses fewer at Welborne over the plan period than Option 1.	Option 2D is based on a Welborne delivery trajectory that delivers approximately 4,000 homes by 2036. This trajectory allows for a much more realistic delivery scenario which is most likely to happen on balance of probability, given the evidence. This option delivers approximately 1000 houses fewer at Welborne over the plan period than Option 1.
In addition to Welborne, Option 2C includes existing Local Plan residential allocations, regeneration sites in Fareham Town Centre and Warsash Maritime Academy, the site at Cranleigh Road, Portchester, proposed allocations focused on three Greenfield Clusters (Warsash Greenaway Lane; Segensworth; and Portchester Downend) and a range of sites in Wallington.	In addition to Welborne, Option 2D includes existing Local Plan residential allocations, regeneration sites in Fareham Town Centre and Warsash Maritime Academy, the site at Cranleigh Road, Portchester, proposed allocations focused on three Greenfield Clusters (Warsash Greenaway Lane; Segensworth; and Portchester Downend) and a spread of urban fringe sites across the borough.
Reasons for selection:	Reasons for selection:
 Maximises brownfield development & the realistic delivery of Welborne Reduces spread of greenfield development by focus on 3 clusters Larger greenfield development sites are more likely to deliver meaningful infrastructure Greenfield clusters are all in areas of lower landscape sensitivity Allows for loss of a s78 planning appeal for the greenfield site at Cranleigh Road Residual need met through a range of sites in an area of low landscape sensitivity at Wallington 	 Maximises brownfield development & the realistic delivery of Welborne Reduces spread of greenfield development by focus on 3 clusters Larger greenfield development sites are more likely to deliver meaningful infrastructure Greenfield clusters are all in areas of lower landscape sensitivity Allows for loss of a s78 planning appeal for the greenfield site at Cranleigh Road Residual need met through a spread of urban fringe sites in across the borough to achieve distributed development
 Relies on challenging delivery of Fareham Town Centre sites 	Reasons for rejection:
 Portchester Downend cluster cannot be wholly delivered as an appropriate highway solution has not been confirmed Disproportionate distribution of development across Borough; majority of greenfield development focused in just Warsash, Portchester and Wallington 	 Relies on challenging delivery of Fareham Town Centre sites Portchester Downend cluster cannot be wholly delivered as an appropriate highway solution has not been confirmed Highly distributed approach; includes a number of peripheral urban fringe sites

Option 2E

Summary:

Option 2E is based on a Welborne delivery trajectory that delivers approximately 4,000 homes by 2036. This trajectory allows for a much more realistic delivery scenario which is most likely to happen on balance of probability, given the evidence. This option delivers approximately 1000 houses fewer at Welborne over the plan period than Option 1.

In addition to Welborne, Option 2E includes existing Local Plan residential allocations, regeneration sites in Fareham Town Centre and Warsash Maritime Academy, the sites at Cranleigh Road and Romsey Avenue, Portchester, proposed allocations focused on four Greenfield Clusters (Warsash Greenaway Lane; Segensworth; Portchester Downend; and Newgate Lane South) and a spread of urban fringe sites across the borough.

Reasons for selection:

- Maximises brownfield development & the realistic delivery of Welborne
- Reduces spread of greenfield development by focus on 4 clusters
- Larger greenfield development sites are more likely to deliver meaningful infrastructure
- Allows for loss of a s78 planning appeal for the greenfield site at Cranleigh Road
- Residual need met on neighbouring site at Romsey Avenue and through a spread of urban fringe sites in across the borough which are likely to be deliverable in years 1 to 5 of plan period

Reasons for rejection:

- Relies on challenging delivery of Fareham Town Centre sites
- Portchester Downend cluster cannot be wholly delivered as an appropriate highway solution has not been confirmed
- Number of urban fringe sites selected in uncontained locations; could give rise to further inappropriate development

Option 2F

Summary:

Option 2F is based on a Welborne delivery trajectory that delivers approximately 4,000 homes by 2036. This trajectory allows for a much more realistic delivery scenario which is most likely to happen on balance of probability, given the evidence. This option delivers approximately 1000 houses fewer at Welborne over the plan period than Option 1.

In addition to Welborne, Option 2F includes existing Local Plan residential allocations, realistic regeneration sites in Fareham Town Centre and Warsash Maritime Academy, the sites at Cranleigh Road and Romsey Avenue, Portchester, proposed allocations focused on three Greenfield Clusters (Warsash Greenaway Lane; Segensworth; and Newgate Lane South), a reduced scheme at Portchester Downend and a spread of urban fringe sites across the borough.

Reasons for selection:

- Maximises brownfield development & the realistic delivery of Welborne
- Reduces spread of greenfield development by focus on 3 clusters
- Larger greenfield development sites are more likely to deliver meaningful infrastructure
- Allows for loss of a s78 planning appeal for the greenfield site at Cranleigh Road
- Prioritises Cranleigh Road / Romsey Avenue over Downend Farm, thereby reducing overall greenfield development at Portchester
- Residual need met through a spread of urban fringe sites in across the borough which are likely to be deliverable in years 1 to 5 of plan period

Reasons for rejection:

Not rejected (preferred option)

Option 3A

Summary:

Option 3A is based on a Welborne delivery trajectory that delivers approximately 4,000 homes by 2036. This trajectory allows for a much more realistic delivery scenario which is most likely to happen on balance of probability, given the evidence. This option delivers approximately 1000 houses fewer at Welborne over the plan period than Option 1.

In addition to Welborne, Option 3A includes existing Local Plan residential allocations, regeneration sites in Fareham Town Centre and Warsash Maritime Academy, proposed allocations focused on three Greenfield Clusters (Warsash Greenaway Lane; Segensworth; and Portchester Downend) and a range of sites near Swanwick railway station and at Wallington.

Reasons for selection:

- Maximises brownfield development & the realistic delivery of Welborne
- Reduces spread of greenfield development by focus on 3 clusters
- Larger greenfield development sites are more likely to deliver meaningful infrastructure
- Greenfield clusters are all in areas of lower landscape sensitivity
- Allows for win of a s78 planning appeal for the greenfield site at Cranleigh Road
- Residual need met through a range of small sites in a highly sustainable location close to Swanwick railway station, and sites in an area of low landscape sensitivity at Wallington

Reasons for rejection:

- Relies on challenging delivery of Fareham Town Centre sites
- Planning appeal for the site at Cranleigh Road was eventually lost
- Portchester Downend cluster cannot be wholly delivered as an appropriate highway solution has not been confirmed

Option 3B

Summary:

Option 3B is based on a Welborne delivery trajectory that delivers approximately 4,000 homes by 2036. This trajectory allows for a much more realistic delivery scenario which is most likely to happen on balance of probability, given the evidence. This option delivers approximately 1000 houses fewer at Welborne over the plan period than Option 1.

In addition to Welborne, Option 3B includes existing Local Plan residential allocations, regeneration sites in Fareham Town Centre and Warsash Maritime Academy, proposed allocations focused on three Greenfield Clusters (Warsash Greenaway Lane; Segensworth; and Portchester Downend) and a spread of urban fringe sites across the borough.

Reasons for selection:

- Maximises brownfield development & the realistic delivery of Welborne
- Reduces spread of greenfield development by focus on 3 clusters
- Larger greenfield development sites are more likely to deliver meaningful infrastructure
- Greenfield clusters are all in areas of lower landscape sensitivity
- Allows for win of a s78 planning appeal for the greenfield site at Cranleigh Road
- Residual need met through a spread of urban fringe sites in across the borough to achieve distributed development

Reasons for rejection:

- Relies on challenging delivery of Fareham Town Centre sites
- Planning appeal for the site at Cranleigh Road was eventually lost
- Portchester Downend cluster cannot be wholly delivered as an appropriate highway solution has not been confirmed
- Highly distributed approach; includes a number of small urban fringe sites

Option 3C

Summary:

Option 3C is based on a Welborne delivery trajectory that delivers approximately 4,000 homes by 2036. This trajectory allows for a much more realistic delivery scenario which is most likely to happen on balance of probability, given the evidence. This option delivers approximately 1000 houses fewer at Welborne over the plan period than Option 1.

In addition to Welborne, Option 3C includes existing Local Plan residential allocations, realistic regeneration sites in Fareham Town Centre and Warsash Maritime Academy, and proposed allocations focused on four Greenfield Clusters (Warsash Greenaway Lane; Segensworth; Portchester Downend; and Newgate Lane South).

Reasons for selection:

- Maximises brownfield development & the realistic delivery of Welborne
- Reduces spread of greenfield development by focus on 4 clusters
- Larger greenfield development sites are more likely to deliver meaningful infrastructure
- Allows for win of a s78 planning appeal for the greenfield site at Cranleigh Road

Reasons for rejection:

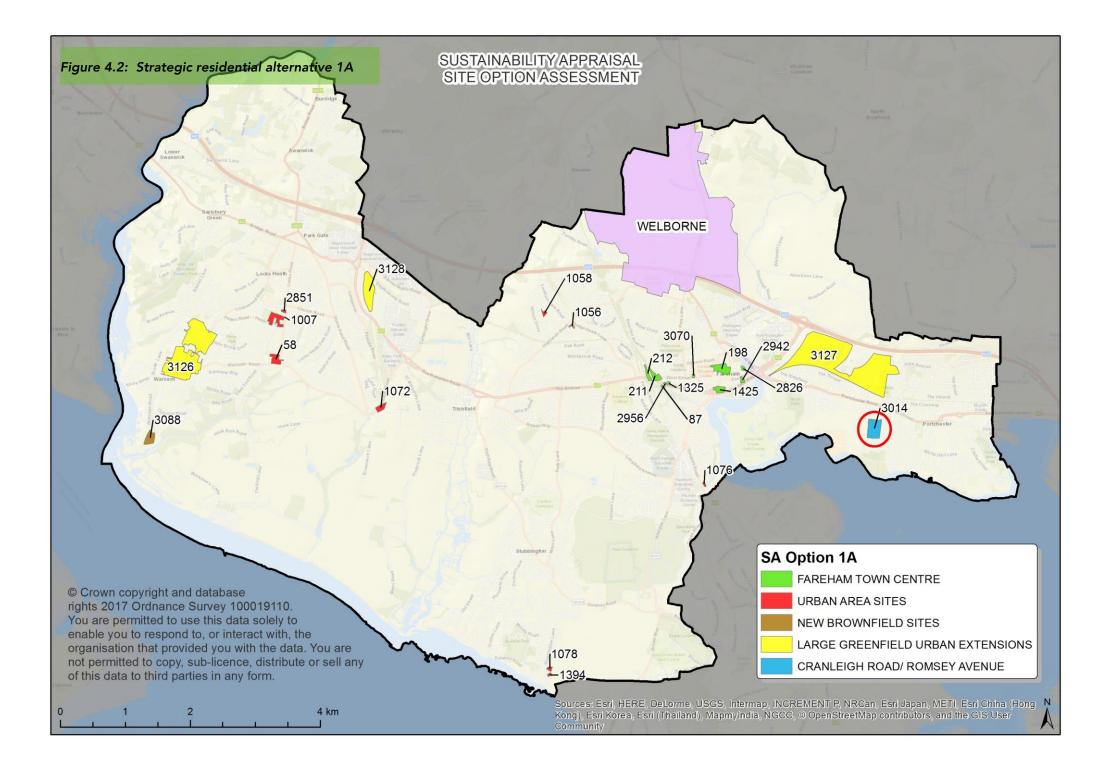
- Planning appeal for the site at Cranleigh Road was eventually lost
- Portchester Downend cluster cannot be wholly delivered as an appropriate highway solution has not been confirmed

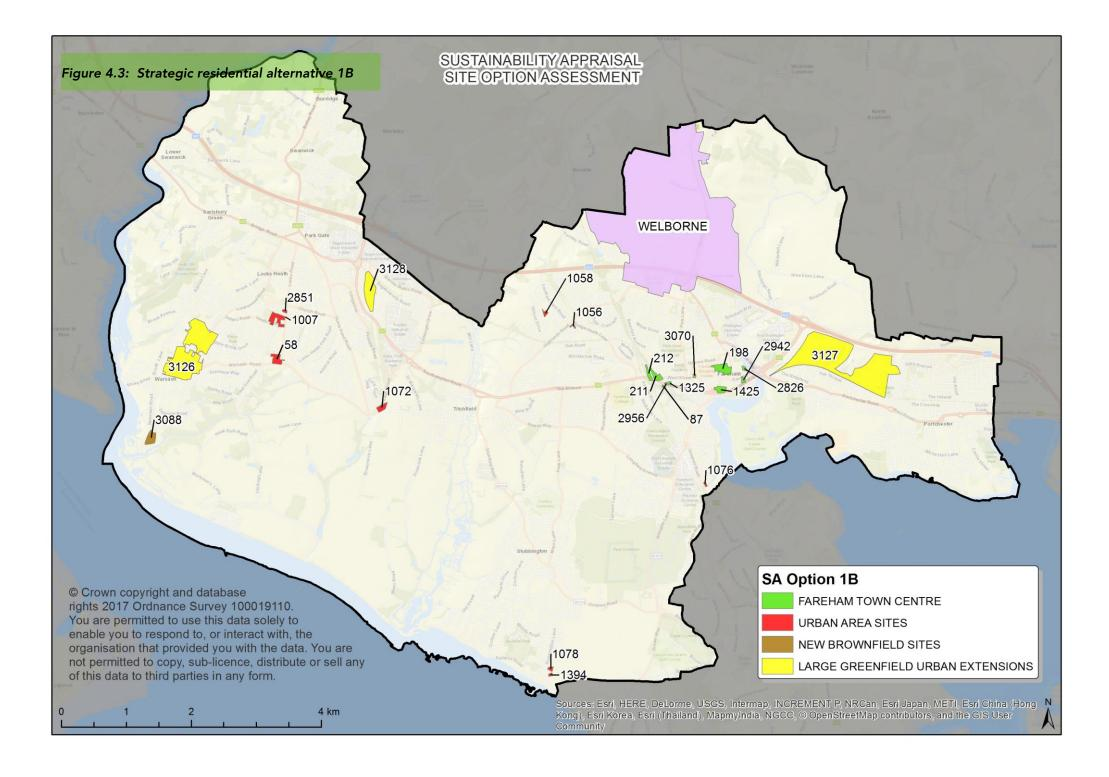
Table 4.4: Strategic alternatives for employment development

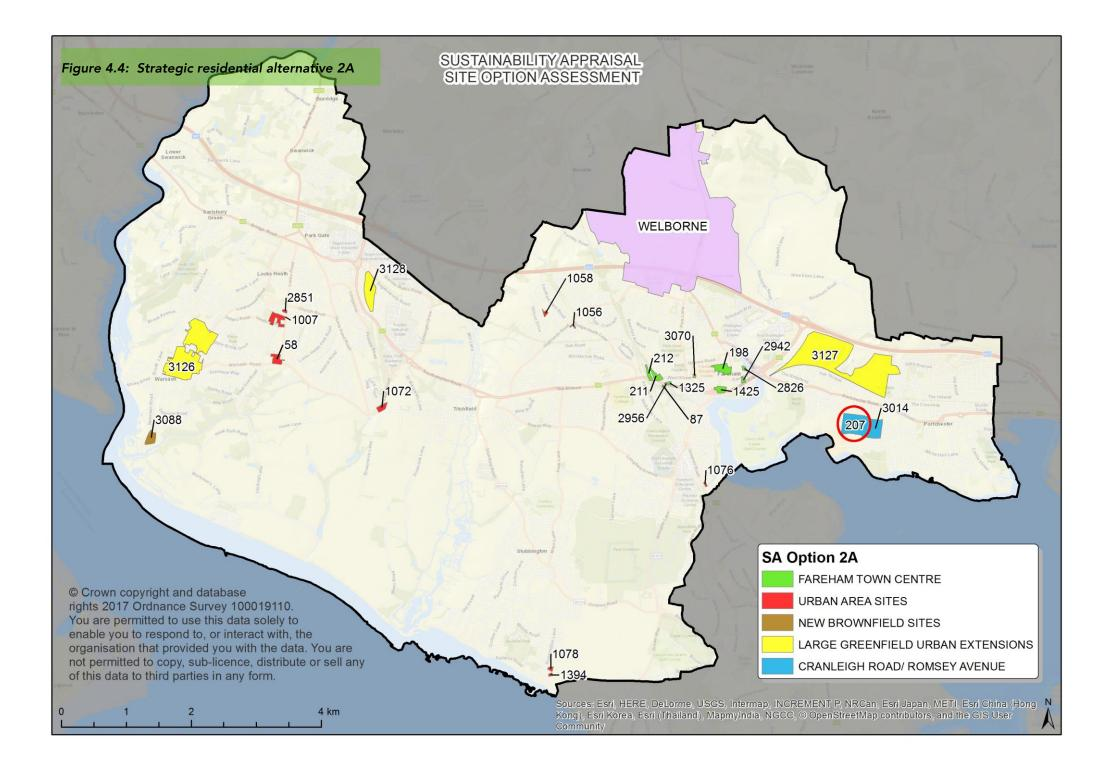
Option 1	Option 2	
Summary:	Summary:	
Existing allocations: Daedalus; Solent 2, Whiteley; Midpoint 27, Cartwright	Existing allocations: Daedalus; Solent 2, Whiteley; Midpoint 27, Cartwright	
Drive; Welborne.	Drive; Welborne.	
New allocations: Daedalus Extensions; Down Barn Farm.	New allocations: Down Barn Farm.	
Reasons for selection:	Reasons for selection:	
 Reduction of existing Local Plan allocations because of problematic site access and deliverability at Little Park Farm 	 Reduction of existing Local Plan allocations because of problematic site access and deliverability at Little Park Farm 	
 Intensification and extension at Daedalus to maximise Enterprise Zone 	 Residual need met through significant new allocation at M27J11 	
 Residual need met through modest new allocation at M27J11 	Reasons for rejection:	
Reasons for rejection:	Not considered to be a reasonable alternative because:	
Not considered to be a reasonable alternative because:	 Highly significant landscape impact at Down Barn Farm 	
 Significant landscape impact at Down Barn Farm 		
 Under intensification of Daedalus, an existing and strategic employment location 		
Option 3	Option 4	
Summary:	Summary:	
Existing allocations: Daedalus; Midpoint 27, Cartwright Drive; Welborne.	Existing allocations: Daedalus; Solent 2, Whiteley; Little Park Farm; Midpoint	
New allocations: Daedalus Extensions; Down Barn Farm.	27, Cartwright Drive; Welborne.	
Reasons for selection:	New allocations: Daedalus Extensions.	
 Reduction of existing Local Plan allocations because of problematic site 	Reasons for selection:	
access and deliverability at Little Park Farm	 Retain all existing Local Plan allocations 	
 Intensification and extension at Daedalus to maximise Enterprise Zone 	 Intensification and extension at Daedalus to maximise Enterprise Zone 	
 Residual need met through significant new allocation at M27J11 	Reasons for rejection:	
Reasons for rejection:	Not considered to be a reasonable alternative because:	
Not considered to be a reasonable alternative because:	 Significant delivery constraints at Little Park Farm 	

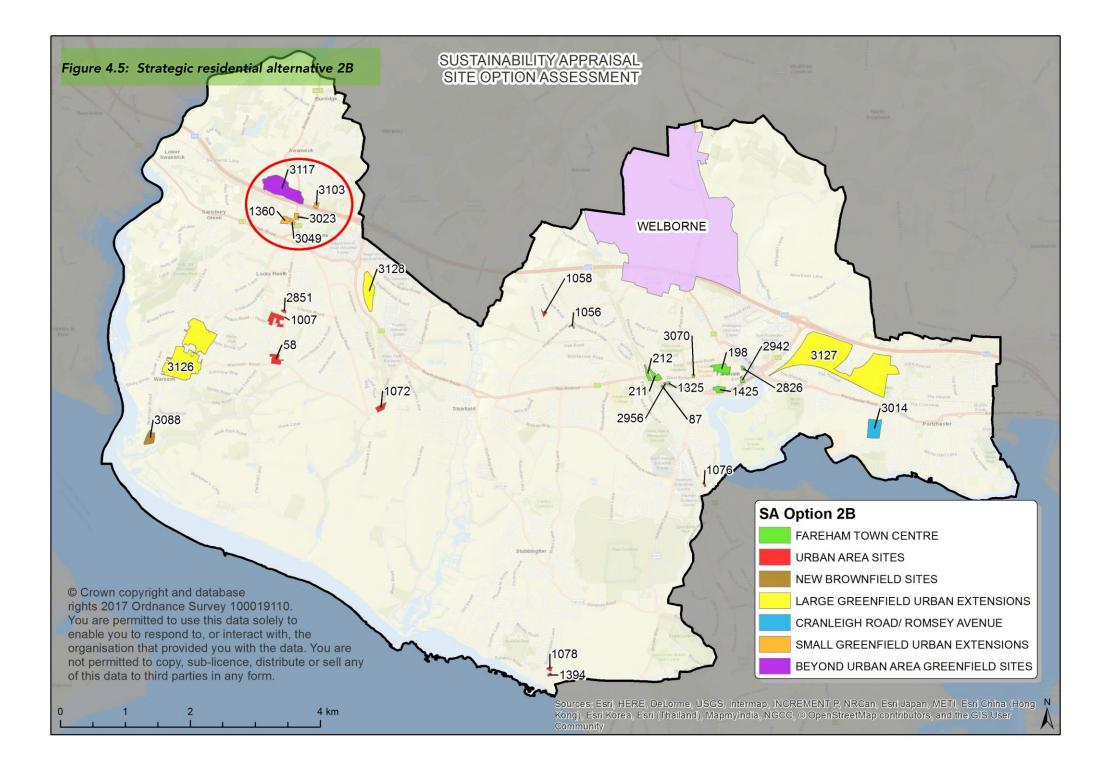


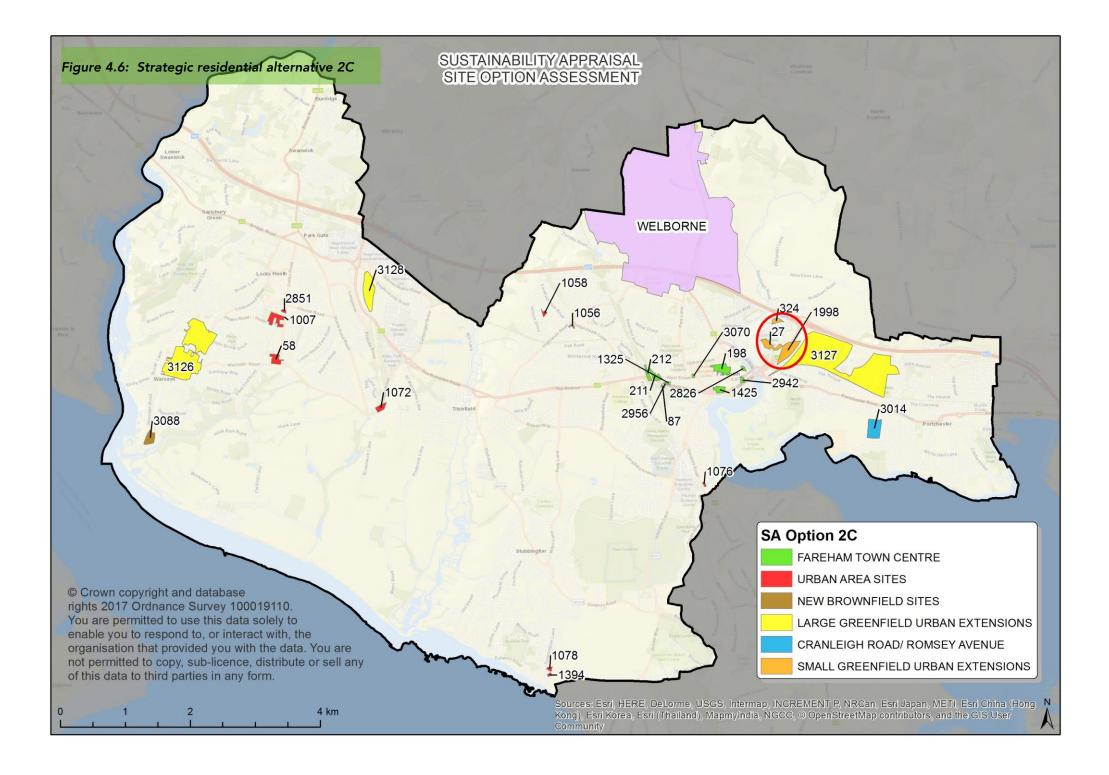
 Highly significant landscape impact at Down Barn Farm Solent 2 represents an ideal employment location; no justification not to include Under intensification of Daedalus, an existing and strategic employment location 	 Under intensification of Daedalus, an existing and strategic employment location
Option 5	Option 6
Summary: Existing allocations: Daedalus; Solent 2, Whiteley; Little Park Farm; Midpoint	<u>Summary:</u> Existing allocations: Daedalus; Solent 2, Whiteley; Midpoint 27, Cartwright Drive; Welborne.
27, Cartwright Drive; Welborne.Drive; Welborne.New allocations: Standard Way, Wallington; Segensworth South extension; Land rear of Waste Transfer Station, Wallington.Drive; Welborne.Reasons for selection:New allocations: Daedalus Extensions; Standard Way, Wallington.	
 Reasons for selection: Retain all existing Local Plan allocations Residual need met through new small scale allocations adjacent to 	 Reduction of existing Local Plan allocations because of problematic site access and deliverability at Little Park Farm Intensification and extension at Daedalus to maximise Enterprise Zone
existing employment areas Reasons for rejection:	 Residual need met through a new small scale deliverable allocation Reasons for rejection:
 Not considered to be a reasonable alternative because: Significant delivery constraints at Little Park Farm Under intensification of Daedalus, an existing and strategic employment location 	Not rejected (preferred option)

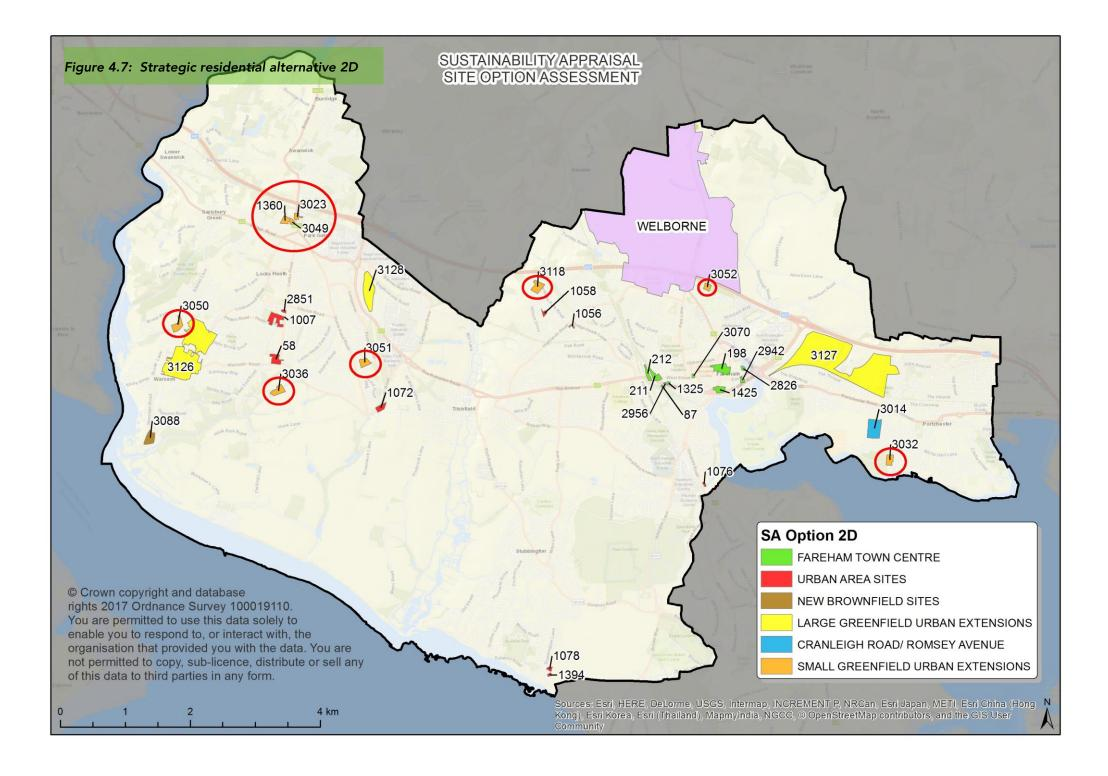


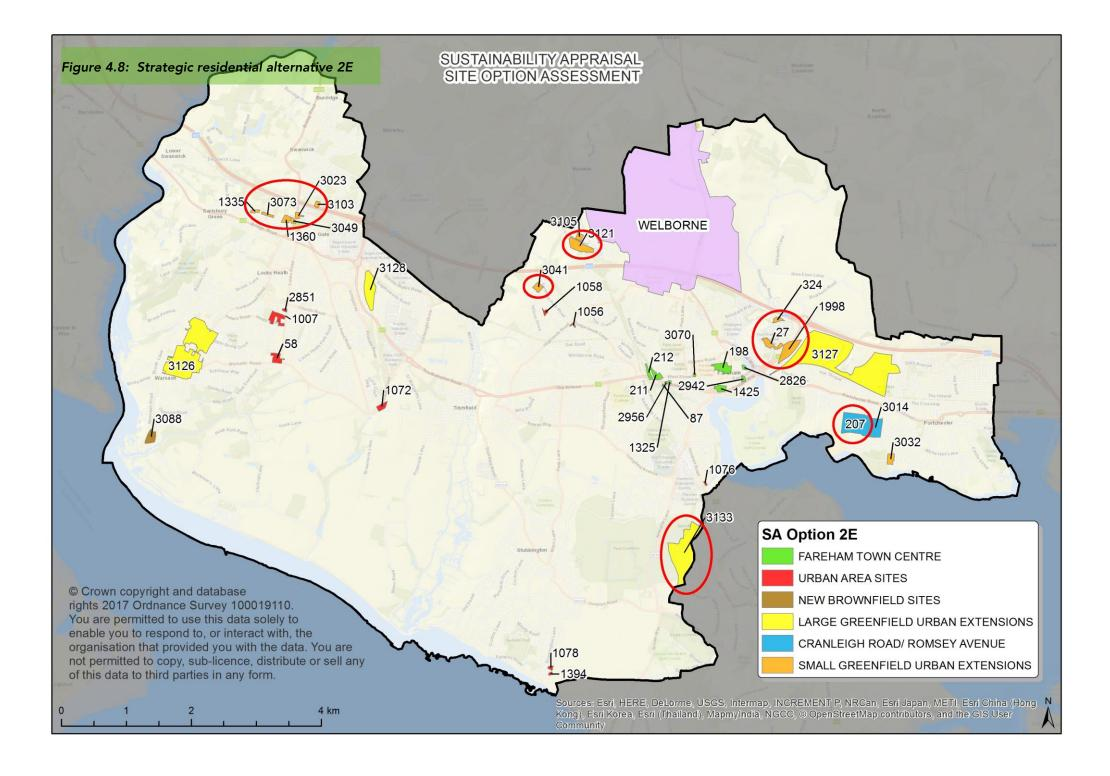


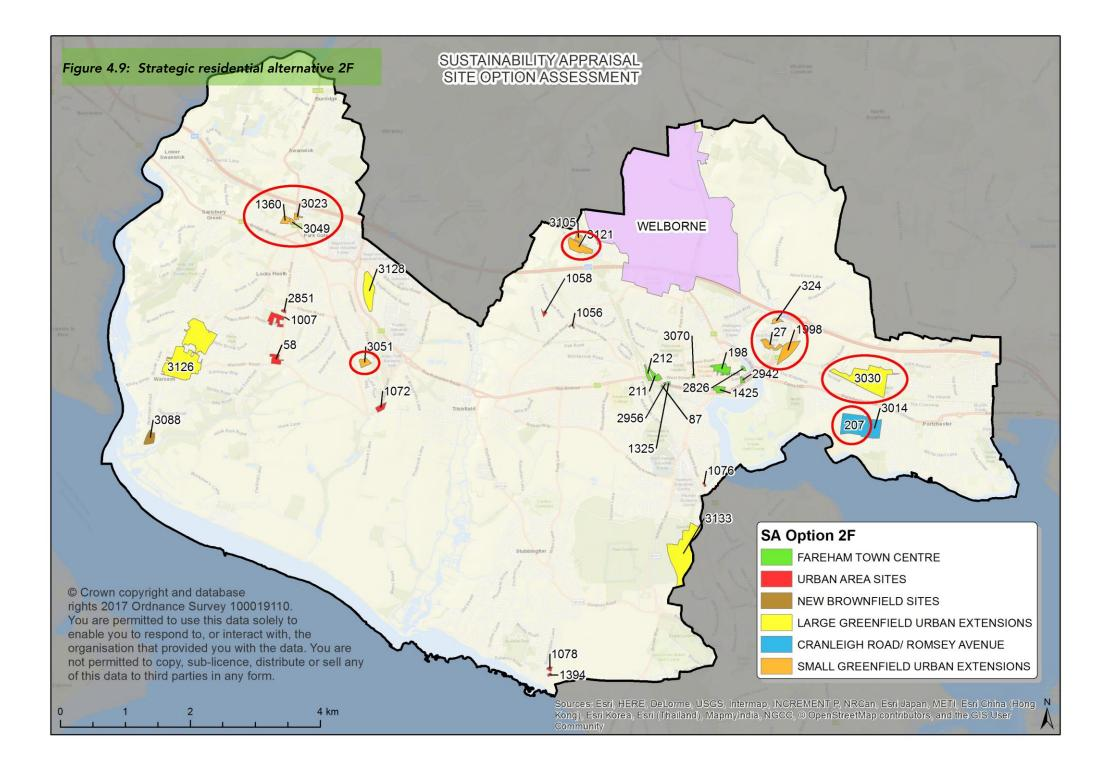


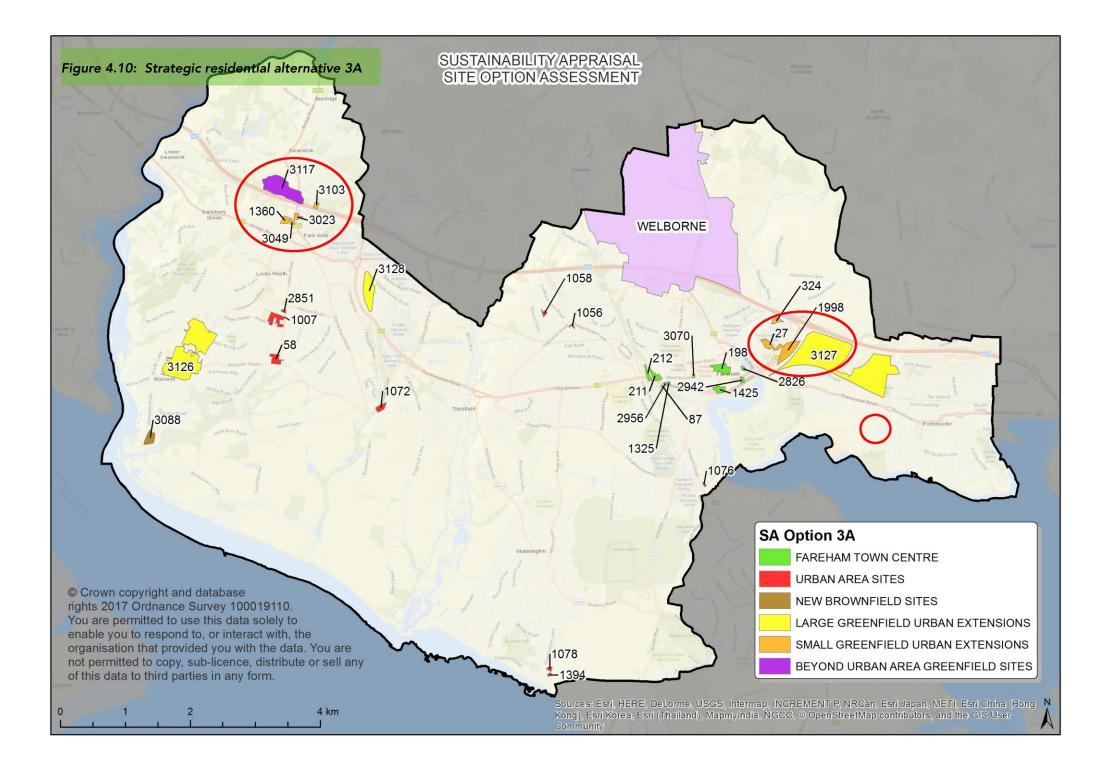


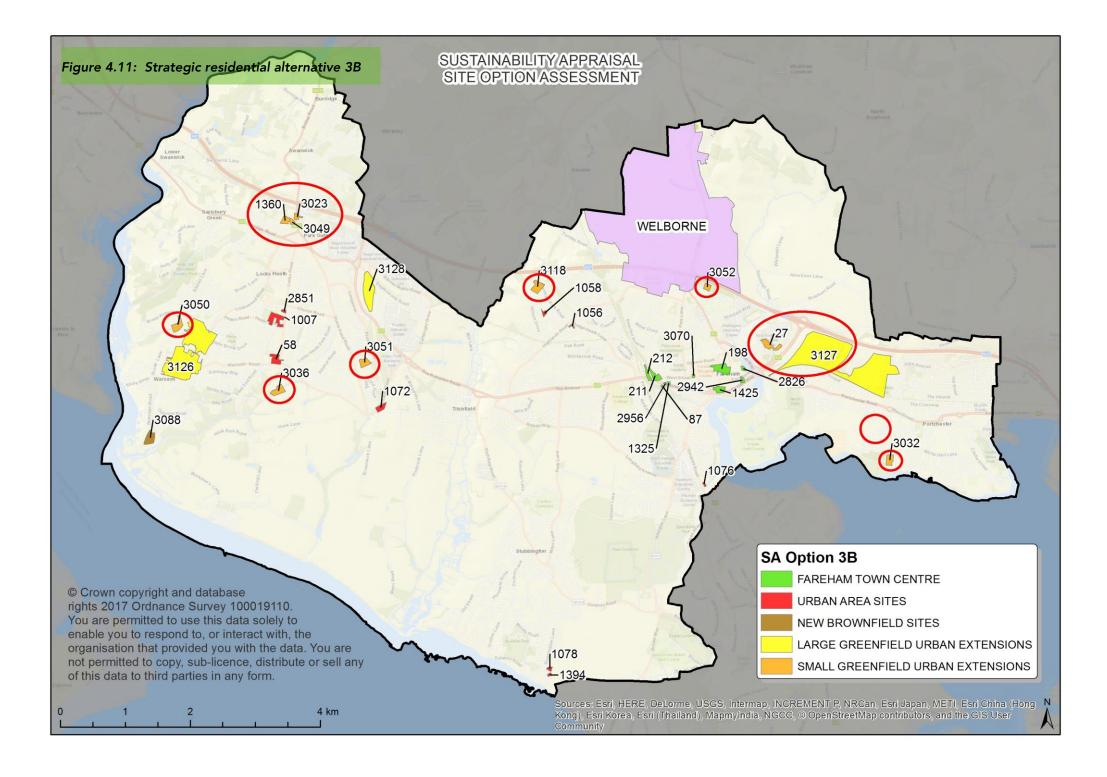


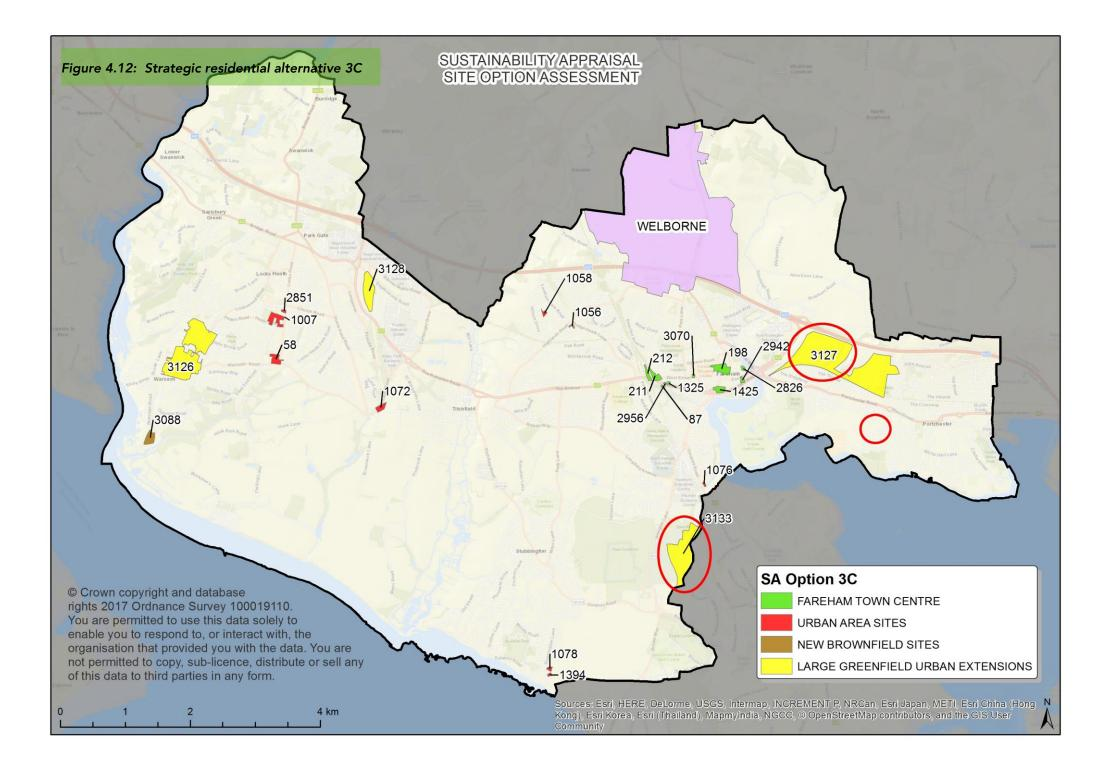












This page is intentionally blank.

5 Assessment of Reasonable Alternatives

5.1 Individual Developable Sites

- 5.1.1 Drawing on the findings of the spatial site assessments, a high level assessment (HLA) was undertaken for each potential allocation against the full range of 11 SA Objectives. The HLA gives a broad overview of the sustainability performance of each site, categorising each effect as strongly positive, positive, neutral, mixed/uncertain, negative or strongly negative. The HLA results for the individual developable sites are presented in matrix format at Appendix F, and a summary follows.
- 5.1.2 At the HLA stage, the majority of potential allocations were found to have positive effects on the socioeconomic SA Objectives, including Objective 1 (housing), Objective 9 (economy and jobs) and Objective 11 (health). This is because of their potential contribution towards meeting housing need, including affordable homes, in accessible locations, while also providing employment opportunities (at least during construction). Many, particularly sites in Fareham Town Centre, were also predicted to positively affect Objective 10 (vitality of centres) by contributing to regeneration and supporting existing town centre uses. However, 21 sites were predicted to have mixed or negative effects on Objective 11 (health) due to a loss of open space on site if it were developed, or because of its limited accessibility to open space or health facilities, or the presence of potential sources of pollution. Some negative effects were predicted for Objective 4 (sustainable travel) due to poor levels of accessibility to public transport and/or services and facilities at some of the sites.
- 5.1.3 The majority of sites were judged at a strategic level to be neutral in relation to Objective 2 (heritage). This was usually because the site was not in close proximity to any known features of historical or archaeological value. However, 29 were predicted to lead to mixed or negative effects on nearby heritage features, with the nature of impacts depending on how the site would be delivered. Similarly, the majority (92) of sites were considered to have positive or neutral effects on Objective 3 (landscape) because development would be located within the existing urban settlement boundary or an area identified as having high landscape capacity in relation to new development. The remaining 55 were predicted to result in mixed or negative landscape impacts because they would involve development in an area of lower landscape capacity and higher sensitivity.
- 5.1.4 The majority of sites were found to have positive effects at the HLA stage on Objective 5 (climate change), Objective 6 (pollution) and Objective 8 (natural resources). The reasons for this were that developable sites for the most part avoided land with a high risk of flooding, coastal erosion or best and most versatile (BMV) agricultural value, although there were some notable exceptions. Conversely, sites within the source protection zone (SPZ) at Wallington, close to potential sources of pollution such as the M27 or a historic landfill site, or which could result in sterilisation of underlying minerals deposits, were assessed less favourably. The potential for impacts on Objective 7 (biodiversity) was largely mixed or neutral at the strategic

level. Many of the sites are in relatively close proximity to a Site of Special Scientific Interest (SSSI) or European nature conservation designations at Portsmouth Harbour and the Solent coastline, however, most of those within the urban area were assessed as neutral. A handful (14) of sites were predicted to lead to negative ecological impacts and this was for the most part due to the presence of a priority habitat or locally designated nature conservation feature within the site boundaries.

5.1.5 The assessment results were presented in a Site Options Assessment report in September 2017⁸. Appendix G presents a summary of the reasons each site option was rejected or selected for inclusion in the Draft Plan.

5.2 Strategic Alternatives for Residential and Employment Land

- 5.2.1 In addition to the appraisal of individual developable sites, each of the strategic alternatives for residential and employment land was also subject to a high level assessment. Existing allocations from the current adopted Local Plan were excluded from this process and not reappraised. The full assessment results are given at Appendices H and I respectively, together with overview maps of the selected development sites in each case, while summaries are presented at Table 5.1 and Table 5.2.
- 5.2.2 All strategic residential alternatives include Fareham Town Centre and other brownfield sites and greenfield clusters at Warsash Greenaway Lane and Segensworth, together with some level of development at Portchester. Of the nine options which were considered to be reasonable, Option 2A was assessed as being the most sustainable at the high level stage. Option 2A was predicted to lead to a broad range of positive effects with regards to housing provision, accessibility, flood risk and sources of pollution, and was largely neutral in relation to heritage features. However, some negative or mixed impacts were predicted with regards to loss of natural resources (principally BMV agricultural land and/or minerals deposits) and biodiversity. The Segensworth cluster was additionally noted as being constrained in relation to landscape sensitivity, while the limited availability of public open space around Brook Lane (Warsash) was also raised.
- 5.2.3 All other options had a similar range of positive and negative effects to Option 2A, but with some differences. Option 2B had added concerns regarding landscape sensitivity at sites close to Swanwick railway station. Option 2C raised concerns in relation to the loss of natural resources and impacts to the SPZ at Wallington, together potential impacts on priority habitat for the site at Standard Way. Option 2D proposed a range of urban fringe sites in preference to land at Swanwick railway station or Wallington, but almost all of these were constrained in landscape terms, while many would also result in a loss of natural resources.
- 5.2.4 Options 2E and 2F introduced a new greenfield cluster at Newgate Lane where there are significant concerns regarding settlement separation and the capacity of the landscape to accept additional development, although the planned new relief road (not a proposal of the Local Plan) in this area was already expected result in negative effects. Options 2E and 2F also proposed two slightly different sets of urban fringe sites. For Option 2E these were predicted



to significant landscape impacts around Park Gate and Funtley Road, loss of natural resources and impacts to the SPZ at Wallington, together potential impacts on priority habitat for the site at Standard Way. For these reasons, Option 2E was assesses as being the least sustainable option available. Option 2F proposed fewer urban fringe sites and a reduced scale of development at Portchester, resulting in a lesser sustainability impact principally in relation to landscape constraints.

- 5.2.5 Options 3A, 3B and 3C were again all based on 2A but with a variety of additions and without the site at Cranleigh Road, Portchester. Option 3A proposed sites with landscape sensitivity close to Swanwick station, and led to concerns in relation to the loss of natural resources and impacts to the SPZ at Wallington. Option 3B proposed a range of urban fringe sites in preference to land at Swanwick railway station or Wallington, but almost all of these were constrained in landscape terms, while many would also result in a loss of natural resources. Finally Option 3C introduced a new greenfield cluster at Newgate Lane where there are significant concerns regarding settlement separation and the capacity of the landscape to accept additional development (notwithstanding the planned new relief road).
- 5.2.6 Of the three strategic employment alternatives which were considered to be reasonable, Option 4 was assessed as being the most sustainable at the high level stage. This was a result of both the overall amount of employment land being provided for in comparison to identified needs, together with the potential for site-specific effects at employment sites at Wallington including: limited accessibility by sustainable transport modes; proximity to the M27; impacts on the SPZ; or losses of priority habitat, BMV agricultural land and/or minerals deposits.

Table 5.1: High level	assessment of strategic alternatives for r	esidential development

SA Objective	Commentary	
-	Option 1A	
1 Housing	Significant positive effect predicted over the short and long term. Most site yields likely to exceed the threshold for affordable housing contributions and overall housing requirement likely to be exceeded. However, significant uncertainty as the whether Welborne delivery rate within plan period is achievable.	
2 Heritage	Largely neutral effects at the site level, but with a number of uncertainties in relation to sites in close proximity to a conservation area, listed building or other feature of historical importance - particularly in Fareham Town Centre. Overall effect will be dependent on the scale, massing and design of development.	
3 Landscape	Largely neutral or positive effects at the site level, particularly for sites assessed as having high development capacity in the landscape study (e.g. those in the Warsash - Greenaway Lane cluster) - allocation of these sites for development will help to reduce development pressure in other, more sensitive parts of the borough. Sites in the Segensworth and Portchester Downend clusters were still considered to have moderate development capacity, and so the nature of effects in these locations will be dependent on the scale, massing and design of development. The Warsash Maritime Academy site will require a scheme of exceptional design quality to overcome landscape constraints. Overall, significant positive effects are predicted over the long term.	
4 Accessibility	Majority of sites are sustainably located which will improve accessibility and encourage travel by sustainable modes. Significant positive effect predicted.	
5 Climate Change	Majority of sites will help to encourage travel by sustainable modes and/or are located in areas of low flood risk. The Warsash Maritime Academy scheme will need to avoid development within the flood zone and demonstrate that there is no increased risk to life/property in the CCMA. Overall, significant positive effects are predicted over the short and long term.	
6 Pollution	Predominantly positive effects predicted for receptors sensitive to sources of pollution. However, development at the Portchester Downend cluster will require specific layout and design measures to mitigate the effects of onsite historic landfills and SPZ1, and adjacent M27.	
7 Biodiversity	Majority of sites could lead to significant ecological impacts due to proximity to designated sites such as SAC, SPA, Ramsar, SSSI or SINC, other than those in the Segensworth cluster. However, for the most part this option successfully avoids sites with features of known ecological value on site. The Warsash Maritime Academy scheme should aim to avoid losses of priority habitat or impacts to the adjacent SINC/LNR/SSSI/SAC/SPA/Ramsar.	
8 Natural Resources	A range of spatially specific, mixed effects are predicted for this objective. Sites within the existing urban areas are largely expected to result in positive effects for the protection of natural resources by reducing development pressure on countryside sites with greater potential value for agriculture or minerals extraction, but greenfield allocations are likely to lead to some loss of these resources. Sites around the SPZ north-east of Fareham will require specific measures to prevent groundwater pollution.	
9 Economy & Jobs	Largely neutral effects at the site level because all sites listed in this option are primarily for new residential development, although short term positive effects via local employment and purchasing during the construction stage are possible.	

SA Objective	Commentary	
10 Vitality of Centres	Largely neutral effects at the site level, but Fareham Town Centre sites are likely to increase footfall, potentially improving vitality and viability of the centre.	
11 Health	Although none of the site proposals include specific provision of health facilities, most sites are reasonably well located in relation to publicly accessib greenspace while regeneration of brownfield sites may help to improve the perception of public safety. Significant positive effect predicted. The pla should consider measures to increase accessibility to open space in the Warsash - Greenaway Lane cluster, particularly around Brook Lane.	
-	Option 1B	
1 Housing	Significant positive effect predicted over the short and long term. Most site yields likely to exceed the threshold for affordable housing contributions and overall housing requirement likely to be exceeded. However, significant uncertainty as the whether Welborne delivery rate within plan period is achievable.	
2 Heritage	Largely neutral effects at the site level, but with a number of uncertainties in relation to sites in close proximity to a conservation area, listed building or other feature of historical importance - particularly in Fareham Town Centre. Overall effect will be dependent on the scale, massing and design of development.	
3 Landscape	Largely neutral or positive effects at the site level, particularly for sites assessed as having high development capacity in the landscape study (e.g. those in the Warsash - Greenaway Lane cluster) - allocation of these sites for development will help to reduce development pressure in other, more sensitve parts of the borough. Sites in the Segensworth and Portchester Downend clusters were still considered to have modeate development capacity, and so the nature of effects in these locations will be dependent on the scale, massing and design of development. The Warsash Maritime Academy site will require a scheme of exceptional design quality to overcome landscape constraints. Overall, significant positive effects are predicted over the long term.	
4 Accessibility	Majority of sites are sustainably located which will improve accessibility and encourage travel by sustainable modes. Significant positive effect predicted.	
5 Climate Change	Majority of sites will help to encourage travel by sustainable modes and/or are located in areas of low flood risk. The Warsash Maritime Academy scheme will need to avoid development within the flood zone and demonstrate that there is no increased risk to life/property in the CCMA. Overall, significant positive effects are predicted over the short and long term.	
6 Pollution	Predominantly positive effects predicted for receptors sensitive to sources of pollution. However, development at the Portchester Downend cluster will require specific layout and design measures to mitigate the effects of onsite historic landfills and SPZ1, and adjacent M27.	
7 Biodiversity	Majority of sites could lead to significant ecological impacts due to proximity to designated sites such as SAC, SPA, Ramsar, SSSI or SINC, other than those in the Segensworth cluster. However, for the most part this option successfully avoids sites with features of known ecological value on site. The Warsash Maritime Academy scheme should aim to avoid losses of priority habitat or impacts to the adjacent SINC/LNR/SSSI/SAC/SPA/Ramsar.	
8 Natural Resources	A range of spatially specific, mixed effects are predicted for this objective. Sites within the existing urban areas are largely expected to result in positive effects for the protection of natural resources by reducing development pressure on countryside sites with greater potential value for agriculture or minerals extraction, but greenfield allocations are likely to lead to some loss of these resources. Sites around the SPZ north-east of Fareham will require	



SA Objective	Commentary
	specific measures to prevent groundwater pollution.
9 Economy & Jobs	Largely neutral effects at the site level because all sites listed in this option are primarily for new residential development, although short term positive effects via local employment and purchasing during the construction stage are possible.
10 Vitality of Centres	Largely neutral effects at the site level, but Fareham Town Centre sites are likely to increase footfall, potentially improving vitality and viability of the centre.
11 Health	Although none of the site proposals include specific provision of health facilities, most sites are reasonably well located in relation to publilc accessible greenspace while regeneration of brownfield sites may help to improve the perception of public safety. Significant positive effect predicted. The plan should consider measures to increase accessibility to open space in the Warsash - Greenaway Lane cluster, particularly around Brook Lane.
-	Option 2A
1 Housing	Significant positive effect predicted over the short and long term. Most site yields likely to exceed the threshold for affordable housing contributions and overall housing requirement likely to be met.
2 Heritage	Largely neutral effects at the site level, but with a number of uncertainties in relation to sites in close proximity to a conservation area, listed building or other feature of historical importance - particularly in Fareham Town Centre. Overall effect will be dependent on the scale, massing and design of development.
3 Landscape	Largely neutral or positive effects at the site level, particularly for sites assessed as having high development capacity in the landscape study (e.g. those in the Warsash - Greenaway Lane cluster) - allocation of these sites for development will help to reduce development pressure in other, more sensitive parts of the borough. Sites in the Segensworth and Portchester Downend clusters were still considered to have moderate development capacity, and so the nature of effects in these locations will be dependent on the scale, massing and design of development. The Warsash Maritime Academy site will require a scheme of exceptional design quality to overcome landscape constraints. Overall, significant positive effects are predicted over the long term.
4 Accessibility	Majority of sites are sustainably located which will improve accessibility and encourage travel by sustainable modes. Significant positive effect predicted.
5 Climate Change	Majority of sites will help to encourage travel by sustainable modes and/or are located in areas of low flood risk. The Warsash Maritime Academy scheme will need to avoid development within the flood zone and demonstrate that there is no increased risk to life/property in the CCMA. Overall, significant positive effects are predicted over the short and long term.
6 Pollution	Predominantly positive effects predicted for receptors sensitive to sources of pollution. However, development at the Portchester Downend cluster will require specific layout and design measures to mitigate the effects of onsite historic landfills and SPZ1, and adjacent M27.
7 Biodiversity	Majority of sites could lead to significant ecological impacts due to proximity to designated sites such as SAC, SPA, Ramsar, SSSI or SINC, other than those in the Segensworth cluster. However, for the most part this option successfully avoids sites with features of known ecological value on site. The Warsash Maritime Academy scheme should aim to avoid losses of priority habitat or impacts to the adjacent SINC/LNR/SSSI/SAC/SPA/Ramsar.



UEU192 SEA- Farenam LPR Draπ Plan_5_17 1023		

SA Objective	Commentary
8 Natural Resources	A range of spatially specific, mixed effects are predicted for this objective. Sites within the existing urban areas are largely expected to result in positive effects for the protection of natural resources by reducing development pressure on countryside sites with greater potential value for agriculture or minerals extraction, but greenfield allocations are likely to lead to some loss of these resources. Sites around the SPZ north-east of Fareham will require specific measures to prevent groundwater pollution.
9 Economy & Jobs	Largely neutral effects at the site level because all sites listed in this option are primarily for new residential development, although short term positive effects via local employment and purchasing during the construction stage are possible.
10 Vitality of Centres	Largely neutral effects at the site level, but Fareham Town Centre sites are likely to increase footfall, potentially improving vitality and viability of the centre.
11 Health	Although none of the site proposals include specific provision of health facilities, most sites are reasonably well located in relation to publicly accessible greenspace while regeneration of brownfield sites may help to improve the perception of public safety. Significant positive effect predicted. The plan should consider measures to increase accessibility to open space in the Warsash - Greenaway Lane cluster, particularly around Brook Lane.
-	Option 2B
1 Housing	Significant positive effect predicted over the medium term. Most site yields likely to exceed the threshold for affordable housing contributions, but overall housing requirement unlikely to be met.
2 Heritage	Largely neutral effects at the site level, but with a number of uncertainties in relation to sites in close proximity to a conservation area, listed building or other feature of historical importance - particularly in Fareham Town Centre. Overall effect will be dependent on the scale, massing and design of development.
3 Landscape	Largely neutral or positive effects at the site level, particularly for sites assessed as having high development capacity in the landscape study (e.g. those in the Warsash - Greenaway Lane cluster) - allocation of these sites for development will help to reduce development pressure in other, more sensitive parts of the borough. Sites in the Segensworth, Portchester Downend and Swanwick Station clusters were still considered to have moderate development capacity, and so the nature of effects in these locations will be dependent on the scale, massing and design of development. The Warsash Maritime Academy site will require a scheme of exceptional design quality to overcome landscape constraints. Overall, significant positive effects are predicted over the long term.
4 Accessibility	Majority of sites are sustainably located which will improve accessibility and encourage travel by sustainable modes. Significant positive effect predicted.
5 Climate Change	Majority of sites will help to encourage travel by sustainable modes and/or are located in areas of low flood risk. The Warsash Maritime Academy scheme will need to avoid development within the flood zone and demonstrate that there is no increased risk to life/property in the CCMA. Overall, significant positive effects are predicted over the short and long term.
6 Pollution	Predominantly positive effects predicted for receptors sensitive to sources of pollution. However, development at Rookery Farm/Avenue (Swanwick) and



SA Objective	Commentary	
	the Portchester Downend cluster will require specific layout and design measures to address the adjacent M27, with the latter also needing to mitigate the effects of onsite historic landfills and SPZ1.	
7 Biodiversity	Majority of sites could lead to significant ecological impacts due to proximity to designated sites such as SAC, SPA, Ramsar, SSSI or SINC, other than those in the Segensworth cluster and some of those close to Swanwick Station. However, for the most part this option successfully avoids sites with features of known ecological value on site. The Warsash Maritime Academy scheme should aim to avoid losses of priority habitat or impacts to the adjacent SINC/LNR/SSSI/SAC/SPA/Ramsar.	
8 Natural Resources	A range of spatially specific, mixed effects are predicted for this objective. Sites within the existing urban areas are largely expected to result in positive effects for the protection of natural resources by reducing development pressure on countryside sites with greater potential value for agriculture or minerals extraction, but greenfield allocations are likely to lead to some loss of these resources. Sites around the SPZ north-east of Fareham will require specific measures to prevent groundwater pollution.	
9 Economy & Jobs	Largely neutral effects at the site level because all sites listed in this option are primarily for new residential development, although short term positive effects via local employment and purchasing during the construction stage are possible.	
10 Vitality of Centres	Largely neutral effects at the site level, but Fareham Town Centre sites are likely to increase footfall, potentially improving vitality and viability of the centre.	
11 Health	Although none of the site proposals include specific provision of health facilities, most sites are reasonably well located in relation to publicly accessible greenspace while regeneration of brownfield sites may help to improve the perception of public safety. Significant positive effect predicted. The plan should consider measures to increase accessibility to open space in the Warsash - Greenaway Lane cluster, particularly around Brook Lane.	
-	Option 2C	
1 Housing	Significant positive effect predicted over the medium term. Most site yields likely to exceed the threshold for affordable housing contributions, but overall housing requirement unlikely to be met.	
2 Heritage	Largely neutral effects at the site level, but with a number of uncertainties in relation to sites in close proximity to a conservation area, listed building or other feature of historical importance - particularly in Fareham Town Centre and at Wallington. Overall effect will be dependent on the scale, massing and design of development.	
3 Landscape	Largely neutral or positive effects at the site level, particularly for sites assessed as having high development capacity in the landscape study (e.g. those in the Warsash - Greenaway Lane cluster) - allocation of these sites for development will help to reduce development pressure in other, more sensitive parts of the borough. Sites in the Segensworth and Portchester Downend clusters were still considered to have moderate development capacity, and so the nature of effects in these locations will be dependent on the scale, massing and design of development. The Warsash Maritime Academy site will require a scheme of exceptional design quality to overcome landscape constraints. Overall, significant positive effects are predicted over the long term.	

SA Objective	Commentary
4 Accessibility	Majority of sites are sustainably located which will improve accessibility and encourage travel by sustainable modes. Significant positive effect predicted.
5 Climate Change	Majority of sites will help to encourage travel by sustainable modes and/or are located in areas of low flood risk. The Warsash Maritime Academy scheme will need to avoid development within the flood zone and demonstrate that there is no increased risk to life/property in the CCMA. Overall, significant positive effects are predicted over the short and long term.
6 Pollution	Predominantly positive effects predicted for receptors sensitive to sources of pollution. However, development at the Portchester Downend cluster will require specific layout and design measures to mitigate the effects of onsite historic landfills and SPZ1, and adjacent M27. Sites in the Wallington cluster will will all need to take account of potential impacts to the SPZ, while site 324 will also need to address the effects of the nearby M27.
7 Biodiversity	Majority of sites could lead to significant ecological impacts due to proximity to designated sites such as SAC, SPA, Ramsar, SSSI or SINC, other than those in the Segensworth cluster. However, for the most part this option successfully avoids sites with features of known ecological value on site. The Warsash Maritime Academy scheme should aim to avoid losses of priority habitat or impacts to the adjacent SINC/LNR/SSSI/SAC/SPA/Ramsar. Site 324 is believed to be entirely comprised of coastal floodplain grazing marsh priority habitat, so delivering this site without long term ecological impacts will be problematic.
8 Natural Resources	A range of spatially specific, mixed effects are predicted for this objective. Sites within the existing urban areas are largely expected to result in positive effects for the protection of natural resources by reducing development pressure on countryside sites with greater potential value for agriculture or minerals extraction, but greenfield allocations are likely to lead to some loss of these resources. Sites around the SPZ north-east of Fareham will require specific measures to prevent groundwater pollution. Development of sites in the Wallington cluster are most likely to result in long term negative effects due to the quality of agricultural land in this area, underlying minerals deposits and the SPZ - project proposals will need to demonstrate how land of greatest agricultural value can be preserved and consider whether minerals can be extracted prior to construction.
9 Economy & Jobs	Largely neutral effects at the site level because all sites listed in this option are primarily for new residential development, although short term positive effects via local employment and purchasing during the construction stage are possible.
10 Vitality of Centres	Largely neutral effects at the site level, but Fareham Town Centre sites are likely to increase footfall, potentially improving vitality and viability of the centre.
11 Health	Although none of the site proposals include specific provision of health facilities, most sites are reasonably well located in relation to publicly accessible greenspace while regeneration of brownfield sites may help to improve the perception of public safety. Significant positive effect predicted. The plan should consider measures to increase accessibility to open space in the Warsash - Greenaway Lane cluster, particularly around Brook Lane, and at Wallington.
-	Option 2D
1 Housing	Significant positive effect predicted over the short and long term. Most site yields likely to exceed the threshold for affordable housing contributions and



SA Objective	Commentary
	overall housing requirement likely to be exceeded.
2 Heritage	Largely neutral effects at the site level, but with a number of uncertainties in relation to sites in close proximity to a conservation area, listed building or other feature of historical importance - particularly in Fareham Town Centre. Overall effect will be dependent on the scale, massing and design of development.
3 Landscape	Several neutral or positive effects predicted at the site level, particularly for sites assessed as having high development capacity in the landscape study (e.g. those in the Warsash - Greenaway Lane cluster) - allocation of these sites for development will help to reduce development pressure in other, more sensitive parts of the borough. Sites in the Segensworth and Portchester Downend clusters were still considered to have moderate development capacity, and so the nature of effects in these locations will be dependent on the scale, massing and design of development. However, four of the urban fringe sites (plus Warsash Maritime Academy) are constrained by low development potential and will require a scheme of exceptional design quality, while almost none are unconstrained. Overall, mixed effects are predicted over the long term.
4 Accessibility	Majority of sites are sustainably located which will improve accessibility and encourage travel by sustainable modes, although the urban fringe site at Wickham Road is less sustainably located. Significant positive effect predicted.
5 Climate Change	Majority of sites will help to encourage travel by sustainable modes and/or are located in areas of low flood risk. The Warsash Maritime Academy scheme will need to avoid development within the flood zone and demonstrate that there is no increased risk to life/property in the CCMA. Overall, significant positive effects are predicted over the short and long term.
6 Pollution	Predominantly positive effects predicted for receptors sensitive to sources of pollution. However, development at the Portchester Downend cluster and sites 3052, 3118 and 3036 will require specific layout and design measures to mitigate the effects of onsite historic landfills and SPZ1, and nearby M27.
7 Biodiversity	Majority of sites could lead to significant ecological impacts due to proximity to designated sites such as SAC, SPA, Ramsar, SSSI or SINC, other than those in the Segensworth cluster and some urban fringe sites. However, for the most part this option successfully avoids sites with features of known ecological value on site. The schemes for sites 3036 and 3088 should aim to avoid losses of priority habitat or impacts to the adjacent nature conservation sites.
8 Natural Resources	A range of spatially specific, mixed effects are predicted for this objective. Sites within the existing urban areas are largely expected to result in positive effects for the protection of natural resources by reducing development pressure on countryside sites with greater potential value for agriculture or minerals extraction, but greenfield allocations are likely to lead to some loss of these resources. Sites around the SPZ north-east of Fareham will require specific measures to prevent groundwater pollution.
9 Economy & Jobs	Largely neutral effects at the site level because all sites listed in this option are primarily for new residential development, although short term positive effects via local employment and purchasing during the construction stage are possible.
10 Vitality of Centres	Largely neutral effects at the site level, but Fareham Town Centre sites are likely to increase footfall, potentially improving vitality and viability of the centre.



SA Objective	Commentary
11 Health	Although none of the site proposals include specific provision of health facilities, most sites are reasonably well located in relation to publicly accessible greenspace while regeneration of brownfield sites may help to improve the perception of public safety. Significant positive effect predicted. The plan should consider measures to increase accessibility to open space in the Warsash - Greenaway Lane cluster, particularly around Brook Lane.
-	Option 2E
1 Housing	Significant positive effect predicted over the short and long term. Most site yields likely to exceed the threshold for affordable housing contributions and overall housing requirement likely to be exceeded.
2 Heritage	Largely neutral effects at the site level, but with a number of uncertainties in relation to sites in close proximity to a conservation area, listed building or other feature of historical importance - particularly in Fareham Town Centre and at Wallington. Overall effect will be dependent on the scale, massing and design of development.
3 Landscape	Several neutral or positive effects predicted at the site level, particularly for sites assessed as having high development capacity in the landscape study (e.g. those in the Warsash - Greenaway Lane cluster) - allocation of these sites for development will help to reduce development pressure in other, more sensitve parts of the borough. Sites in the Segensworth and Portchester Downend clusters were still considered to have modeate development capacity, and so the nature of effects in these locations will be dependent on the scale, massing and design of development. However, three of the urban fringe sites and all of the Newgate Lane South sites (plus Warsash Maritime Academy) are constrained by low development potential and will require a scheme of exceptional design quality. Overall, mixed effects are predicted over the long term.
4 Accessibility	Majority of sites are sustainably located which will improve accessibility and encourage travel by sustainable modes, although the urban fringe sites at Funtley Road and Newgate Lane South are less sustainably located. Significant positive effect predicted.
5 Climate Change	Majority of sites will help to encourage travel by sustainable modes and/or are located in areas of low flood risk. The Warsash Maritime Academy scheme will need to avoid development within the flood zone and demonstrate that there is no increased risk to life/property in the CCMA. Overall, significant positive effects are predicted over the short and long term.
6 Pollution	Predominantly positive effects predicted for receptors sensitive to sources of pollution. However, development at the Portchester Downend cluster and sites 3103, 1998, 1352 and 27 will require specific layout and design measures to mitigate the effects of onsite historic landfills and SPZ1, and nearby M27.
7 Biodiversity	Majority of sites could lead to significant ecological impacts due to proximity to designated sites such as SAC, SPA, Ramsar, SSSI or SINC, other than those in the Segensworth cluster and some urban fringe sites. However, for the most part this option successfully avoids sites with features of known ecological value on site. The schemes for sites 3121 and 3088 should aim to avoid losses of priority habitat or impacts to the adjacent nature conservation sites. Site 324 is believed to be entirely comprised of coastal floodplain grazing marsh priority habitat, so delivering this site without long term ecological impacts will be problematic.
8 Natural	A range of spatially specific, mixed effects are predicted for this objective. Sites within the existing urban areas are largely expected to result in positive



SA Objective	Commentary
Resources	effects for the protection of natural resources by reducing development pressure on countryside sites with greater potential value for agriculture or minerals extraction, but greenfield allocations are likely to lead to some loss of these resources. Sites around the SPZ north-east of Fareham will require specific measures to prevent groundwater pollution. Development of sites in the Wallington cluster are most likely to result in long term negative effects due to the quality of agricultural land in this area, underlying minerals deposits and the SPZ - project proposals will need to demonstrate how land of greatest agricultural value can be preserved and consider whether minerals can be extracted prior to construction.
9 Economy & Jobs	Largely neutral effects at the site level because all sites listed in this option are primarily for new residential development, although short term positive effects via local employment and purchasing during the construction stage are possible.
10 Vitality of Centres	Largely neutral effects at the site level, but Fareham Town Centre sites are likely to increase footfall, potentially improving vitality and viability of the centre.
11 Health	Although none of the site proposals include specific provision of health facilities, most sites are reasonably well located in relation to publilc accessible greenspace while regeneration of brownfield sites may help to improve the perception of public safety. Significant positive effect predicted. The plan should consider measures to increase accessibility to open space in the Warsash - Greenaway Lane cluster, particularly around Brook Lane, and at Wallington.
-	Option 2F
1 Housing	Significant positive effect predicted over the short and long term. Most site yields likely to exceed the threshold for affordable housing contributions and overall housing requirement likely to be met.
2 Heritage	Largely neutral effects at the site level, but with a number of uncertainties in relation to sites in close proximity to a conservation area, listed building or other feature of historical importance - particularly in Fareham Town Centre and at Wallington. Overall effect will be dependent on the scale, massing and design of development.
3 Landscape	Several neutral or positive effects predicted at the site level, particularly for sites in Fareham Town Centre and those assessed as having high development capacity in the landscape study (e.g. in the Warsash - Greenaway Lane cluster and around Wallington) - allocation of these sites for development will help to reduce development pressure in other, more sensitve parts of the borough. Sites in the Segensworth cluster and around Swanwick station were still considered to have moderate development capacity, and so the nature of effects in these locations will be dependent on the scale, massing and design of development. However, the urban fringe sites at Funtley Road, Park Gate, Titchfield Common and all of the Newgate Lane South sites (plus Warsash Maritime Academy and Moraunt Drive, Portchester) are constrained by lower development potential and will require a scheme of exceptional design quality. Overall, mixed effects are predicted over the long term.
4 Accessibility	Majority of sites are sustainably located which will improve accessibility and encourage travel by sustainable modes, although the urban fringe sites at Funtley Road and Newgate Lane South are less sustainably located. Significant positive effect predicted.



SA Objective	Commentary
5 Climate Change	Majority of sites will help to encourage travel by sustainable modes and/or are located in areas of low flood risk. The Warsash Maritime Academy scheme will need to avoid development within the flood zone and demonstrate that there is no increased risk to life/property in the CCMA. Overall, significant positive effects are predicted over the short and long term.
6 Pollution	Predominantly positive effects predicted for receptors sensitive to sources of pollution. However, development at sites 3130, 1998, 1352 and 27 will require specific layout and design measures to mitigate the effects of onsite historic landfills and SPZ1, and nearby M27.
7 Biodiversity	Majority of sites could lead to significant ecological impacts due to proximity to designated sites such as SAC, SPA, Ramsar, SSSI or SINC, other than those in the Segensworth cluster and around Swanwick station. However, for the most part this option successfully avoids sites with features of known ecological value on site. The schemes for sites 3121 and 3088 should aim to avoid losses of priority habitat or impacts to the adjacent nature conservation sites. Site 324 is believed to be entirely comprised of coastal floodplain grazing marsh priority habitat, so delivering this site without long term ecological impacts will be problematic.
8 Natural Resources	A range of spatially specific, mixed effects are predicted for this objective. Sites within the existing urban areas are largely expected to result in positive effects for the protection of natural resources by reducing development pressure on countryside sites with greater potential value for agriculture or minerals extraction, but greenfield allocations are likely to lead to some loss of these resources. Sites around the SPZ north-east of Fareham will require specific measures to prevent groundwater pollution. Development of sites around Wallington is most likely to result in long term negative effects due to the good quality of soils and potential for agricultural productivity in this area, underlying minerals deposits and the SPZ - project proposals will need to demonstrate how land of greatest agricultural value can be preserved and consider whether minerals can be extracted prior to construction.
9 Economy & Jobs	Largely neutral effects at the site level because all sites listed in this option are primarily for new residential development, although short term positive effects via local employment and purchasing during the construction stage are possible.
10 Vitality of Centres	Largely neutral effects at the site level, but Fareham Town Centre sites are likely to increase footfall, potentially improving vitality and viability of the centre.
11 Health	Although none of the site proposals include specific provision of health facilities, most sites are reasonably well located in relation to public accessible greenspace while regeneration of brownfield sites may help to improve the perception of public safety. Significant positive effect predicted. The plan should consider measures to increase accessibility to open space in the Warsash - Greenaway Lane cluster, particularly around Brook Lane, and at Wallington, while opportunities to offset the partial loss at Commodore Park (Moraunt Drive, Portchester) should also be explored.
-	Option 3A
1 Housing	Significant positive effect predicted over the short and long term. Most site yields likely to exceed the threshold for affordable housing contributions and overall housing requirement likely to be met.
2 Heritage	Largely neutral effects at the site level, but with a number of uncertainties in relation to sites in close proximity to a conservation area, listed building or



SA Objective	Commentary
	other feature of historical importance - particularly in Fareham Town Centre and at Wallington. Overall effect will be dependent on the scale, massing and design of development.
3 Landscape	Largely neutral or positive effects at the site level, particularly for sites assessed as having high development capacity in the landscape study (e.g. those in the Warsash - Greenaway Lane cluster) - allocation of these sites for development will help to reduce development pressure in other, more sensitive parts of the borough. Sites in the Segensworth, Portchester Downend and Swanwick Station clusters were still considered to have moderate development capacity, and so the nature of effects in these locations will be dependent on the scale, massing and design of development. The Warsash Maritime Academy site will require a scheme of exceptional design quality to overcome landscape constraints. Overall, significant positive effects are predicted over the long term.
4 Accessibility	Majority of sites are sustainably located which will improve accessibility and encourage travel by sustainable modes. Significant positive effect predicted.
5 Climate Change	Majority of sites will help to encourage travel by sustainable modes and/or are located in areas of low flood risk. The Warsash Maritime Academy scheme will need to avoid development within the flood zone and demonstrate that there is no increased risk to life/property in the CCMA. Overall, significant positive effects are predicted over the short and long term.
6 Pollution	Predominantly positive effects predicted for receptors sensitive to sources of pollution. However, development at Rookery Farm/Avenue (Swanwick) and the Portchester Downend cluster will require specific layout and design measures to address the adjacent M27, with the latter also needing to mitigate the effects of onsite historic landfills and SPZ1. Sites in the Wallington cluster will all need to take account of potential impacts to the SPZ, while site 324 will also need to address the effects of the nearby M27.
7 Biodiversity	Majority of sites could lead to significant ecological impacts due to proximity to designated sites such as SAC, SPA, Ramsar, SSSI or SINC, other than those in the Segensworth cluster and some of those close to Swanwick Station. However, for the most part this option successfully avoids sites with features of known ecological value on site. The Warsash Maritime Academy scheme should aim to avoid losses of priority habitat or impacts to the adjacent SINC/LNR/SSSI/SAC/SPA/Ramsar. Site 324 is believed to be entirely comprised of coastal floodplain grazing marsh priority habitat, so delivering this site without long term ecological impacts will be problematic.
8 Natural Resources	A range of spatially specific, mixed effects are predicted for this objective. Sites within the existing urban areas are largely expected to result in positive effects for the protection of natural resources by reducing development pressure on countryside sites with greater potential value for agriculture or minerals extraction, but greenfield allocations are likely to lead to some loss of these resources. Sites around the SPZ north-east of Fareham will require specific measures to prevent groundwater pollution. Development of sites in the Wallington cluster are most likely to result in long term negative effects due to the quality of agricultural land in this area, underlying minerals deposits and the SPZ - project proposals will need to demonstrate how land of greatest agricultural value can be preserved and consider whether minerals can be extracted prior to construction.
9 Economy & Jobs	Largely neutral effects at the site level because all sites listed in this option are primarily for new residential development, although short term positive effects via local employment and purchasing during the construction stage are possible.



SA Objective	Commentary
10 Vitality of Centres	Largely neutral effects at the site level, but Fareham Town Centre sites are likely to increase footfall, potentially improving vitality and viability of the centre.
11 Health	Although none of the site proposals include specific provision of health facilities, most sites are reasonably well located in relation to publicly accessible greenspace while regeneration of brownfield sites may help to improve the perception of public safety. Significant positive effect predicted. The plan should consider measures to increase accessibility to open space in the Warsash - Greenaway Lane cluster, particularly around Brook Lane, and at Wallington.
-	Option 3B
1 Housing	Significant positive effect predicted over the short and long term. Most site yields likely to exceed the threshold for affordable housing contributions and overall housing requirement likely to be met.
2 Heritage	Largely neutral effects at the site level, but with a number of uncertainties in relation to sites in close proximity to a conservation area, listed building or other feature of historical importance - particularly in Fareham Town Centre. Overall effect will be dependent on the scale, massing and design of development.
3 Landscape	Several neutral or positive effects predicted at the site level, particularly for sites assessed as having high development capacity in the landscape study (e.g. those in the Warsash - Greenaway Lane cluster) - allocation of these sites for development will help to reduce development pressure in other, more sensitive parts of the borough. Sites in the Segensworth and Portchester Downend clusters were still considered to have moderate development capacity, and so the nature of effects in these locations will be dependent on the scale, massing and design of development. However, four of the urban fringe sites (plus Warsash Maritime Academy) are constrained by low development potential and will require a scheme of exceptional design quality, while almost none are unconstrained. Overall, mixed effects are predicted over the long term.
4 Accessibility	Majority of sites are sustainably located which will improve accessibility and encourage travel by sustainable modes, although the urban fringe site at Wickham Road is less sustainably located. Significant positive effect predicted.
5 Climate Change	Majority of sites will help to encourage travel by sustainable modes and/or are located in areas of low flood risk. The Warsash Maritime Academy scheme will need to avoid development within the flood zone and demonstrate that there is no increased risk to life/property in the CCMA. Overall, significant positive effects are predicted over the short and long term.
6 Pollution	Predominantly positive effects predicted for receptors sensitive to sources of pollution. However, development at the Portchester Downend cluster and sites 27, 3052, 3118 and 3036 will require specific layout and design measures to mitigate the effects of onsite historic landfills and SPZ1, and nearby M27.
7 Biodiversity	Majority of sites could lead to significant ecological impacts due to proximity to designated sites such as SAC, SPA, Ramsar, SSSI or SINC, other than those in the Segensworth cluster and some urban fringe sites. However, for the most part this option successfully avoids sites with features of known ecological value on site. The schemes for sites 3036 and 3088 should aim to avoid losses of priority habitat or impacts to the adjacent nature conservation sites.



Option 3C

October 2017

SA Objective	Commentary
8 Natural Resources	A range of spatially specific, mixed effects are predicted for this objective. Sites within the existing urban areas are largely expected to result in positive effects for the protection of natural resources by reducing development pressure on countryside sites with greater potential value for agriculture or minerals extraction, but greenfield allocations are likely to lead to some loss of these resources. Sites around the SPZ north-east of Fareham will require specific measures to prevent groundwater pollution.
9 Economy & Jobs	Largely neutral effects at the site level because all sites listed in this option are primarily for new residential development, although short term positive effects via local employment and purchasing during the construction stage are possible.
10 Vitality of Centres	Largely neutral effects at the site level, but Fareham Town Centre sites are likely to increase footfall, potentially improving vitality and viability of the centre.
11 Health	Although none of the site proposals include specific provision of health facilities, most sites are reasonably well located in relation to publicly accessible greenspace while regeneration of brownfield sites may help to improve the perception of public safety. Significant positive effect predicted. The plan should consider measures to increase accessibility to open space in the Warsash - Greenaway Lane cluster, particularly around Brook Lane.

1 Housing Significant positive effect predicted over the short and long term. Most site yields likely to exceed the threshold for affordable housing contributions and overall housing requirement likely to be met.

2 Heritage Largely neutral effects at the site level, but with a number of uncertainties in relation to sites in close proximity to a conservation area, listed building or other feature of historical importance - particularly in Fareham Town Centre. Overall effect will be dependent on the scale, massing and design of development.

3 Landscape Largely neutral or positive effects at the site level for sites in Fareham Town Centre and those assessed as having high development capacity in the landscape study (e.g. in the Warsash - Greenaway Lane cluster) - allocation of these sites for development will help to reduce development pressure in other, more sensitive parts of the borough. Sites in the Segensworth and Portchester Downend clusters were still considered to have moderate development capacity, and so the nature of effects in these locations will be dependent on the scale, massing and design of development. However, all of the Newgate Lane South sites (plus Warsash Maritime Academy) will require a scheme of exceptional design guality to overcome landscape constraints. Overall, mixed effects are predicted over the long term.

4 Accessibility Majority of sites are sustainably located which will improve accessibility and encourage travel by sustainable modes, although the site at Newgate Lane South is less sustainably located. Significant positive effect predicted.

5 Climate Change Majority of sites will help to encourage travel by sustainable modes and/or are located in areas of low flood risk. The Warsash Maritime Academy scheme will need to avoid development within the flood zone and demonstrate that there is no increased risk to life/property in the CCMA. Overall, significant positive effects are predicted over the short and long term.



SA Objective	Commentary
6 Pollution	Predominantly positive effects predicted for receptors sensitive to sources of pollution. However, development at the Portchester Downend cluster will require specific layout and design measures to mitigate the effects of onsite historic landfills and SPZ1, and adjacent M27.
7 Biodiversity	Majority of sites could lead to significant ecological impacts due to proximity to designated sites such as SAC, SPA, Ramsar, SSSI or SINC, other than those in the Segensworth cluster. However, for the most part this option successfully avoids sites with features of known ecological value on site. The Warsash Maritime Academy scheme should aim to avoid losses of priority habitat or impacts to the adjacent SINC/LNR/SSSI/SAC/SPA/Ramsar.
8 Natural Resources	A range of spatially specific, mixed effects are predicted for this objective. Sites within the existing urban areas are largely expected to result in positive effects for the protection of natural resources by reducing development pressure on countryside sites with greater potential value for agriculture or minerals extraction, but greenfield allocations are likely to lead to some loss of these resources. Sites around the SPZ north-east of Fareham will require specific measures to prevent groundwater pollution.
9 Economy & Jobs	Largely neutral effects at the site level because all sites listed in this option are primarily for new residential development, although short term positive effects via local employment and purchasing during the construction stage are possible.
10 Vitality of Centres	Largely neutral effects at the site level, but Fareham Town Centre sites are likely to increase footfall, potentially improving vitality and viability of the centre.
11 Health	Although none of the site proposals include specific provision of health facilities, most sites are reasonably well located in relation to publicly accessible greenspace while regeneration of brownfield sites may help to improve the perception of public safety. Significant positive effect predicted. The plan should promote measures to increase accessibility to open space in the Warsash - Greenaway Lane cluster, particularly around Brook Lane.

Table 5.2: High level assessment of strategic alternatives for employment development

SA Objective	Commentary
-	Option 4
1 Housing	Neutral - no provision for residential development within the employment allocations.
2 Heritage	Together the proposed allocations at Daedalus contain 20 unlisted historic buildings and a large part of the HMS Daedalus Airfield HCC Archaeology Yellow Alert. The plan should require development proposals for new and intensified employment uses to maximise compatibility with these features, incorporating them into the fabric of development where possible, and be informed by adequate assessment, interpretation and protection of valuable historic assets. Overall effect will be dependent on the scale, massing and design of development.
3 Landscape	Neither Daedalus allocation is within an area of constrained landscape capacity - allocation of these sites for development will help to reduce development pressure in other, more sensitive parts of the borough. However, Daedalus East is adjacent to Woodcot - Alver Valley LCA 8.2c, an area of high landscape sensitivity and low development capacity. The scale, massing and form of development proposals will need to account for this with a design of appropriate



SA Objective	Commentary
	quality to overcome landscape constraints.
4 Accessibility	Daedalus West has good accessibility, being close to Stubbington

Daedalus West has good accessibility, being close to Stubbington/Hill Head, but Daedalus East is more isolated. Planned improvements to the transport			
network may help to alleviate this, but could also further encourage reliance on non-sustainable modes.			
Both sites are located in areas of low flood risk, but Daedalus East has limited accessibility by sustainable transport. Mixed effects are predicted over the			
long term.			
Both sites are unconstrained by sources of or receptors sensitive to pollution.			
Potential for significant ecological impacts due to proximity to designated sites such as SAC, SPA, Ramsar and SSSI. However, there are no known featu			
of ecological value within or adjacent to either site.			
Daedalus East contains large areas which overlie safeguarded minerals deposits, and a small section is of Grade 3a agricultural land which could be lost or			
sterilised by development. Daedalus is unconstrained by the presence of natural resources.			
Significant positive effect predicted over the medium to long term.			
Neutral - not within nor likely to compete with existing centres.			
Neutral in relation to the employment allocations, but it is noted that Daedalus West includes land allocated for open space and allotments.			
Option 5			
Neutral - no provision for residential development within the employment allocations.			
Neutral - no known heritage features on site or adjacent.			
Neutral or positive effects at the site level, particularly for sites assessed as having high development capacity in the landscape study (sites 20 and 3034) -			
Neutral or positive effects at the site level, particularly for sites assessed as having high development capacity in the landscape study (sites 20 and 3034) -			
Neutral or positive effects at the site level, particularly for sites assessed as having high development capacity in the landscape study (sites 20 and 3034) - allocation of these sites for development will help to reduce development pressure in other, more sensitive parts of the borough. Site 3054 is in the urban			
Neutral or positive effects at the site level, particularly for sites assessed as having high development capacity in the landscape study (sites 20 and 3034) - allocation of these sites for development will help to reduce development pressure in other, more sensitive parts of the borough. Site 3054 is in the urban area dominated by employment land uses and is also unconstrained in landscape terms. Significant positive effects are predicted over the long term.			
Neutral or positive effects at the site level, particularly for sites assessed as having high development capacity in the landscape study (sites 20 and 3034) - allocation of these sites for development will help to reduce development pressure in other, more sensitive parts of the borough. Site 3054 is in the urban area dominated by employment land uses and is also unconstrained in landscape terms. Significant positive effects are predicted over the long term. Site 3054 has good accessibility, being in an employment area and close to Swanwick rail station, but sites 20 and 3034 are more isolated in relation to sustainable transport modes. Mixed effects are predicted over the long term.			
Neutral or positive effects at the site level, particularly for sites assessed as having high development capacity in the landscape study (sites 20 and 3034) - allocation of these sites for development will help to reduce development pressure in other, more sensitive parts of the borough. Site 3054 is in the urban area dominated by employment land uses and is also unconstrained in landscape terms. Significant positive effects are predicted over the long term. Site 3054 has good accessibility, being in an employment area and close to Swanwick rail station, but sites 20 and 3034 are more isolated in relation to			
Neutral or positive effects at the site level, particularly for sites assessed as having high development capacity in the landscape study (sites 20 and 3034) - allocation of these sites for development will help to reduce development pressure in other, more sensitive parts of the borough. Site 3054 is in the urban area dominated by employment land uses and is also unconstrained in landscape terms. Significant positive effects are predicted over the long term. Site 3054 has good accessibility, being in an employment area and close to Swanwick rail station, but sites 20 and 3034 are more isolated in relation to sustainable transport modes. Mixed effects are predicted over the long term. All three sites are located in areas of low flood risk, but the Wallington sites have limited accessibility by sustainable transport. Mixed effects are predicted over the long term.			
Neutral or positive effects at the site level, particularly for sites assessed as having high development capacity in the landscape study (sites 20 and 3034) - allocation of these sites for development will help to reduce development pressure in other, more sensitive parts of the borough. Site 3054 is in the urban area dominated by employment land uses and is also unconstrained in landscape terms. Significant positive effects are predicted over the long term. Site 3054 has good accessibility, being in an employment area and close to Swanwick rail station, but sites 20 and 3034 are more isolated in relation to sustainable transport modes. Mixed effects are predicted over the long term. All three sites are located in areas of low flood risk, but the Wallington sites have limited accessibility by sustainable transport. Mixed effects are predicted			



SA Objective	Commentary
7 Biodiversity	Potential for significant ecological impacts due to proximity to designated sites such as SAC, SPA, Ramsar and SSSI. However, there are no known features of ecological value within or adjacent to sites 3034 or 3054. Site 20 is believed to be almost entirely comprised of coastal floodplain grazing marsh priority habitat, so delivering this site without long term ecological impacts will be problematic.
8 Natural Resources	Development of sites at Wallington (20 and 3034) are most likely to result in long term negative effects due to the quality of agricultural land in this area, underlying minerals deposits and the SPZ - project proposals will need to justify losses of BMV agricultural land and consider whether minerals can be extracted prior to construction while also incorporating measures to prevent groundwater pollution. Site 3054 is of lower agricultural quality but still contains safeguarded minerals deposits.
9 Economy & Jobs	Significant positive effect predicted over the medium to long term.
10 Vitality of Centres	Neutral - not within nor likely to compete with existing centres.
11 Health	Neutral - no provision for health or open space within the employment allocations.
-	Option 6
1 Housing	Neutral - no provision for residential development within the employment allocations.
2 Heritage	There are no known heritage features within or adjacent to site 20. Together the proposed allocations at Daedalus contain 20 unlisted historic buildings and a large part of the HMS Daedalus Airfield HCC Archaeology Yellow Alert. The plan should require development proposals for new and intensified employment uses to maximise compatibility with these features, incorporating them into the fabric of development where possible, and be informed by adequate assessment, interpretation and protection of valuable historic assets. Overall effect will be dependent on the scale, massing and design of development.
3 Landscape	Site 20 is assessed as having high development capacity in the landscape study, while neither Daedalus allocation is within an area of constrained landscape capacity - allocation of these sites will help to reduce development pressure in other, more sensitive parts of the borough. However, Daedalus East is adjacent to Woodcot - Alver Valley LCA 8.2c, an area of high landscape sensitivity and low development capacity. The scale, massing and form of development proposals will need to account for this with a design of appropriate quality to overcome landscape constraints. Overall, positive effects are predicted over the long term.
4 Accessibility	Daedalus West has good accessibility, being close to Stubbington/Hill Head, but Daedalus East and site 20 are more isolated in relation to sustainable transport modes. Planned improvements to the transport network may help to alleviate this, but could also further encourage reliance on non-sustainable modes.
5 Climate Change	All proposed sites are located in areas of low flood risk, but Daedalus East and site 20 have limited accessibility by sustainable transport. Mixed effects are predicted over the long term.



SA Objective	Commentary	
6 Pollution	Both Daedalus sites are unconstrained by sources of or receptors sensitive to pollution, but development at the Wallington site will need to take account of potential impacts to the SPZ. Although no residential development is proposed, specific layout and design measures to mitigate the effects of the adjacent M27 should also be considered.	
7 Biodiversity	Potential for significant ecological impacts due to proximity to designated sites such as SAC, SPA, Ramsar and SSSI. However, there are no known features of ecological value within or adjacent to either Daedalus site. Site 20 is believed to be almost entirely comprised of coastal floodplain grazing marsh priority habitat, so delivering this site without long term ecological impacts will be problematic.	
8 Natural Resources	Daedalus East contains large areas which overlie safeguarded minerals deposits, and a small section is of Grade 3a agricultural land which could be lost or sterilised by development. Daedalus West is unconstrained by the presence of natural resources. Development of site 20 is most likely to result in long term negative effects due to the quality of agricultural land in this area, underlying minerals deposits and the SPZ - project proposals will need to justify losses of BMV agricultural land and consider whether minerals can be extracted prior to construction while also incorporating measures to prevent groundwater pollution.	
9 Economy & Jobs	Significant positive effect predicted over the medium to long term.	
10 Vitality of Centres	Neutral - not within nor likely to compete with existing centres.	
11 Health	Neutral in relation to the employment allocations, but it is noted that Daedalus West includes land allocated for open space and allotments.	

6 Assessment of Draft Local Plan

6.1 High Level Assessment of Policies

- 6.1.1 Having completed high level assessments for the long list of potential site allocations, and the 14 strategic alternatives for residential and employment land, it was considered prudent to repeat the process for the proposed policies of the Draft Plan. Applying the HLA to proposed policies allows attention to be focused on particular strategic locations or policy themes which potentially lead to significant negative effects, while identifying those which are broadly neutral or positive overall. The results are given at Appendix J.
- 6.1.2 The findings show that policies for Strategic Housing Provision (H1), Strategic Employment Land Provision (E1) and Development Allocations (DA1) are predicted to lead to a broad range of positive, mixed and occasionally negative effects against the majority of SA Objectives. The effects of these policies will largely be determined by the way they are implemented at the site level and are likely to be spatially-specific; they will depend on which sites are allocated to implement the strategy. In order to examine the true effects of these policies, detailed assessments were prepared for site allocations with potentially significant environmental or socio-economic effects, as described below.
- 6.1.3 A similarly mixed range of effects are predicted for Strategic Site at Welborne (SP2). However, development at Welborne will be driven by the Welborne Plan which was adopted in 2015 and underwent its own comprehensive Sustainability Appraisal and Habitats Regulations Assessment processes. For the avoidance of repetition, the proposal's positive and negative effects are not repeated here.
- 6.1.4 The majority of Development Management policies were predicted to have mainly neutral or positive impacts, which is to be expected because they aim to influence the design of development proposals and identify standards to which they should strive to adhere. For the most part, Development Management policies seek to be permissive towards certain types of development which fulfil specific criteria, and aim to neutralise the potential for significant negative effects where they are most apparent.

6.2 Detailed Assessment Matrices

- 6.2.1 Detailed assessment matrices (DAMs), as described at section 2.3.5, were prepared for any proposed site allocation appraised at the high level stage as having greater negative than positive effects overall, or those with one or more strong negative impacts on at least one SA Objective (see Chapter 5). Existing allocations from the current adopted Local Plan were excluded from this process and not re-appraised. To summarise, DAMs were prepared for the following sites, and can be viewed at Appendix K:
 - Greenfield Cluster 1: ID3126 North & South of Greenaway Lane, Warsash;



- Greenfield Cluster 2: ID3128 Southampton Road, Segensworth;
- Greenfield Cluster 3: ID3133 Newgate Lane South, Fareham;
- ID3088 Warsash Maritime Academy;
- ID3030 Downend Road East, Portchester;
- ID3105 Funtley Road North, Fareham;
- ID3121 Funtley Road South, Fareham;
- ID3013 Pinks Hill (south-east), Fareham (sites 3013 and 1352 together form site 1998);
- ID1352 Pinks Hill (north-west), Fareham (sites 3013 and 1352 together form site 1998);
- ID324 North Wallington and Standard Way, Fareham;
- ID3032 Moraunt Drive, Portchester;
- > ID20 Standard Way, Wallington; and
- ID3113 Daedalus East (Faraday) Extended.

6.3 Appraisal Commentary by SA Objective

6.3.1 The following sections present a commentary on the predicted significant positive and negative effects of the Draft Plan on each SA Objective. Figure 6.1 to Figure 6.3 illustrate the distribution of proposed development site allocations at the Draft Plan stage.

6.4 SA1: To Provide Good Quality and Sustainable Housing for All

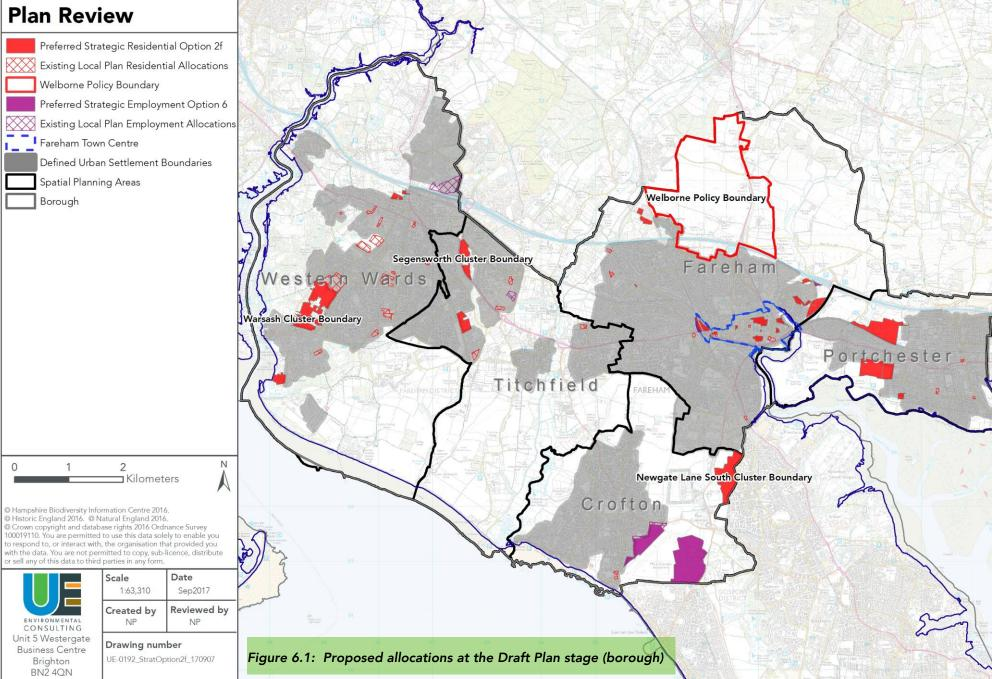
- 6.4.1 Dwelling vacancy rates in Fareham are favourable when compared to regional and national averages, but the total number of vacant dwellings was 1,075 in Fareham in 2014, 12% higher than in 2004. The supply of new affordable housing has generally been positive since 2006/07 but dipped below target in recent years; the five year average to 2011/12 was 75 new affordable housing need of 302 dwellings per annum. The number of households on the Local Authority Housing Register (register of applications for social rented housing) in 2014 was 1,225¹⁰, which is a significant decrease from 2013 (2,450 households) and counters a nearly ten year upward trend.
- 6.4.2 The Local Plan is expected to have a major positive effect on the provision of homes, including affordable homes. Overall the plan provides for 11,300 dwellings, exceeding objectively assessed needs by 8%. Policy H2 stipulates that all developments of 11 of more dwellings should provide 30% as affordable homes (20% in Fareham Town Centre) of a mix of types, tenure and sizes, subject to viability. Policies H4 to H10 target a range of factors related to housing, including rural exception sites, adaptability/accessibility, self-build and provision for older people and gypsies, travellers and travelling showpeople, while the quality of homes is also addressed in policies on design and sustainability.

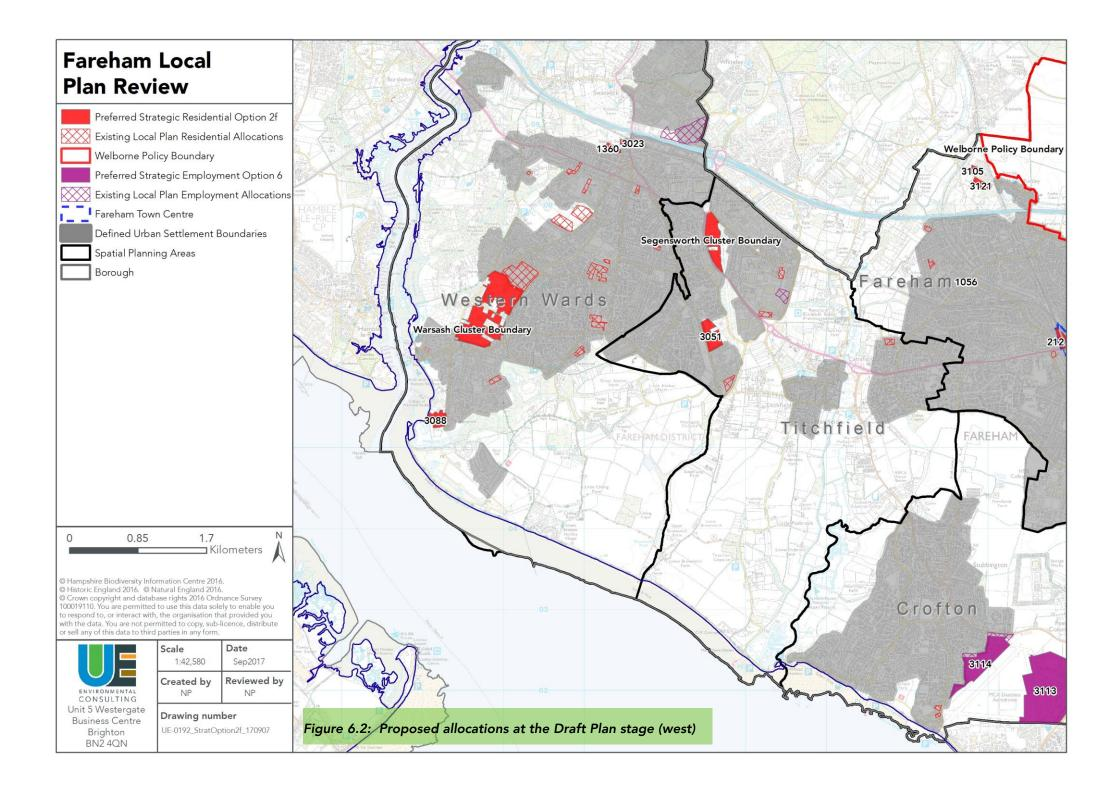
¹⁰ Shelter (2015): <u>Housing Databank</u>. Accessed online [22/1/16].

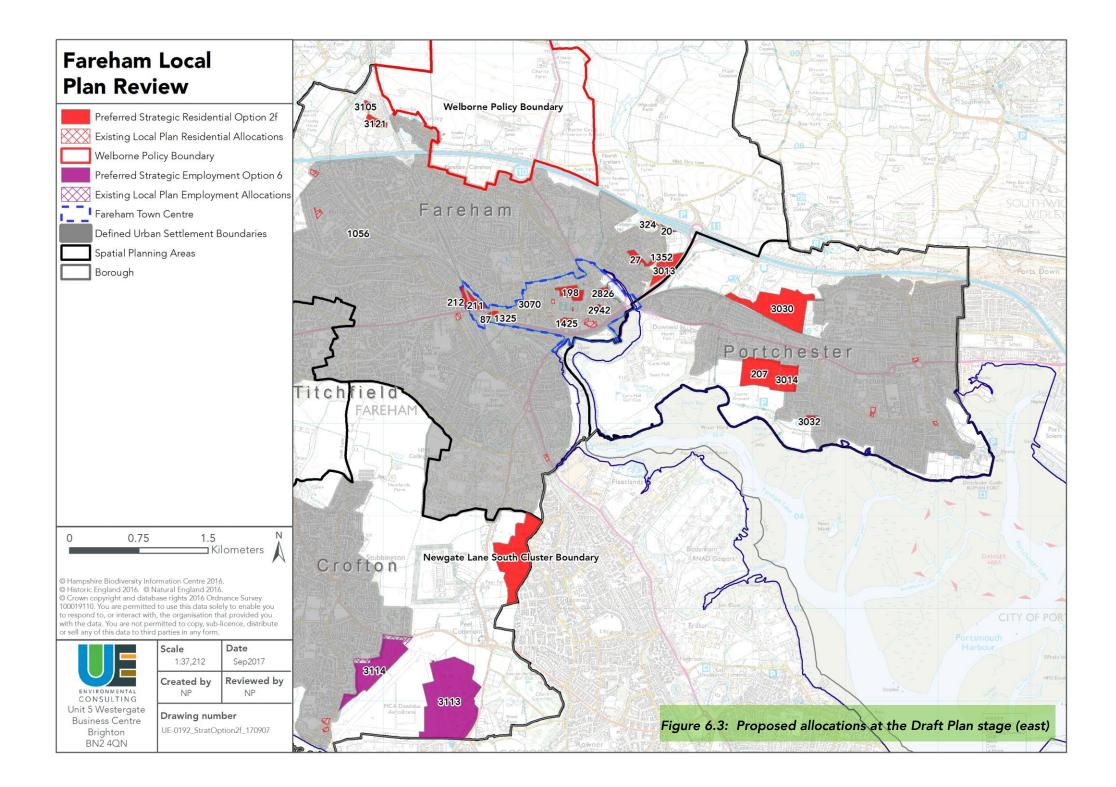


⁹ Fareham Borough Council: *Authority Monitoring Report 2016-2016*. Accessed online [8/8/17] at: http://www.fareham.gov.uk/PDF/planning/local_plan/AMR2015_2016Final.pdf

Fareham Local







6.4.3 More generally speaking, SP5 directs new residential development to within defined urban settlement boundaries, which serves to preserve the undeveloped nature of the countryside as well as improve the accessibility of new homes to existing centres, services and facilities. However, SP7 enables new homes to be brought forward for rural workers where an exceptional need is identified. A number of Development Management policies are also predicted to make a positive contribution to this objective, including D1 (High Quality Design), D5 (Energy and Water Efficiency) and D6 (Water Resources). In summary, long-term, significant positive effects are predicted in relation to the housing objective.

6.5 SA2: To Conserve and Enhance Built and Cultural Heritage

- 6.5.1 Fareham borough is host to a wide range of built and cultural heritage features, as outlined at Appendix D, including over 400 listed buildings, 13 conservation areas, five scheduled monuments and one protected wreck. Particular features of interest include the grade I listed and scheduled monument of Portchester Castle, the scheduled monuments of Titchfield Abbey and the WWI heavy anti-aircraft gunsite at Monument Farm, and the wreck of the Grace Dieu, the largest of Henry V's 'great ships' and probably one of the largest clinker vessels ever built. A number of proposed development sites therefore have the potential to negatively affect the setting or fabric of these features, including sites of architectural or archaeological value.
- 6.5.2 For instance, Fort Nelson scheduled monument is located c.600m north of land east of Downend Road, Portchester (Housing Allocation HA4). Although it is unlikely to be directly affected due to its distance from the site, and its setting is unlikely to deteriorate further due to interpositioned development including the M27, the site would be visible in views south from the Fort. The nearby Down End Chalk Pit (geological) SSSI may contain Palaeolithic remains which would require preservation/ interpretation if affected by the development.
- 6.5.3 A group of six listed buildings located near the junction of Greenaway & Brook Lanes is unlikely to be directly affected by the Warsash Greenaway Lane cluster due to their distance from the cluster boundary (the closest being the Grade II listed former barn at Great Brook c.60m west). Their setting is likely to be preserved as a result of interpositioned properties. However, an archaeological Yellow alert located c.5m north-east of the northern part of the cluster (Cremation cemetery at Peters Road Locks Heath) could be negatively affected by the scale of development proposed (either directly or its setting); Yellow alert areas are archaeological sites of sub-national importance, and known complexity/extent. However, this is within an adjacent existing allocation under construction, and so is likely to have already been documented, protected or destroyed.
- 6.5.4 The Grade II listed Foxbury Cottages and Farmhouse is located on Newgate Lane c.80m west of the. Whilst unlikely to be directly affected due to its distance from the cluster boundary, its setting is likely to deteriorate as a result of the scale of development proposed and the unrestricted views between the building and the southern part of the site, which is currently formed of large open fields with low gappy hedgerows and occasional mature trees.

- 6.5.5 A number of sites are proposed for residential or employment development in the (Grade II listed) Fort Wallington area including those on Standard Way and Pinks Hill. Two archaeological Green alerts are located near here (pillboxes at Fort Wallington) and could be negatively affected by the scale of development proposed (either directly or their setting); Green alert areas are archaeological sites of known complexity but for which there is not yet a known extent. Another three Green alerts are nearby to the south/south-west, and Wallington conservation area is to the north-west. The settings of these features could be negatively affected by the proposals.
- 6.5.6 Warsash Maritime Academy (HA7) contains the Grade II listed buildings at the School of Navigation which would be directly affected by proposals to retain and convert them (subject to feasibility), and whose setting may deteriorate as a result of changed use. However, conversion to residential may be beneficial by providing a long term active use and preventing them from falling into disrepair.
- 6.5.7 Daedalus East contains 14 unlisted historic buildings (the hangers) and a large part of the HMS Daedalus Airfield HCC Archaeology Yellow Alert. Depending on the scale, massing and design of development proposals, the historic buildings and archaeological remains could be negatively affected directly, while their setting would also be at risk of deteriorating. The next nearest heritage assets are a group of Grade II listed buildings at Shoot Farm c.340m east, but these are unlikely to be directly affected due to their distance from the site.
- 6.5.8 In Fareham Town Centre, three sites are proposed within or adjacent to conservation areas at Fareham High Street and Osborn Road and their multitude of listed buildings; Lysses Car Park (FTC8), the Civic Area FTC1) and Wykeham School House (FTC9; itself Grade II listed). Such developments could result in direct damage to features of historical interest or, if insensitively designed, detract from the overall quality, character and setting of the area.
- 6.5.9 The protected wreck site of the Grace Dieu, a large clinker-built carrack which burnt in the River Hamble in 1439 after being struck by lightning, falls partly within the Upper Hamble and Curbridge Creek Mooring Restriction Area outlined by policy NE5. Although the purpose of the policy is restrict new moorings which could negatively affect visual amenity or safe navigation, moorings in the vicinity of the Grace Dieu could impact on the fabric or setting of the wreck. Any proposed moorings in this area will need to take account of the wreck in the siting, design and method of construction.
- 6.5.10 In order to help avoid these negative effects, the plan sets out a policy requirement for the protection and enhancement of the historic environment (D3) while D1 contains design standards that will enable development to come forward in a way which could enhance the setting of heritage features. For sites where the possibility of negative effects has been identified, mitigation is proposed including suggested requirements for a Heritage Statement to accompany the planning application and, where evidence points to potential presence of remains, site-specific mitigation such as investigative trenching, an archaeological watching brief, and recovery and interpretation of remains.



6.5.11 In conclusion, the potential for short-term and long-term significant negative effects in relation to built and cultural heritage is real. However, it should be possible to reduce negative effects via high quality designs which respond to and enhance the setting of historical features and through the use of an appropriate selection of materials and considered design, while there is also potential for some positive long-term effects.

6.6 SA3: To Conserve and Enhance the Character of the Landscape

- 6.6.1 The basic structure of Fareham's remaining countryside can be distilled down to a few key components: the open, rolling chalk downland of Portsdown Hill and heavily wooded farmland of the Forest of Bere to the north; the flat, coastal plain framed by estuarine/marine landscapes to the south; and the Hamble and Meon Valleys, and other river valleys that cut through the Borough from north to south, connecting the rural hinterland with the coast (LDA Design, 2017). This basic landscape structure represents the 'essence' of Fareham's landscape and provides a framework for the Borough's settlements, shaping their form and their character. Maintaining the ability to read this 'bigger picture' in the landscape of Fareham will be a fundamental test of the acceptability of future landscape change. It is paramount that the essential structure of the landscape (the essence of Fareham's character) remains evident to future generations, along with the more detailed variations in local character, that give different parts of the Borough their own distinctive identity and particular sense of place.
- 6.6.2 Although the Draft Plan in general and proposed policies SP5 and SP6 in particular direct development towards the existing defined settlement boundaries and areas of lower landscape sensitivity, some of the site proposals are nevertheless predicted to lead to negative effects on landscape character.
- 6.6.3 The Newgate Lane South cluster is within the Woodcot Alver Valley Local Landscape Character Area (LLCA) 8.1a and is typified by open coastal plain arable fields with weak structure, and is within the Stubbington - Fareham Strategic Gap. The Landscape Character Assessment (LCA) concludes that the site is of high sensitivity (moderate to high value, and high susceptibility to change), mainly because of its openness, rural agricultural character, absence of prominent urban features, and position on the coastal plain. However, its value is likely to be adversely affected by the southern section of the proposed Newgate Lane to Peel Common Roundabout link road. Significant development in addition to the road scheme is likely to permanently alter the area's character to urban, and lead to increasing coalescence between the settlements of Fareham and Gosport. Moderate negative effects on SA Objective 3 are predicted over the long term, even with mitigation.
- 6.6.4 The Portchester Downend site is within the Portsdown LLCA 11.3c and is typified by open arable downs of fringe character, forming an area of 'captured' farmland bounded by roads (including the M27), railway and urban areas. The LCA concludes that the area is of lower sensitivity, although the middle and upper slopes are visible in the far distance from over 1km to the south. There is better scope to accommodate new development outside of the site to the south by locating it towards the lower part of the slope (maintaining a sense of green backdrop along the skyline) and through new planting to reinstate former field boundaries and landscape features (e.g. belts of trees and copses) to break up and provide screening of

development in views from the south. Nevertheless significant effects are likely, both during construction and through impacts on the setting of Portchester.

- 6.6.5 The Warsash Maritime Academy site is within the Lower Hamble Valley LLCA 2.1c and is typified by open coastal amenity land. The LCA concludes that the area is of high sensitivity, has a strong visual relationship with the adjacent high quality river landscape, and the semi-natural habitats at Hook Lake, and has little or no potential to accommodate new development. The mature tree cover, wetlands and open spaces alongside the river within the grounds of the maritime college are also of value and contribute to the setting of the River Hamble. These should be retained as far as possible in any future proposals for redevelopment of the campus land. Reuse of the existing buildings is likely to be compatible with the site's landscape value, although there is a risk of incremental changes in character. Minor negative effects on SA Objective 3 are predicted over the long term.
- 6.6.6 The site at Moraunt Drive, Portchester, is within the Cams Wicor Coastal Plain LLCA 12.1c and is typified by open coastal plain of fringe character, forming an area of 'captured' farmland bounded by roads (including the M27), railway and urban areas. The LCA concludes that the area is of moderate sensitivity, characterised by a small-scale patchwork of open amenity grassland, strong belts of trees and areas of woodland, scrub and rough grassland, squeezed between built development to the north and the open water of Portsmouth Harbour to the south. The vegetation cover makes a significant contribution to the character and quality of the open spaces within this corridor, providing enclosure and shelter from coastal exposure and helping to reduce the influence of neighbouring urban development. Overall the LLCA is of moderate to high landscape quality. Significant effects are likely, both during construction and through impacts on the setting of Portsmouth Harbour, and moderate negative effects are predicted over the long term.
- 6.6.7 Conversely, there are certain sites where there is scope for an improvement on the existing situation, as with the Warsash Greenaway Lane cluster for instance. The cluster is within the Lower Hamble Valley LLCA 2.2a and is typified by small scale horticulture & smallholdings and wooded valley. The LCA concludes that the site is of low sensitivity, mainly because the character and quality of the landscape has been adversely affected by urban influences and some elements of the landscape are in poor condition. There is limited visibility from surrounding areas and the site does not make a significant contribution to the urban setting, meaning that the landscape is more tolerant of change and there is scope for development to bring about positive opportunities change by creating a coherent identity and sense of place. Short term negative effects on SA Objective 3 are possible, but long term positive effects should be deliverable if opportunities are embraced by development proposals.
- 6.6.8 Similarly the Segensworth cluster is within the Titchfield Corridor LLCA 5.1a and is typified by horticulture & smallholdings with a wooded valley running down the east side. The LCA concludes that the site is of lower sensitivity, due both to its low intrinsic landscape value and the adverse influences along its western boundary (A27, large employment units etc.), overhead power lines and areas of rough ground and 'vacant' land. Development would alter its character from undeveloped to urban but this would not necessarily result in unacceptable landscape impacts if it is well-integrated within the existing field pattern and structure of



vegetation along road and field boundaries, and adequate buffers are incorporated to prevent impacts on the wooded valley landscape to the east.

- 6.6.9 The employment site at Daedalus East (Faraday) is not within an area of directly constrained landscape capacity, and allocation will help to reduce development pressure in other, more sensitive parts of the borough. It is, however, adjacent to Woodcot Alver Valley LCA 8.2c, an area of open coastal plain and enclosed coastal amenity land of high landscape sensitivity (within the Stubbington Fareham Strategic Gap) and low development capacity. Depending on the scale, massing and form of development, significant landscape impacts are possible by diminishing the coastal and rural character of adjacent land and impinging on the role of the strategic gap. On balance, mixed effects are predicted for this site over the long term.
- 6.6.10 As with negative impacts on heritage features, proposed policies SP5, SP6, D1 and NE1 are key to helping to reduce the scope for impacts by directing development towards existing urban areas and away from Strategic Gaps, requiring development proposals to respect, enhance and not harm the character or function of the landscape in which they sit. Similarly policy NE5 on new moorings specifically refers to the need to protect visual amenity in and around the River Hamble and Fareham Lake. The detailed site assessments include a range of recommendations, drawn mainly from the LCA, to mitigate landscape impacts, such as avoiding modifications to landform, siting development within existing field patterns and structural vegetation, avoiding intrusive structures or tall buildings in sensitive locations, or reinstating former features which have been lost from the landscape. Nonetheless there is likely to be a degree of short- and long-term residual negative impact on landscape character, quality and visual setting at the local scale in some parts of the borough.

6.7 SA4: To Promote Accessibility and Encourage Travel by Sustainable Means

- 6.7.1 The baseline (Appendix D) illustrated the spatial variability in accessibility to key services by walking, public transport and cycling from different parts of the borough, based on Census 2011 data. The data were mapped as travel time to employment centres, GP, hospitals, primary and secondary schools, foodstores and town centres. In general terms the data show that travel times are shortest for residents in town and district centres, particularly for accessibility to employment centres, schools and foodstores, but this pattern is less uniform for access to health care facilities. Warsash, Hill Head, Fareham East and Fareham North are the locations which tend to have the longest travel times to key services, although the development of Welborne will improve accessibility to a range of services (employment, foodstores, schools and healthcare) in Fareham East and North.
- 6.7.2 The spatial strategy and proposed policy SP5 in particular direct development proposals to locations within existing settlement boundaries, resulting in significant short-, medium- and long-term beneficial effects by directing development to more sustainable locations (such as Fareham Town Centre) where there is a range of existing facilities and services, a mix of uses and opportunities for employment and a choice of sustainable transport modes. Notwithstanding this, some negative effects are predicted in relation to site allocations on the urban fringe or in less well connected locations, such as those at Funtley Road (Fareham) and the greenfield cluster at Newgate Lane South. Sites with ready access to the M27 are assessed

as leading to mixed effects because, although future users will have good access, proximity to the motorway is likely to limit opportunities for sustainable patterns of travel to develop. Certain site-specific recommendations are made to help maximise this effect, such as the provision of on site cycle facilities and improved links to walking and cycling routes.

6.7.3 Turning to the plan's transport strategy, policies T1 and T2 are predicted to result in positive effects by increasing accessibility to jobs and local services, and T1 in particular is positive for promoting sustainable transport. T2 safeguards the route alignment of two new road links, the unbuilt section of Rookery Avenue and the Stubbington Bypass, which are being taken forward by Hampshire County Council as the highways authority. The route of the former runs through Gull Coppice SINC, an area of ancient woodland, while the latter could affect a range of features including the Meon Gap, priority habitats, Brent goose / wader sites of uncertain importance and areas of archaeological value. However, T2's reference to safeguarded land is considered within this assessment to be a factual statement of third-party policy rather than a novel proposal to implement the routes, and safeguarding the land from other uses is not predicted to result in significant negative effects on features of landscape, heritage or biodiversity value.

6.8 SA5: To Minimise Carbon Emissions and Promote Adaptation to Climate Change

- 6.8.1 Areas at risk of flooding within the borough are focused on the main river corridors of the Hamble, Meon and Wallington, Brownwich stream, Hook Lake and at low lying areas along the coast such as the area south of Hook where two Coastal Change Management Areas (CCMA) are in operation.
- 6.8.2 For the most part the preferred development strategy successfully avoids locations at risk from fluvial or tidal flooding and coastal erosion, but with one minor exception. Around a quarter of the western end of the Warsash Maritime Academy site is subject to flood risk zones 2 and 3, while part of its south (7%) falls within the Hook Spit to Workman's Lane CCMA. However, the allocation envisages a development focused on reuse of the existing (listed) buildings and avoids new land uses in the at risk areas.
- 6.8.3 Taken cumulatively, the Draft Plan will contribute to an overall increase in carbon emissions, both during construction and operation of individual development sites, and more generally in relation to economic productivity. The Draft Plan includes requirements for good quality design and the sustainable use of energy and natural resources (D5 and D6). Policy RE1 can also be expected to help reduce negative impacts by identifying the least constrained locations for future potential renewable energy proposals to be located. This is a criteria-based policy which does not allocate land for renewable energy proposals, but sets out the considerations which would need to be taken into account to make a site acceptable, including impacts on landscape, ecological, or heritage features or residential amenity. In conclusion, while overall carbon emissions in the borough can be expected to increase as a result of the Plan's implementation, leading to small-scale long-term negative effects in relation to climate change, the Plan also defines a spatial strategy for avoiding the resultant impacts and providing for an increased supply of renewable energy.

6.9 SA6: To Minimise Air, Water, Light and Noise Pollution

- 6.9.1 Air quality is generally good in the borough, however, there are still some concerns over nitrogen dioxide (NO₂) levels caused by road traffic. Two Air Quality Management Areas (AQMA) are in place, at Gosport Road and Portland Street in Fareham. The main source of air and noise pollution is the road network, particularly the M27, while light pollution is higher along the road network and urban areas. In addition, the surface waters (rivers and intertidal habitats), the SPZ at Wallington is the main ground water resource.
- 6.9.2 Many of the proposed policies are assessed as being neutral with regarding to air, water, noise or light pollution, which is a result of their seeking to manage the way in which development comes forward. However, the assessment findings predict negative effects against SA6 for all sites subject to a detailed assessment. These range from small scale impacts due to air, noise and/or light pollution at the local level, focused mainly on the construction phase but to a lesser extent including operational traffic movements, for sites including Newgate Lane South, Funtley Road (Fareham; north and south), Moraunt Drive (Portchester) and Daedalus.
- 6.9.3 Minor impacts are predicted for sites such as the Warsash Greenaway Lane cluster, Segensworth cluster, Warsash Maritime Academy, Pinks Hill (Fareham), and Standard Way (Wallington; ID20). Although these sites are not subject to significant sources of known pollution (e.g. AQMA, M27 or historic landfill) and are not within the SPZ, previous land uses indicate that ground contaminants may be present, and there is a potential impact pathway to sensitive nearby features (e.g. SPZ, SSSI, SAC, SPA or Ramsar) and hence water pollution during remediation/construction is a risk. This issue is also assessed in the accompanying Habitats Regulations Assessment.
- 6.9.4 Impacts of greater significance arise where a combination of factors could affect multiple sensitive receptors. For instance, the site at Downend Farm (Portchester) partly overlaps with the Down End Quarry historic landfill and localised soil contaminants are possible. It is adjacent to the M27 which will be a long term source of air and noise pollution for future residents. Standard Way (Wallington; ID324) is undeveloped and there are no known sources of land contamination, but its position within the SPZ presents a risk of groundwater pollution. In addition the adjacent (west) Wallington River provides a surface water pathway to Portsmouth Harbour SPA/Ramsar/SSSI, albeit over some distance (c.1.3km along the waterway), and hence water pollution during remediation/ construction is a risk. It is also adjacent to the M27 which will be a long term source of air and noise pollution for future residents.
- 6.9.5 However, while there is scope for increased water or air pollution in the short-term, mitigation measures are available (such as Construction Environmental Management Plans, noise attenuation and pollution prevention measures) and more neutral effects are predicted in the longer term. Impacts on residential amenity through light and noise pollution are considered to be counterbalanced by the Plan's environmental protection polices, in particular D2 (impact on living conditions).

6.10 SA7: To Conserve and Enhance Biodiversity

- 6.10.1 There is a range of internationally, nationally and locally designated nature conservation sites within and near to Fareham borough, together with six Biodiversity Opportunity Areas (BOA) or parts thereof, sites of importance for Brent goose and waders, and a rich diversity of priority habitats and species. Designated sites of particular note include Portsmouth Harbour Site of Special Scientific Interest (SSSI), Special Protection Area (SPA) and Ramsar site, Solent Maritime Special Area of Conservation (SAC) and Solent and Southampton Water SPA/Ramsar and their constituent SSSIs. Titchfield and the Western Wards support the greatest abundance of priority habitats, particularly grazing marsh and woodland respectively. The coastal parts of the borough (Portchester, Crofton, Titchfield and Western Wards) tend to have better access to, and be more constrained by, nature conservation designations particularly those of national or international importance. However, sites of local importance and fragments of ancient woodland are dotted throughout the borough, albeit with less frequency within the settlement boundaries.
- 6.10.2 Overall the majority of proposed policies are considered to have neutral or positive effects on Objective 7, either being unrelated or by contributing to their protection. Conversely many of the sites subject to a detailed assessment were predicted to result in negative effects, although often only at the local/site level. Allocations which were identified as host to features of biodiversity importance include the Warsash Greenaway Lane cluster (Lowland Deciduous Woodland Priority Habitat), Segensworth cluster (Ancient Woodland, Lowland Deciduous Woodland Priority Habitat and Sylvan Glade Site of Importance for Nature Conservation (SINC)), south of Funtley Road (partly overlaps (9%) with Great Beamond Coppice SINC / ancient woodland), both sites at Standard Way (ID20 and ID324) which are comprised of Coastal & Floodplain Grazing Marsh Priority Habitat, and the Daedalus allocations which form part of Brent goose /wader site F13 which is of uncertain importance.
- 6.10.3 Warsash Maritime Academy is perhaps the most constrained in this respect with Coastal & Floodplain Grazing Marsh Priority Habitat forming 30% of the site area. Solent & Southampton Water SPA/Ramsar/SSSI, Solent Maritime SAC, Lee-on-Solent to Itchen Estuary SSSI, Hook with Warsash LNR and two Important Brent Goose & Wader sites are all adjacent to the south and west. Directing development to the eastern part of the site and re-using existing buildings protects and buffers designated features, but moderate negative effects are nevertheless predicted, particularly during the construction phase.
- 6.10.4 Even where there are no known features of biodiversity importance, greenfield sites in particular could still lead to site-level impacts on protected or priority species such as amphibians, badger, bats, birds, hazel dormouse, or reptiles. Ecological surveys and assessment are recommended to establish which (if any) protected species may be using the sites and to design a suitable mitigation strategy, including for Brent goose and waders. Priority Habitats and others of greatest value should be retained, and mature hedgerows should be incorporated into development layouts. New habitats (e.g. tree and hedgerow planting, wildflower meadow and wetland associated with sustainable drainage measures) should be created via landscaping plans, both to reduce landscape & visual impacts, and to increase robustness of existing habitats.

6.10.5 Several sites are also being assessed through the HRA to establish whether they could adversely affect the integrity of SAC, SPA or Ramsar sites in and around the borough. Residential proposals will be required to contribute to the Solent Recreation Mitigation Partnership to prevent impacts to these sites, as stipulated by proposed policy NE3. In addition, policies NE2 (Biodiversity & Nature Conservation) and NE3 (Solent Special Protection Areas) which together aim to ensure that development proposals avoid or reduce negative effects, including for Brent Geese and waders, and contribute towards ecological enhancements. In conclusion, the Plan is predicted to lead to negative impacts to ecological receptors in the short to medium term, but many of these impacts are capable of being mitigated. Long-term effects are likely to be both positive and negative, and highly site-specific.

6.11 SA8: To Conserve and Manage Natural Resources

- 6.11.1 In addition to the Source Protection Zone at Wallington, many parts of the borough feature Best and Most Versatile agricultural land and/or safeguarded minerals deposits. The majority of policies and many individual sites are predicted to have broadly neutral outcomes in relation to natural resources, which is a reflection in part of the plan's focus on the existing defined settlement boundaries. Losses of BMV agricultural land have been minimised in this way. The effects of individual proposals are expected to be minimised by policies D5 and D6 regarding sustainable design and use of natural resources, but the extent to which this is successful will depend on how these policies are implemented in practice. Overall, the plan can be expected to result in small scale long-term negative effects via a general increase in the consumption of water and materials, however, it is considered to make a significant contribution to the best use of land.
- 6.11.2 Site-specific impacts were predicted for the Warsash Greenaway Lane and Segensworth clusters of greenfield sites, many of which are disused horticultural plots and so are naturally of high value with large areas of Grade 1 and 2 agricultural land. The Newgate Lane South cluster is of lower value but still contains approximately 60 Grade 3a BMV and a similar proportion of safeguarded minerals deposits. Warsash Maritime Academy, Portchester Downend, north and south of Funtley Road, Pinks Hill, both sites at Standard Way, and Daedalus all also contain BMV agricultural land, minerals deposits or both. It is recommended that soils within the built footprint of these developments should be removed prior to construction for re-use in landscaping and habitat creation elsewhere on site, and commercially viable mineral deposits should be extracted to prevent sterilisation.

6.12 SA9: To Strengthen the Local Economy and Provide Accessible Jobs

6.12.1 Between March 2006 and March 2013 the unemployment rate in Fareham has fluctuated but has remained between 3% and 5%. Overall it increased by 1.0% in this timeframe, significantly less than in the South East and England unemployment where rates increased by 2.1% and 2.8% respectively. Fareham's unemployment rate has been consistently lower than that of the regional and national scales. Gross Value Added per head of population is comparable to the national average at £24,568 (in south Hampshire) compared to £25,367 in England in 2014. In



Fareham the greatest proportion of people (18.3%) were working in professional occupations in 2011, which were also the most common in the South East and in England, but in Fareham there was a greater proportion of managers, directors and senior officials, and fewer process, plant and machine operatives and people in elementary occupations.

6.12.2 Significant short-, medium- and long-term beneficial effects are predicted with regard to strengthening the local economy. Overall the plan provides for 130,000m² employment floorspace, exceeding the PUSH target by 9%. Specific policies which contribute strongly to Objective 9 include the strategic site at Daedalus (Solent Enterprise Zone) and regeneration opportunities in Fareham Town Centre. More generally, SP5 directs new employment development to within defined urban settlement boundaries, which serves to preserve the undeveloped nature of the countryside as well as improve the accessibility of new jobs to existing centres, services and facilities. However, E4 enables new employment development to be brought forward on previously developed or when replacing or reusing existing buildings. A number of Development Management policies are also predicted to make a positive contribution to this objective, including D1 (High Quality Design), D5 (Energy and Water Efficiency) and D6 (Water Resources).

6.13 SA10: To Enhance the Vitality and Viability of Centres and Respect the Settlement Hierarchy

6.13.1 The Draft Plan is predicted to result in significant short-, medium- and long-term beneficial effects for the vitality and viability of centres, particularly as a result of the Fareham Town Centre regeneration opportunities and the plan's general approach to limiting development outside of defined settlement boundaries. No proposed allocations were considered to result in negative impacts by competing with existing centres, although those at Warsash Greenaway Lane and Newgate Lane South could slightly diminish the vitality of neighbouring areas through coalescence, thereby weakening local distinctiveness and sense of place.

6.14 SA11: To Create a Healthy and Safe Community

6.14.1 All five of the Spatial Planning Areas in Fareham borough have good provision of rights of way and cycle routes, both within urban areas, and linking to the countryside or coastal areas. Titchfield in particular benefits from the accessible riparian corridor along the River Meon, which links the village with Titchfield Haven and beyond to the coastal path. Similarly, the River Hamble provides a recreation and wildlife corridor along the south and west of the Western Wards, which also benefit from a good number of small areas of amenity open space dotted across the urban area, improving accessibility and visual amenity for residents and workers, as well as patches of woodland in the more peri-urban areas. Overall the Western Wards has a large surplus of both natural greenspace and amenity open space, though there is underprovision of both in the ward of Park Gate. Crofton, Fareham and Portchester have proportionally fewer yet generally larger areas of amenity open space, however Fareham West has a particular deficit of natural and amenity spaces.

- 6.14.2 The majority of proposed development sites are expected to make at least a minor contribution towards further this objective, whether as a result of providing for high quality housing, by promoting sustainable and active travel modes, or providing for open space, cultural, leisure or community facilities. Proposed policies CF1 to CF6 make specific contributions in this respect by promoting the development of new community, leisure and education facilities, resisting proposal which would damage the green infrastructure network, protecting existing public open spaces and public rights of way, and seeking to develop new sports facilities.
- 6.14.3 Of the site subject to detailed assessment, the Warsash Greenaway Lane, Segensworth, and Newgate Lane South clusters are expected to lead to significant positive effects because they include requirements for sports and play provision, areas of open space, and improved pedestrian/cycle access into and through the site. Positive effects are also likely for Warsash Maritime Academy because there is potential for the site to include care home, hotel or leisure uses, and additional open space would also be provided. The sites at Portchester Downend, south of Funtley Road, and Pinks Hill would all include new areas of open space on site or nearby. However, negative minor impacts are predicted for Moraunt Drive, Portchester, because development here would result in the partial loss of existing open space at Commodore Park. It is recommended that provision is made to maintain or improve access to the remaining part of Commodore Park for nearby residents.

6.15 Cumulative Effects Assessment

6.15.1 The results of the cumulative effects assessment are presented in Table 6.1. Overall greater positive than negative cumulative effects on the SA Objectives are predicted to result from the Draft Plan.

Objective	Proposals which combine to bring cumulative/synergistic effects	
-	Positive	Negative
1. To provide good quality and sustainable housing for all	SP1, SP2, SP4, SP7, H1 to H10 D1, D5, CF4, DA1	None
2. To conserve and enhance built and cultural heritage	SP1, SP2, SP4, H1, E2 D1, D3, NE1, NE5, DA1	SP2, SP4, H1, E2, NE5, DA1
3. To conserve and enhance the character of the landscape	SP1, SP2, SP4 to SP8, H1, D1, D3, CF4, NE1, NE2, NE5, DA1	SP2, H1, DA1
4. To promote accessibility and encourage travel by sustainable means	SP1 to SP5, SP7, H1, E2, R1, R4 D1, D4, CF1, CF4, CF6, NE5 I1, T1, T2, DA1	E2
5. To minimise carbon emissions and promote adaptation to climate change	SP1, SP2, H1, E2, D5, CF4, CF5 NE4, I1, T1, RE1, DA1	SP2, H1, E2, DA1

 Table 6.1: Cumulative, synergistic and indirect effects



Objective	Proposals which combine to brin	ng cumulative/synergistic effects
6. To minimise air, water, light and noise pollution	SP1, SP2, H1, E2 D1, D2, D6, CF4, I1, T1, DA1	SP2, H1, E2, I1, DA1
7. To conserve and enhance biodiversity	SP1, SP2, SP5 to SP7, H1, E2 CF4, CF5, NE1 to NE3, I1, DA1	SP2, H1, E2, DA1
8. To conserve and manage natural resources (water, land, minerals, agricultural land, materials)	SP1, SP4 to SP7, H1 D1, D4 to D6, CF4, CF5, I1, DA1	SP2, H1 E2, DA1
9. To strengthen the local economy and provide accessible jobs	SP1 to SP5, SP7, H1, H11, E1 to E5, R1, CF3, CF4, I1, T1, T2, RE1, DA1	None
10. To enhance the vitality and viability of centres and respect the settlement hierarchy	SP1 to SP5, SP7, H1, E1 to E4, R1 to R5, D1, D3, D4, CF1 to CF5, NE1, NE2, I1, T1, T2, DA1	None
11. To create a healthy and safe community	SP1, SP2, SP4, SP6, H1, H11, R1 D1, D2, CF1 to CF6, NE4, I1, T1, DA1	H1, DA1

This page is intentionally blank.

7 Mitigation and Monitoring

7.1 Summary of Mitigation

7.1.1 Table 7.1 summarises the range of mitigation measures proposed through the SA process to date. Many of these measures are recommended against proposals which are predicted to have positive effects, and are therefore intended to help maximise the positive sustainability effects of implementing the policy or proposal. The mitigation measures are derived from the Detailed Assessment Matrices presented at Appendix K.

Objective	Recommended mitigation		
1. To provide good quality and sustainable housing for all	No significant negative effects predicted.		
2. To conserve and enhance built and cultural heritage	It should be possible to reduce negative effects via high quality designs which respond to and enhance the setting of historical features, and through structural landscaping. Heritage Statements should be prepared for schemes with potentially significant constraints and, where evidence points to potential presence of notable features, mitigation will be required (e.g. recording of special interest features, investigative trenching, watching brief, recovery & interpretation of remains).		
3. To conserve and enhance the character of the landscape			

Table 7.1: Summary of proposed mitigation

Objective	Recommended mitigation		
	 contours through cut & fill operations Maintain/enhance the function/quality of the existing GI network, taking opportunities to strengthen and extend access and habitat links 		
4. To promote accessibility and encourage travel by sustainable means	Sustainable transport measures should be maximised (e.g. onsite cycle facilities, strengthened links to public transport). Travel Plans would help to increase use of sustainable modes and could focus on enhancing pedestrian/cycle access to railway stations, Fareham-Gosport BRT or bus routes to reduce reliance on the car transport.		
5. To minimise carbon emissions and promote adaptation to climate change	District heating type initiatives could be particularly suitable for larger cluster sites. Designs should consider use of renewable energy (e.g. solar thermal/PV, micro wind, ground source heat, CHP etc.) and provide electric vehicle charging points. Areas of tree cover (carbon sink, urban cooling) should be retained / re-provided. Sustainable drainage measures will be required to demonstrate how surface water run-off will be attenuated to avoid increasing flood risk on site or in surrounding area, but without resulting in impacts to groundwater quality within the SPZ. For Warsash Maritime Academy, development layout should be directed away from the parts of the site subject to coastal erosion and flood risk.		
6. To minimise air, water, light and noise pollution	Following site investigation, design of remediation strategy should include a CEMP to manage risk of mobilised contaminants entering surface or ground waters, and to reduce noise impacts. Sustainable transport measures should be incorporated as per the recommendations for SA4. For sites close to the motorway, noise and pollution attenuation measures will be required to protect future occupants from the effects of the M27. For sites within the SPZ, specific pollution prevention measures will be required to avoid impacts to ground water resources.		
7. To conserve and enhance biodiversity	Ecological surveys and assessment will be required to establish which (if any) protected species may be using a site and to design a suitable mitigation strategy. Loss of Priority Habitats should be avoided, and elsewhere habitats of greatest interest should be retained, e.g. woodland, hedgerows and mature/veteran trees should be incorporated into development layout. New habitats (e.g. tree and hedgerow planting, wildflower meadow and wetland associated with sustainable drainage measures) should be created via landscaping plans, both to reduce landscape & visual impacts, and to increase robustness of existing habitats. For land south of Funtley Road, Fareham, SINC and ancient woodland habitats within the site should be retained and buffered from the impacts of development, both during construction and operation.		
8. To conserve and manage natural resources (water, land, minerals,	Soils within built footprint could be removed prior to development for re-use in landscaping and habitat creation elsewhere on site. Commercially viable mineral deposits should be extracted to prevent sterilisation. Waste materials produced during demolition and groundworks should be re-used on site wherever possible, or re-processed off site for future use in aggregates.		

Objective	Recommended mitigation
agricultural land, materials)	Designs should incorporate adequate storage space for recycling, and consider providing communal composting facilities. Small scale community orchards or allotments could be considered for sites with sufficient space.
9. To strengthen the local economy and provide accessible jobs	Opportunities to provide work-based training during construction should be explored; provision for live/work units may be suitable.
10. To enhance the vitality and viability of centres and respect the settlement hierarchy	No significant negative effects predicted.
11. To create a healthy and safe community	For sites with limited accessibility to open space, opportunities should be explored to provide new open spaces or improve access to existing areas. On larger sites, if space permits a fitness trail or outdoor gym facilities could be provided as part of the open space proposals. For Moraunt Drive, Portchester, provision should be made to maintain or improve access to the remaining part of Commodore Park for nearby residents.

7.2 Requirements for Monitoring

- 7.2.1 The SEA Directive states that "Member States shall monitor the significant environmental effects of the implementation of plans and programmes in order, inter alia, to identify at an early stage unforeseen adverse effects, and to be able to undertake appropriate remedial action" (Article 10.1). In addition, the Environmental Report (or Sustainability Report) should provide "... a description of the measures envisaged concerning monitoring" (Annex I (i)).
- 7.2.2 The SA monitoring framework should be targeted towards the aspects of the environmental, social and economic baseline which are assessed as likely to be significantly affected during implementation of the plan. Ideally SA monitoring proposals should be aligned with or incorporated within monitoring that is scheduled for the plan itself, both to avoid duplication and ensure that appropriate remedial action can be taken.
- 7.2.3 Monitoring is particularly useful in helping to answer the following questions:
 - Were the assessment's predictions of sustainability effects accurate?
 - Is the plan contributing to the achievement of desired sustainability objectives?
 - Are mitigation measures performing as well as expected?
 - Are there any unforeseen adverse effects? Are these within acceptable limits, or is remedial action required?

7.3 Monitoring Framework

- 7.3.1 Table 7.2 presents preliminary proposals for a programme of monitoring to measure the plan's performance in relation to the SA Objectives against which significant effects were identified, and seeks to monitor where uncertainties relating to the appraisal findings arose.
- 7.3.2 The monitoring framework is, at this stage, preliminary and may evolve in response to the results of consultation or changes to the plan. The final monitoring framework will be included in the Post Adoption Statement. Respondents to consultation on the Sustainability Report are invited to suggest any further indicators that they consider are necessary or suitable for inclusion in the monitoring framework.

Table 7.2: Proposed monitoring framework

SA Objective	Parameter	Cycle	Action (trigger)
1. To provide good quality and sustainable housing for all	Net additional dwellings completed between 2016 and 2036 (target = 11,300)	Every year	Consider introduction of stronger policies; Work with partners to improve rate of delivery (if delivery falls behind trajectory)
	Sites to deliver a mix of house types and sizes in line with that recommended by the most recent housing market assessment – mix to be assessed against completion and the 5yr supply (% by type) and plan period (total number)	Every year	Refuse new or refreshed permissions for oversupplied types (if completions / projections show oversupply of one or more types); Encourage developers to meet required mix (where there is an undersupply)
	30% on site affordable housing provision (20% in Fareham TC) for all sites exceeding 10 dwellings	Every year	Refuse permission for schemes yielding <20% (when the number of schemes within the 5yr supply failing target exceeds 10%)
	Affordable element to deliver a mix of house types and sizes in line with that recommended by the most recent housing market assessment – mix to be assessed against the 5yr supply (% by type) and plan period (total number)	Every year	Refuse oversupplied types within proposals (if completions / projections show oversupply of one or more types); Encourage developers to meet required mix (where there is an undersupply)
2. To conserve and enhance built and cultural heritage	Change in number/proportion of heritage assets on the at- risk register	Every two years	Case-specific
3. To conserve and enhance the character	Number & area of planning permissions in areas of high or	Every two	Consider introduction of



SA Objective	Parameter	Cycle	Action (trigger)	
of the landscape	moderate landscape sensitivity (LDA categories A or B)	years	stronger policies	
4. To promote accessibility and encourage travel by sustainable means	Density of housing in Fareham Town Centre to be at least 75 dwellings per hectare	Every two years	Consider introduction of stronger policies	
	Length of new cycle routes adopted	Every two years	Consider introduction of stronger policies	
5. To minimise carbon emissions and promote adaptation to climate change	No. dwellings / amount of non-resi floorspace designed with district heating	Every five years	Consider introduction of stronger policies	
	Kilowatt-hours of renewable energy designed for use within development	Every year	Consider introduction of stronger policies	
	No. proposals not accompanied by SuDS	Every two years	Consider introduction of stronger policies	
	No. dwellings permitted within FZ2/3	Every year	Consider introduction of stronger policies (>0 dwellings)	
6. To minimise air, water, light and noise pollution	No. proposals within AQMA or within 100m of M27 / other significant air pollution source	Every year	Consider introduction of stronger policies	
	No. proposals within SPZ1/2 not accompanied by CEMP	Every two years	Consider introduction of stronger policies	
7. To conserve and enhance biodiversity	Changes to the total area of locally designated sites (e.g. SINC)	Every two years	Identify opportunities for habitat management / creation (>5% loss of total area)	
	Change to the total area of Priority Habitat	Every two years	Identify opportunities for habitat management / creation (>5% loss of total area)	
8. To conserve and manage natural resources (water, land, minerals, agricultural	Area of ALC Grade 3a or above sterilised by development	Every year	Consider introduction of stronger policies to protect remaining land (>10% loss of total area)	
land, materials)	Amount (tonnes) of soil reused within strategic allocations	Every five years	Consider introduction of stronger policies to protect remaining land	
	Area of safeguarded minerals deposits sterilised by development	Every year	Consider introduction of stronger policies to protect remaining land (>10% loss of total area)	
	Number/proportion of major developments (10+ units) submitted with Site Waste Management Plans to be at	Every five years	Consider introduction of stronger policies	

SA Objective	Parameter	Cycle	Action (trigger)
	least 100%		
9. To strengthen the local economy and provide accessible jobs	Level of out-commuting in relation to (2011) baseline figure of 53%	Every two years	Consider policy realignment to promote employment development suitable for to resident population
10. To enhance the vitality and viability of centres and respect the settlement hierarchy	Buoyancy of Primary / Secondary Shopping Frontages: footfall, viability, vacancy	Every two years	Work with relevant operators to understand and address reasons for decline
11. To create a healthy and safe community	Area of public open space lost to development	Every year	Consider introduction of stronger policies to protect remaining land (>10% loss of total area)

8 Summary and Consultation Arrangements

8.1 Summary and Next Steps

- 8.1.1 The Sustainability Report presents the findings of a combined Sustainability Appraisal and Strategic Environmental Assessment for the Fareham Borough Local Plan 2036.
- 8.1.2 The report accompanies the Draft Plan published for consultation under Regulation 18 of the 2012 Regulations, forming part of the evidence base upon which the plan is based, and incorporates the Environmental Report which is required in accordance with the 2004 SEA Regulations. It includes an assessment of the reasonable alternatives which were considered during preparation of the plan, and makes recommendations for mitigating and monitoring its significant effects.
- 8.1.3 Overall, significant long-term positive sustainability effects are predicted to result from the Local Plan, particularly in relation to provision of housing, accessible travel, economy and jobs, and the vitality and viability of centres. Nevertheless, significant negative or mixed effects are also predicted, especially in relation to biodiversity, air, soil and water resources, heritage assets, landscape character, and natural resources, although many of these impacts have been minimise through the development strategy and are capable of being mitigated.
- 8.1.4 Following publication of the Draft Plan, and its Sustainability Report and evidence base, representations will be analysed by the Council and the SA team. Modifications to both the Local Plan and its Sustainability Appraisal may be made in response to consultation, and any significant changes to the plan will be subject to additional appraisal. Further public consultation is scheduled for the Publication Local Plan and its Sustainability Report prior to an Examination in Public.
- 8.1.5 SEA Regulations 16.3c)(iii) and 16.4 require that a 'statement' be made available to accompany the plan, as soon as possible after the adoption of the plan or programme. The purpose of the Post Adoption Statement is to outline how the SA process has informed and influenced the development planning process and demonstrate how consultation on the SA was taken into account. The statement will contain the following information:
 - The reasons for choosing the plan as adopted in the light of other reasonable alternatives dealt with;
 - How environmental considerations were integrated into the plan;
 - How consultation responses were taken into account; and
 - Measures that are to be taken to monitor the significant effects of the plan.

8.2 Consultation Arrangements

8.2.1 The Sustainability Report is being made available for consultation as part of the Draft Plan consultation in autumn 2017 and can be viewed at:

http://www.fareham.gov.uk/planning/farehamlocalplanreview.aspx

8.2.2 Alternatively hard copies can be viewed at:

Planning Strategy and Regeneration Fareham Borough Council Civic Offices, Civic Way, Fareham, Hampshire PO16 7AZ

8.2.3 Responses to this consultation exercise should be sent to:

Planning Strategy and Regeneration Fareham Borough Council Civic Offices, Civic Way, Fareham, Hampshire PO16 7AZ planningpolicy@fareham.gov.uk



References and Bibliography

Department for Communities and Local Government (DCLG; 2012): National Planning Policy Framework.

European Council (1992): Council Directive 92/43/EEC on the conservation of natural habitats and of wild fauna and flora.

European Council (2001): Council Directive 2001/42/EC on environmental assessment of plans and programmes.

European Council (2009): Council Directive 2009/147/EC on the conservation of wild birds.

GL Hearn (2014): South Hampshire Strategic Housing Market Assessment. Report to the Partnership for Urban South Hampshire, January 2014.

GL Hearn (2016): *Objectively Assessed Housing Need Update*. Report to the Partnership for Urban South Hampshire, April 2016.

HM Government (2005): Securing the Future: The UK Sustainable Development Strategy.

LDA Design (2017): Fareham Landscape Assessment.

Office of the Deputy Prime Minister (ODPM; 2005a): A Practical Guide to the SEA Directive.

ODPM (2005b): Government Circular: Biodiversity and Geological Conservation – Statutory Obligations and their Impact within the Planning System.

Partnership for Urban South Hampshire (PUSH; 2016): Spatial Position Statement.

United Nations Educational, Scientific and Cultural Organisation (UNESCO, 1971): Convention on Wetlands of International Importance especially as Waterfowl Habitat. (Ramsar (Iran), 2 February 1971, UN Treaty Series No. 14583).



This page is intentionally blank.

Appendix A: Annex 1 of the SEA Directive

Directive 2001/42/EC of the European Parliament and of the Council on the Assessment of the Effects of Certain Plans and Programmes on the Environment

Requirement Location in this SEA 1. An outline of the contents and main objectives of the plan or Sections 1.2, 3.3 and 4.1 programme, and of its relationship with other relevant plans and programmes. 2. The relevant aspects of the current state of the environment and the Appendix D likely evolution thereof without implementation of the plan or programme. 3. The environmental characteristics of areas likely to be significantly Appendix D affected. Appendix D 4. Any existing environmental problems which are relevant to the plan or programme including, in particular, those relating to any areas of a particular environmental importance, such as areas designated pursuant to Council Directive 79/409/EEC on the conservation of wild birds and the Council Directive 92/43/EEC on the conservation of habitats and species. 5. The environmental protection objectives, established at international, Appendix C Community or Member State level, which are relevant to the plan or programme and the way those objectives and any environmental considerations have been taken into account during its preparation. 6. The likely significant effects on the environment, including short, medium Chapters 5 and 6, and and long-term effects, permanent and temporary effects, positive and Appendices F, H, I, J negative effects, and secondary, cumulative and synergistic effects, on and K issues such as biodiversity, population, human health, flora, fauna, soil, water, air, climatic factors, material assets, cultural heritage including architectural and archaeological heritage, landscape and the interrelationship between these factors. 7. The measures envisaged to prevent, reduce and as fully as possible offset Chapter 7, and any significant adverse effects on the environment of implementing the Appendix K plan or programme. Chapter 4 and Appendix 8. An outline of the reasons for selecting the alternatives dealt with, and a description of how the assessment was undertaken including any difficulties G (such as technical deficiencies or lack of know-how) encountered in compiling the required information. 9. A description of the measures envisaged concerning monitoring in Chapter 7 accordance with regulation 17. 10. A non-technical summary of the information provided under paragraphs Non Technical Summary 1 to 9.

Annex 1: Information for Environmental Reports (referred to in Article 5(1))



This page is intentionally blank.



Appendix B: Consultation Analysis

Please see following pages.



Analysis of Consultation Responses								
Sustainability Appraisal / Strategic Environmental Assessment of the Fareham Local Plan Review								
rganisation	Date	Comment ID	Para	Comments	Document	Summary of reaction, if any needed		
atural England	Mar-16	1	Biodiversity and Geodiversity	The Scoping Report has not clearly identified the key strategic issues that could threaten the integrity of the European wildlife sites: recreational disturbance, deteriorating water and air quality. A more comprehensive review of the vulnerabilities of these sites is available in the Site Improvement Plans and Fareham can also review the Designated Site System for threats and adverse conditions for the underpinning SSSI units. Further information on the issue of recreational disturbance is available from the Solent Recreation and Mitigation Partnership. Deteriorating water quality/eutrophication of the SPAs and SACs is also a particular threat in the Solent, as highlighted in the Environment Agency/Natural England's recent letter to Partnership for Urban South Hampshire (see annex 1). We are aware that PUSH is about to commission an update of the 2008 Integrated Water Management Strategy to linvestigate this issue and potential mitigation options further.	Scoping report	Noted; these issues will be addressed in the HR		
		2	Landscape	Investigate this issue and potential initigation options further. Natural England has recently produced National Character Areas (NCA) which provide environmental evidence and information about places. This may be of use to Fareham. NCAs divide England into 159 distinct natural areas. Each is defined by a unique combination of landscape, biodiversity, geodiversity, history, and cultural and economic activity. Their boundaries follow natural lines in the landscape rather than administrative boundaries. Development in the setting of the South Downs National Park (SDNP) could also impact the "special qualities" (e.g. tranquil and unspoilt places) of the National Park, not just the views. The key issues should therefore refer to the potential effects on the SDNP's landscape character as well as views.	Scoping report	Baseline updated.		
		3	Soils & agricultural land	The Agricultural Land Classification (ALC) evidence that has been used in this Scoping Report is the Provisional Dataset. The Provisional ALC dataset, is a broad-brush strategic scale dataset published at 1:250,000 scale. This dataset predates the subdivision of Grade 3 land so does not show sub grades 3a and 3b which is needed to indicate whether the land is Best and Most Versatile (BMV) (i.e. Grades 1, 2 and 3a); the stated accuracy is to the nearest 80ha so it is not considered suitable for detailed site specific decision making. More detailed site specific surveys enable a more definitive classification including the subdivision of Grade 3 land; consequently it is feasible that the results of more detailed surveys may be different from the broad-brush provisional map. The provisional dataset is not an appropriate dataset for the Local Planning Authorities (LPAs) to use to make site specific decisions for their Local Plans. It is worth including reference here that LPAs, as part of their Local Plan process, should prioritise the use of lower quality land (i.e. non BMV) in preference of that of higher quality (grade 1, 2 and 3a) in line with para 112 of the NPPF. Fareham should ensure that they have sufficient detailed information to apply the requirements of the NPPF at the beginning of the local plan process in order to provide the necessary evidence to underpin the Local Plan. Local Plan decision making should begin only after sufficient reliable site specific ALC evidence has been gathered. Where no reliable information is available, it would be reasonable to expect that developers should commission a new ALC survey for any sites they wished to put forward for consideration in the Local Plan.		Noted; this is acknowledged in the baseline section on soils. Flagged to FBC. Added to Key Issues.		
		4	GIS & other baseline data	 We would like to share the following GIS datasets which should assist Fareham with the evidence a base: □ SSSI Impact Risk Zones. N.B. These risk zones are not adequate for understanding the risks associated with excess nitrogen. We have attached a map of the water quality priority areas (Annex 2), which shows that nearly the entire catchment for the Solent is within a risk zone for nitrogen. □ Marine Conservation Advice: Portsmouth Harbour SPA: Supplementary advice on conserving and restoring features was published in December 2015. o For information - consultation on the draft Marine Conservation Advice for Solent Maritime SAC is due in May 2016 □ SSSI Condition Assessments: GIS data available SSSI Units and Designated Site System. The SSSI Condition Assessments are updated periodically and are subject to change. N.B We have recently agreed new water quality targets for the transitional water (Estuary) or coastal water (TRAC) SSSIs, and we also have new biological and nitrogen modelling information. This new information is likely, in some cases, to change the conclusion of the condition assessment. □ Catchment Data Explorer. EA's latest publically available assessment of water bodies in South East. □ Other datasets are available on Magic	Scoping report	Noted with thanks; we are already aware of the data sources.		
		5	SEA Framework	We are broadly satisfied that the objectives and indicators cover our key interests, however we would advise the use of a green infrastructure standard as an indicator, such as Natural England's Accessible Natural Greenspace Standard (ANGSt).	Scoping report	Added to SEA Framework.		

				Analysis of Consultation Responses		
			S	Sustainability Appraisal / Strategic Environmental Assessment of the Fareham Local Plan Review		
Organisation	Date	Comment ID	Para	Comments	Document	Summary of reaction, if any needed
Hampshire and Isle of Wight Wildlife Trust	Mar-16	6	6.1	Plan should seek to establish the creation and maintenance of functioning ecological networks to protect and enhance Soc local biodiversity. There is little evidence that ecological network mapping is currently occurring in local plan policies despite NPPF policy requirements. Concerned that ecological networks will not be appropriately considered despite statements such as those in section 6.1.	coping report	Raised for consideration by FBC.
		7	Chapter 17	We would wish to see that consideration had been given to achievement of objectives under the WFD, namely, that developments and their associated infrastructure: will not have an impact upon waterbodies such that they prevent achievement of 'good' status, (comprising good chemical status and good ecological status or, in the case of Highly Modified waterbodies, do not prevent their achievement of good potential); will not cause a deterioration in status; and will not prevent the achievement of Protected Area objectives for the European Protected Sites incorporating or depending upon those waterbodies. These three objectives (Good Status, No Deterioration and Protected Area Objectives) are all requirements of the WFD.	coping report	Added to Key Issues and SEA Framework.
Environment Agency	Mar-16	8	General	The Scoping report addresses most of the key sustainability issues that we would want to see covered however the issues around flood risk needs to be developed further.	coping report	Noted.
		9	Biodiversity and Geodiversity	There is little or no mention for the need to protect and improve the water quality of the boroughs water bodies including the Hamble Estuary (Part of Southampton water) to West and Portsmouth Harbour in East, and main rivers are Meon and Wallington Below Southwick. Protection and improvement is needed to support the biodiversity interests for these habitats and we would not want to see new development impacting on the quality of the water environment within the borough. You have mentioned enhancement of green infrastructure network but there is no reference to protecting and enhancing blue infrastructure within the borough and the benefits that access to river corridors and the coast can have for both wildlife, and local communities in terms of health and wellbeing. We would welcome a map that shows the connectivity of main rivers and corridors across the borough as well as the coastal waters highlighting their significance in terms of wildlife/biodiversity value and enhancement opportunities.	coping report	Water quality is addressed in chapter 17; comments added to Key Issues in chapter 17. Blue infrastructure comment added to Key Issue in chapter 6. Mapping suggestion raised for consideration by FBC.
		10	Green Infrastructure and Ecosystem Services		coping report	Added to chapter 9.
		11	Climate Change	 7.1.2 Sustainable Urban Drainage systems are now referred to as 'sustainable drainage systems'. 7.5 Mitigating and adapting to climate change are cross cutting over many of the Sustainability Appraisal objectives. In the first instance you should seek to mitigate against the effects of climate change and there is no mention of mitigation measures within your report. After seeking to mitigate against climate change then you then you should seek to adapt through measures you have stipulated. 7.6.1 There should be a clear distinction between the various sources of flooding within the borough this includes, coastal flooding (sea level rise and wave overtopping), fluvial flooding (river flooding) and surface water (rainfall) all of which need to be considered and addressed in different ways. 	coping report	Amended. Paras 7.1.1 and 7.8 discuss mitigation. Section 17.5 discusses flood risk.
		12	Green Infrastructure and Ecosystem Services		coping report	Added to chapter 9.

				Analysis of Consultation Responses		
			S	Sustainability Appraisal / Strategic Environmental Assessment of the Fareham Local Plan Review		
Organisation	Date	Comment ID) Para	Comments Docu	cument	Summary of reaction, if any needed
		13	Water	17.3.3 The River Hamble only has water available for licensing at the bottom of the catchment not at the top, this should be made clear. Scop 17.3.5 There will need to be careful consideration given to the management of surface water in designated source protection zone 1 and 1 C. We would not want to see certain types of development activities and/or surface water management methods such as deep borehole soakaways used in these source protection zones due to the sensitive nature of the environment and the potential environmental impacts associated with them. Scop	ping report	Amended. Amendment added to Key Issues.
		14	Water	17.4.1 The 2009 South East River Basin Management plan has now been superseded by the 2015 South East River Basin Management Plan. The 2015 plan should be used to inform you SA report which can be found at https://www.gov.uk/government/collections/river-basin-management-plans-2015. For the most up to date data and information on the Water Framework Directive status on water bodies within your borough we would encourage you to sign up to the Data Share service, registering as a WFD Co-deliverer to access data on local water bodies: http://www.geostore.com/environment-agency/	ping report	Amended.
		15	Water	17.5.1 The Partnership for Urban South Hampshire (PUSH) Strategic Flood Risk Assessment (SFRA) is in the process of been updated and is due to be signed off very soon. I would encourage you to use the revised SFRA to inform you SA scoping report otherwise it will be out of date within months. The Environment Agency has updated its guidance on how climate change could affect flood risk to new development - 'Flood risk assessments: climate change allowances'. This was published on gov.uk on 19th February. It has been timate change allowances'. This was published on gov.uk on 19th February. It has been timate change allowances'. We will update the advice should new scientific evidence become available scientific evidence to help ensure new housing and other developments remain safe and resilient to flooding, without increasing flood risk elsewhere. We will update the advice should new scientific evidence become available through future work, such as the National Resilience Review, the next Climate Change Risk Assessment and the next UK climate projections. The main changes are to the peak river flow allowances. They are provided for each river basin district rather than a single national allowance. A range of allowances for the upper end of the range are significantly higher than the previous single national allowance. The allowances. Rather than a single allowance, a range of allowances is provided. The allowance at the upper end of the range is slightly higher than the current single allowance. As previously, the allowance are provided at a national scale.	ping report	
		16	Water	previously the borough is subject to coastal and fluvial flooding. The Flood Risk Management hierarchy should be used in conjunction with the Sequential Test and sequential approach to ensure that no new development is located within inappropriate areas and in turn increase flood risk to both people and property on and off site. The presence of source protection zones north of Fareham will require the close management of both development activities and management and disposal of surface water runoff. Reference to the 'no deterioration' policy set out within the Water Framework Directive should be made when discussing water quality.	ping report	Amended.
		17	Data sources	You may find the following general sources of information and baseline data useful: Scop - Cross-boundary planning for water quality Water company business plans - Water company business plans - - Water company catchment drainage strategies and plans - - Flood hazard maps - - Flood risk management plans - - Shoreline management plans - - Catchment flood management plans - - Preliminary flood risk appraisals - - Groundwater protection: principles and practice (GP3) -	ping report	Noted with thanks; we are already aware of thes data sources.
listoric England	Mar-16	18	1.3	We note that there is no mention of the historic environment interest of the Borough in sub-section 1.3. We consider that there should be a reference to the 432 listed buildings, 13 conservation areas, five scheduled monuments and one protected wreck within the Borough. Particular mention could be made of the grade I listed and scheduled monument of Portchester Castle, the scheduled monuments of Titchfield Abbey and the WWI heavy anti-aircraft gunsite at Monument Farm and the wreck of the Grace Dieu as particular heritage features of the Borough.	ping report	Amended.

				Analysis of Consultation Responses		
				Sustainability Appraisal / Strategic Environmental Assessment of the Fareham Local Plan Reviev	v	
ganisation	Date	Comment I		Comments	Document	Summary of reaction, if any needed
5		19	2.3.2	Non-designated heritage assets should also be considered, particularly non-scheduled archaeological remains that are		Noted.
			-	demonstrably of the same importance as scheduled monuments.	5	
		20	Table 3.1.	Welcome receptor themes for the historic environment	Scoping report	Noted.
		21	Chapter 11	We welcome paragraphs 11.2.1 and 11.2.2, although Fort Nelson lies just outside the Borough. In paragraph 11.3.4, the	Scoping report	Amended.
				National Heritage List for England has 432 listed building entries, although some of these are for more than one		
				building. In paragraph 11.3.6 it would be helpful to indicate how many of the 13 Conservation Areas have up-to-date		
				Character Appraisals and Management Plans.		
		22	11.3.7	Does the District Council have an up-to-date and comprehensive "local list" ? If not, then this should be identified as a		Flagged to FBC.
				gap in the baseline knowledge. Reference could be made to the Hampshire Historic Landscape Character Assessment		
				We welcome paragraph 11.4.1.		
		23	11.4.1	We welcome this paragraph.	Scoping report	
		24	11.5.1	Has the Council undertaken a survey of its grade II buildings to identify whether any of those are at risk? If not, this	Scoping report	Flagged to FBC.
				should be identified as a gap in the baseline knowledge (we consider that the historic environment baseline should describe the current and future likely state of the historic environment and be both quantitative and qualitative). What		
				are the trends in the condition of the historic environment?		
		25	11.8.1	We welcome the key issues identified in paragraph 11.8.1 in principle, although for the second bullet point it should be	Scoping report	Amended
		25	11.0.1	recognised that development within the setting of heritage asset can have a direct effect on its significance (see	scoping report	Amenaea.
				paragraph 132 of the National Planning Policy Framework). We also consider heritage at risk to be a key issue –		
				development may provide an opportunity to secure the removal of a heritage asset from the Heritage at Risk Register		
				for positive reasons.		
		26	Appendix III	We suggest that Conservation Area Management Plans be added to the list of Plans, Policies and Programmes for the	Scoping report	Noted.
				historic environment. The National Planning Policy Framework also requires local plans to include strategic policies for	1 3 1	
				the conservation and enhancement of the historic environment, to contain a clear strategy for enhancing the built and		
				historic environment and to identify land where development would be inappropriate, for instance because of its		
				historical significance.		
		27	Appendix IV		Scoping report	SEA Framework amended.
				would suggest that Q2a be "Conserve and enhance archaeological features" and Q2b be "Conserve and enhance		Indicators will be added in the monitoring
	buildings". If Q2a relates to archaeological remains, this would cover the Protected Wreck of the Grace Dieu, but if	F	framework (Environmental Report/Statemen			
				Q2b is limited to buildings and structures and Q2c relates only to the setting of heritage assets, there needs to be a		
				separate question or questions for other heritage assets i.e. "Conserve and enhance the special interest, character and		
				appearance of conservation areas ?" and "Conserve and enhance historic, including designed, landscapes ?"		
				In our experience, the Scoping Report also normally sets out indicators. We would suggest, as a minimum, that the indicators include:		
				% of Conservation Areas in Fareham Borough with an up-to-date character appraisal (and management plan); and		
				 the number and proportion of heritage assets at risk. 		
				The Historic England advice on SEAs, SAs and the historic environment suggests other possible indicators:		
				the number of locally listed heritage assets		
				the number of major development projects that enhance the significance of heritage assets or historic landscape		
				character:		
				• the number of major development projects that detract from the significance of heritage assets or historic landscape		
				character; and		
				• the percentage of planning applications where archaeological mitigation strategies were developed and		
				implemented.		
npshire County	Mar-16	28	4.2.4	Given that the County Council has recently published an updated County-wide cycle strategy the County Council	Scoping report	Flagged to FBC.
uncil (Highways)				would like to see a refresh of the Fareham cycle strategy which is now 11 years old, and its plan period expired by 5		
				years. This should not be considered up to date evidence in the context of any future review of the local plan. The new		
				County-wide strategy can be found at the link below.		
				http://www3.hants.gov.uk/transport-schemes-index/cycling-strategy.htm		
		29	Figure 4.5	The County Council considers that the possible layout for Jn10 used for the SRTM , and illustrated in WSP drawing in	Scoping report	Noted; change plan for subsequent reporting
				fig 4.5 should not have been published at this stage. The appropriate layout to be published should be that in the		outputs. [The included plan has already be
				Welborne plan as that is already in the public domain.		published as part of the SA/SEA/HRA for the
	1				1	Welborne Plan.]

Sustainability Appraisal / Strategic Environmental Assessment of the Fareham Local Plan Review						
ganisation	Date	Comment ID	Para	Comments	Document	Summary of reaction, if any needed
		30	4.6	The wording of the 4th bullet point under paragraph 4.6.1 should be changed as set out below to more accurately reflect the impacts of the proposed junction improvement. Existing: • Changing junction 10 of the M27 to an 'all-moves' interchange, thereby reducing traffic flows using the A27 Eastern Way but increasing traffic on the A32 Wickham Road towards Fareham town centre; Change to: • Changing junction 10 of the M27 to an 'all-moves' interchange which will provide direct access to the M27 from the planned new development but will also help improve access to the M27 for Fareham residents south of the Motorway taking pressure of adjacent junctions 9 & 11.	Scoping report	Amended.
		31	4.7	 The wording of the 1st and 2nd bullet points under paragraph 4.7.1 should be changed as set out below in order to more accurately reflect the nature and impact of measures likely to be undertaken to address the problems identified. Existing: Many key roads and junctions in the wider area suffer from severe congestion and long journey times. This also affects the quality of public transport provision. The scale of development proposed, together with anticipated growth in the demand for travel from existing communities within the sub-region, will place further demand on already stretched transport networks. In this context demand management measures will be required to limit the effects of growth in the area. Change to: Many key roads and junctions in the wider area experience congestion and delay, particularly during peak periods. This also affects the quality of public transport provision. The scale of development proposed, together with anticipated growth in the area. Change to: Many key roads and junctions in the wider area experience congestion and delay, particularly during peak periods. This also affects the quality of public transport provision. The scale of development proposed, together with anticipated growth in the demand for travel from existing communities within the sub-region, will place further demand on already stretched transport networks. Traffic management measures will be required to ensure that the existing network is used effectively. In terms of the final bullet point under this paragraph, as a minor comment, there is a missing word after "A new borough wide transport is currently being commissioned" 	Scoping report	Amended.
		32	Chapter 5	Also, as minor comments, in Chapter 5 - Air Quality, in paragraph 5.1.2, 1st line, the word should be "Development" not "developed". In paragraph 5.3.3 there should be a reference to the A32 alongside the M27 motorway and the A27 as follows: 5.3.3 - "in particular from the M27 Motorway, the A32 and the A27"		Amended.

Appendix C: Policy, Plan & Programme Review

Please see following pages.



This page is intentionally blank.

Contents

Accessibility and Transport	1
Air Quality	4
Biodiversity and Geodiversity	5
Climate Change	16
Economic Factors	20
Green Infrastructure and Ecosystems Services	22
Health	24
Historic Environment	26
Housing	29
Landscape	32
Material Assets (including energy and waste)	33
Population and Quality of Life	38
Soil	43
Water	45

Policy / Plan / Programme	Main environmental / socio-economic objectives	How the PPP affects, or is affected by the Fareham LPR
ACCESSIBILITY AND TRANSPOR	रा	
Department for Transport : Creating Growth, Cutting Carbon; Making Sustainable Local Transport Happen (January 2011)	The recent White Paper seeks to develop a "transport system that is an engine for economic growth, but one that is also greener and safer and improves quality of life in our communities". The White Paper's stated priority for local transport is as follows: "Encourage sustainable local travel and economic growth by making public transport and cycling and walking more attractive and effective, promoting lower carbon transport and tackling local road congestion."	The DPD should seek to support the White Paper through maximising accessibility to services and facilities by supporting an integrated approach to planning and transport infrastructure. Provision should be made for high quality public transport connections, and walking and cycling networks. Services and facilities should be located in good proximity to residential areas and sustainable transport links. Likewise employment areas should be located in areas with good accessibility to public transport and walking cycling networks.
2010 to 2015 government policy: local transport (May 2015)	This paper targets the fact that 55% of car journeys are under 5 miles and how other means of transport could be used instead, e.g. Walking, public transport or bike. It highlights that if these ways of travel were made more attractive it could encourage people to leave their car at home. In turn this reduces their carbon footprint and helps the UK to reach its climate change goals.	The DPD should use the Highways Efficiency Maintenance Programme which has been set up to aid and manage local road network. Local subsidies will help local bus networks along with investment in low carbon buses through the Green us Fund. Cycling needs to be encouraged, one way this can happen is through local business's signing up to business cycle. Cycling networks also need to be made safer and more accessible
Department for Transport: Towards a Sustainable Transport System: Supporting Economic Growth in a Low Carbon World (November 2008)	Outlines five national goals for transport, focusing on the challenge of delivering strong economic growth while at the same time reducing greenhouse gas emissions. It outlines the key components of national infrastructure, discusses the difficulties of planning over the long term in the context of uncertain future demand and describes the substantial investments we are making to tackle congestion and crowding on transport networks. The National Goals for Transport are as follows: Goal 1: To reduce transport's emissions of carbon dioxide and other greenhouse gases, with the desired outcome of tackling climate change. Goal 2: To support economic competitiveness and growth, by delivering reliable and efficient transport networks. Goal 3: To promote greater equality of opportunity for all citizens, with the desired outcome of achieving a fairer society. Goal 4: To contribute to better safety, security and health and longer life expectancy by reducing the risk of death, injury or illness arising from transport, and by promoting travel modes that are beneficial to health. Goal 5: To improve quality of life for transport users and non-transport users, and to promote a healthy natural environment.	The DPD should seek to support the National Transport Goals through maximising accessibility to services and facilities by supporting an integrated approach to planning and transport infrastructure in the DPD area. Provision should be made for high quality public transport connections, and walking and cycling networks. Services and facilities should be located in good proximity to residential areas and sustainable transport links. Likewise employment areas should be located in areas with good accessibility to public transport and walking cycling networks.
National Planning Policy Framework (2012)	Replacing PPG13 (Transport), the policy sets out the Government's planning policies for England and is a framework for local policies and how they should be applied. In response to the UN resolution 24/187, the framework performs a sustainable development role (economic, social and environmental) in the planning system, outlining 12 core planning principles for plan and decision making, including - Promoting sustainable transport. - Support sustainable transport development including; infrastructure, large scale facilities, rail freight, roadside facilities, ports and airports.	The DPD should maximise accessibility to services and facilities by supporting an integrated approach to planning and transport infrastructure in the DPD area. Provision should be made for high quality public transport connections, and walking and cycling networks. Services and facilities should be located in good proximity to residential areas and sustainable transport links. Likewise employment areas should be located in areas with good accessibility to public transport and walking cycling networks.

	UE-0192	FBC PPP	Review	5	160413
--	---------	---------	--------	---	--------

Policy / Plan / Programme	Main environmental / socio-economic objectives	How the PPP affects, or is affected by the Fareham LPR
	 Protect and exploit opportunities for sustainable transport modes, including designing and locating developments to maximise sustainable modes and minimise day to day journey lengths. 	
Department for Transport: Transport White Paper: The Future of Transport – A Network for 2030 (2004)	Sets out factors that will shape transport in the UK over the next thirty years. Also sets out how the Government will respond to the increasing demand for travel, while minimising the negative impact on people and the environment.	New housing and employment provision, and new services, facilities and amenities will lead to increased demand for travel to the north of Fareham. The DPD should therefore take into account the objectives of the White Paper in order to minimise transport's effect on the environment.
Department for Transport: The Future of Rail White Paper (2004)	Sets out a blueprint for a new streamlined structure for Britain's Railway. The proposals aim to provide a single point of accountability for the network's performance, allow closer working between track and train and provide for greater devolution of decision making.	The development of the borough is likely to stimulate increased usage of the railway network.
Department for Transport: An Evidence Base Review of Public Attitudes to Climate Change and Transport Behaviour (2006)	Summary report of the findings of an evidence base review investigating the research base on public attitudes towards climate change and transport behaviour.	The DPD should be designed to effectively influence public behaviour in terms of promoting modal shift from the private car.
Public attitudes towards train services: 2015 (February 2015)	Summary report of the findings of an evidence base review investigating the research base on public attitudes towards train services. It concluded that 55%% of adults in Great Britain used the train once in the past 12 months.	The DPD should promote increased use of railway services for both long and short distance travel.
Department for Transport: National Cycling Strategy and Review (1996, reviewed 2005)	The National Cycling Strategy aims to increase cycle use for all types of journey. The Review focuses on the mechanisms established for the delivery of cycling and the effect these have had on increasing cycling rates.	The DPD should take into account the objectives of the National Cycling Strategy by promoting cycle friendly development, supporting the provision of new cycling routes within and to and from development areas and improve the public realm.
Cycling Delivery Plan (October 2014)	This is a 10 year plan with the vision that cycling become the natural choice for shorter distance travel.	The DPD should take into account the goals of this plan and they should be promoted though strong leadership. Safe walking and cycling needs to be delivered through cycling proofing and pedestrian proofing travel infrastructure.
Hampshire County Council: Hampshire Local Transport Plan 2011-31 (2011)	 Hampshire County Council's third Local Transport Plan (LTP3) came into effect on 1st April 2011. The Plan covers the period 2011-2031 and replaces the second Local Transport Plan (2006-11). It comprises two parts, including a 20-year Strategy, which sets out a long-term vision for how the transport network of Hampshire will be developed over the next 20 years, and three-year Implementation Plan setting out planned expenditure on transport over the period April 2011 to March 2014. The LTP3 sets out three 'Main Priorities', as follows: To support economic growth by ensuring the safety, soundness and efficiency of the transport network in Hampshire; and Provide a safe, well-maintained, and more resilient road network in Hampshire as the basic transport infrastructure of the county on which all 	The DPD should seek to support the aims and objectives of the LTP3 through maximising accessibility to services and facilities by supporting an integrated approach to planning and transport infrastructure in the DPD area. Provision should be made for high quality public transport connections, and walking and cycling networks. Services and facilities should be located in good proximity to residential areas and sustainable transport links. Likewise employment areas should be located in areas with good accessibility to public transport and walking cycling networks. It should also ensure close working between at County and Borough level with regards to the transport needs.

Policy / Plan / Programme	Main environmental / socio-economic objectives	How the PPP affects, or is affected by the Fareham LPR
	 forms of transport directly or indirectly depend, and the key to continued casualty reduction and Manage traffic to maximise the efficiency of existing network capacity, improving journey time reliability and reducing emissions, thereby supporting the efficient and sustainable movement of people and goods. 	
	Under these Main Priorities, the LTP3 presents 14 objectives. Of particular relevance to the DPD, is <i>Policy Objective 14: Outline and implement a long-term transport strategy to enable sustainable development in major growth areas</i> . This highlights that: "An effective and reliable transport network is essential to accommodating natural demographic growth and promoting economic success in Hampshire. Whilst acknowledging that most people will wish to own and use cars, it is important that new development is planned to avoid increasing traffic pressure by ensuring that attractive sustainable transport alternatives are available. These alternatives then need to be promoted to ensure that those working and living within new developments are aware of the travel choices open to them. In some cases, areas of planned development will require transport access improvements to enable the development. Where appropriate, the County Council will work closely with Local Planning Authorities to identify and safeguard land that would be required for the delivery of transport improvements over the longer term. Such safeguarding will help to ensure that land that will be needed for transport improvements."	
Hampshire County Council: Hampshire Local Transport Plan 2011-31 (Reviewed 2013)	 Hampshire's transport strategy as set out in the Local Transport Plan (LTP) will help the County Council make progress on its corporate policies which are as follows; Developing and supporting stronger safer communities. Maximising well-being and enhancing a sense of place. Aiding its Sustainable Community Strategy The focus of short-term local investment is on the soundness, efficiency and maintenance of the transport network. If there is an increase in national transport investment in the medium-term, the County Council will be able to fund local improvements to the transport system. Looking to 2031 and beyond there is tremendous potential for technological development which could shape places and choices. The City Council needs to monitor and adapt policies to these developments. 	 The DPD needs to organise and make the best use of its own resources and powers to make sure people can reliably get to paces they need to. They also need to work with others where they can to contribute towards the health and prosperity of the places where people live and work, so that transport: respects and protects the physical quality of places; serves places' economic needs; minimises carbon emissions and the impact of climate change; is fully integrated with other areas of policy affecting places (for example, economic development, energy and land-use planning); helps places be sustainable and socially connected.
Fareham Borough Council: Fareham Cycle Strategy (2005)	The Fareham Cycle Strategy seeks to encourage bicycle use in order to relieve traffic congestion and pollution in Fareham and encourage the use of bicycles for leisure to improve health and fitness. Taking account of the SUSTRANS proposals for safer routes to schools, Hampshire County Council's Headstart programme, proposed and existing cycling facilities in neighbouring districts and the wider objectives of the South East Hampshire Transportation Strategy, the strategy	The DPD should encourage the development of a comprehensive, safe and accessible cycle network to facilitate cyclist-friendly development, and enable intermodality with other modes of transport.

Policy / Plan / Programme	Main environmental / socio-economic objectives	How the PPP affects, or is affected by the Fareham LPR
	 covers: Development of cycle tracks and lanes Provision of special facilities for cyclists Use measures such as Toucan crossings, advanced stop lines and road closure exemptions to provide special facilities and minimise danger to cyclists Provide more secure cycle parking Promotion of safe cycling Monitoring cycle accident data 	
National Policy Statements (NPS): Ports NPS (Jan 2012)	It is a National Policy Statement (NPS) (England and Wales) and provides the framework for decisions on proposals for new port development. It is also a relevant consideration for the Marine Management Organisation, established in the Marine and Coastal Access Act 2009, which decides other port development proposals, and for local planning authorities where they have a role to play. This NPS, and in particular the policy and guidance section on generic environmental impacts and mitigation, may be helpful to local planning authorities (LPAs) in preparing their local impact reports.	Any DPDs which include port development within their scope should ensure that their applications, and any accompanying supporting documents, are consistent with the instructions and guidance in the NPS and any other NPSs that are relevant to the application.
National Policy Statement. (NPS) for National Networks (2014)	The NPS sets out the need and provides a framework for nationally significant infrastructure on the national road and rail networks. The NPS has been subject to an Appraisal of Sustainability. The nature of sustainability effects is dependent upon the exact locations of development. The NPS also takes into account habitat considerations.	Any DPDs which include nationally significant road or rail infrastructure should ensure that their applications, and any accompanying supporting documents, are consistent with the instructions and guidance in the NPS and any other NPSs that are relevant to the application.
AIR QUALITY		
EC Air Quality Directive (1996)	Aims to improve air quality throughout Europe by controlling the level of certain pollutants and monitoring their concentrations. In particular the Directive aims to establish levels for different air pollutants; draw up common methods for assessing air quality; methods to improve air quality; and make sure that information on air quality is easily accessible to Member States and the public.	The DPD may have impacts on air quality in the area surrounding the site allocations, as a result of increased housing and employment provision and the provision of new services, facilities and amenities. In this context the DPD should seek to support a limitation of air pollution and good air quality in the area by promoting the location and layout of development which supports modal shift, clean technologies and the provision of green infrastructure networks.
The Clean Air Policy Package (2013)	Aims to reduce certain pollutants throughout Europe. The objectives focus on innovation that will help support green growth and maintain the competitiveness of the European economy.	The DPD needs to identify key sectors contributing to national emissions in order to then reduce them.
DEFRA Air Quality Strategy for England, Scotland, Wales and Northern Ireland (2007)	The strategy sets out a way forward for work and planning on air quality issues, sets out the air quality standards and objectives to be achieved, introduces a new policy framework for tackling fine particles, and identifies potential new national policy measures which modelling indicates could give further health benefits and move closer towards meeting the strategy's objectives.	The DPD should seek to support a limitation of air pollution and good air quality in the area by promoting the location and layout of development which supports modal shift, clean technologies and the provision of green infrastructure networks.
National Planning Policy Framework (2012)	Replacing PPS23 (Planning and Pollution Control), the policy sets out the Government's planning policies for England and is a framework for local policies	The DPD should seek to support a limitation of air pollution and maximise good air quality in the area by promoting the location and

Policy / Plan / Programme	Main environmental / socio-economic objectives	How the PPP affects, or is affected by the Fareham LPR
	 and how they should be applied. In response to the UN resolution 24/187, the framework performs a sustainable development role (economic, social and environmental) in the planning system, outlining 12 core planning principles for plan and decision making, including - Conserving and enhancing the natural environment; Planning should preventing both new and existing development from contributing to or being put at unacceptable risk from, or being adversely affected by unacceptable levels of soil, air, water or noise pollution or land instability 	layout of development which supports modal shift, clean technologies and the provision of green infrastructure networks.
Hampshire County Council: Hampshire Local Transport Plan 2011-31 (2011)	Air quality is a key consideration of the LTP3. Policy Objective 10 of the LTP3 seeks to "Contribute to achieving local targets for improving air quality and national carbon targets through transport measures, where possible and affordable". It suggests that measures to reduce the need to travel, widen travel choice and reduce dependence on the private car, alongside investment in low-carbon vehicle technologies, are an important part of helping to meet local and national targets for carbon and air quality.	The DPD should support modal shift and aim to limit the growth in congestion in the surrounding area through promoting modal shift and public transport, walking and cycling as real alternatives to the car.
Hampshire County Council: Hampshire Local Transport Plan 2011-31 (Review 2013)	Policy Objective 10 seeks to "Contribute to achieving local targets for improving air quality and national carbon targets through transport measures, were possible and affordable". Priorities include helping to de-arsonist transport and address 'hotspots' of poor air quality that are traffic-related. The need to carry out air quality reviews and assessment of air quality management areas is highlighted in the action plan.	The DPD should support a reduction on the dependence on the private car to help meet local and national targets for air quality. Measures such as quiet surfacing can be considered in noise hotspots.
BIODIVERSITY AND GEODIVE	RSITY	
EC Sixth Environmental Action Programme 2002-2012 (2002)	Nature and biodiversity (including soil communities) has been identified as one of four priority areas for Europe. The EAP requires specific action to counteract pressures arising notably from pollution, the introduction of non-native species, and potential risks from releasing genetically modified organisms.	The DPD should aim to promote development which supports the area's biodiversity and geodiversity resource by maximising environmental, avoiding the location of high-polluting land uses near important biodiversity sites and facilitating the right conditions for native species. The DPD should also aim to promote development which supports the resilience of and improves sub regional ecological networks.
EC Seventh Environmental Action Programme (2015)	 It identifies three key objectives; 1. To protect, conserve and enhance the Union's natural capital 2. To turn the Union into a resource-efficient, green and competitive low-carbon economy 3. To safeguard the union's citizens from environment-related pressures and risks to health and well-being. 	The DPD will be better able to undertake these goals if they become better informed through improving the knowledge base and allow for wise investment for environment and climate policy.
EC Biodiversity Strategy (1998)	Member states are required to develop national strategies, plans or programmes for the conservation and sustainable use of biological diversity, and integrate as far as possible and as appropriate, the conservation and sustainable use of biological diversity into relevant sectoral or cross-sectoral plans, programmes and policies.	The DPD should have due regard to national, regional and local biodiversity strategies. The DPD should aim to promote development which supports the area's biodiversity and geodiversity resource by maximising environmental quality, avoiding the location of high- polluting land uses near important biodiversity sites and facilitating the right conditions for native species. The DPD should also aim to promote development which supports the resilience of and improves

Policy / Plan / Programme	Main environmental / socio-economic objectives	How the PPP affects, or is affected by the Fareham LPR
		sub regional ecological networks.
Our life insurance, our natural capital: an EU biodiversity strategy to 2020 (2011)	 Contains 20 actions for the six targets: Full implementation of the birds and habitats directives Maintenance and restoration of ecosystem services More sustainable agriculture and forestry Better management of fish stocks Tighter controls on invasive alien species A bigger EU contribution to averting global biodiversity loss 	The DPD should promote development which supports the area's biodiversity. They should be aiming to halt the loss of biodiversity and the degradation of ecosystem services where feasible.
The Pan-European Biological and Landscape Diversity Strategy (1995)	The strategy aims to stop and reverse the degradation of biological and landscape diversity values in Europe.	The DPD should support the provision of green infrastructure and biodiversity-friendly design and layout to enhance biological and landscape diversity in the borough.
Pan-European 2020 Strategy for Biodiversity (2011)	This strategy is in line with expectations EU Biodiversity Strategy to 2020. It refocuses efforts to prevent further loss of Biodiversity in the pan-European region.	The DPD should support the provision of green infrastructure and biodiversity-friendly design and layout to enhance biological and landscape diversity in the borough.
UN Convention on Biological Diversity (1992)	The aims of the Convention include the conservation of biological diversity (including a commitment to significantly reduce the current rate of biodiversity loss), the sustainable use of its components and the fair and equitable sharing of the benefits arising out of the utilization of genetic resources.	The DPD should include provision which enhances biological diversity (e.g. provision of woodland and greenspace) where possible in order to meet the requirements of the UN Convention, whilst at the same time avoiding biodiversity loss through careful choice of development sites.
The Convention on Biological Diversity, Pyeongchang, Republic of Korea (2014)	 Governments are committed to achieving by the end of the decade, the Aichi Biodiversity Targets, which were agreed four years ago. Aichi Biodiversity Targets strategic goals: Address underlying causes of biodiversity loss by mainstreaming biodiversity Reduce direct pressures on biodiversity and promote sustainable use Improve the status of biodiversity by safeguarding ecosystems, species and genetic diversity Enhance the benefits from biodiversity and ecosystem services Enhance implementation through participatory planning, knowledge management and capacity building " 	The DPD should include provision which enhances biological diversity (e.g. provision of woodland and greenspace) where possible in order to meet the requirements of the UN Convention, whilst at the same time avoiding biodiversity loss through careful choice of development sites.
Bern Convention on the Conservation of European Wildlife and Natural Habitats (1979)	The Convention seeks to conserve wild flora and fauna and their natural habitats, and to monitor and control endangered and vulnerable species.	Protected species are present throughout the borough, so the DPD should ensure that where development is necessary in areas containing these species, adequate mitigation is carried out before development commences. Monitoring of such species will also be necessary.
DEFRA Wildlife and Countryside Act (1981, as amended)	The principle mechanism for the legislative protection of wildlife in Great Britain.	Protected species are present throughout the borough, so the DPD should ensure that where development is necessary in areas containing these species, adequate mitigation is carried out before development commences. Monitoring of such species will also be necessary.

A wide ranging act, parts of which re-organised the Government's arms-length bodies for countryside management. The most important part of the Act in relation to biodiversity is the section 40 duty on all public bodies to have regard to the conservation of biodiversity in England, when carrying out their normal functions.	Section 41 of the Act lists habitats and species of principal importance in England. The list includes all UK BAP habitats and species occurring in England (see above), plus hen harrier.
The UK Biodiversity Action Plan (UK BAP) was published in 1994, and is the UK Government's response to the Convention on Biological Diversity (CBD), which the UK signed up to in 1992 in Rio de Janeiro. The CBD called for the development and enforcement of national strategies and associated action plans to identify, conserve and protect existing biological diversity, and to enhance it wherever possible. Priority species and habitats are those that have been identified as being the most threatened and requiring conservation action under the UK Biodiversity Action Plan (UK BAP).	The most-recent list of UK BAP priority species and habitats was published in August 2007 following a 2-year review of the BAP process and priorities, representing the most comprehensive analysis of such information ever undertaken in the UK. Following this review, the UK BAP priority list now contains 1150 species, and 65 habitats. All of the original priority habitats, identified in the original 1994 UK BAP, were re-selected, and the majority of priority species were also re-selected. Many of these habitats and species will be present in and around the borough, or pass through it, and the DPDs should explore opportunities to promote their conservation.
The UK transposition of EC Directive 92/43/EC on the conservation of natural habitats and of wild fauna and flora. The Regulations provide for the designation and protection of 'European sites', the protection of 'European protected species', and the adaptation of planning and other controls for the protection of European Sites. The Regulations make it an offence (subject to exceptions) to deliberately capture, kill, disturb, or trade in the animals listed in Schedule 2, or pick, collect, cut, uproot, destroy, or trade in the plants listed in Schedule 4.	There are several European sites in and around the borough, and a strong likelihood that European protected species could be affected directly or indirectly by development within the borough. The DPDs should explore opportunities to promote their conservation.
The Making Space for Nature report, which investigated the resilience of England's ecological network to multiple pressures, concluded that England's wildlife sites do not comprise of a coherent and resilient ecological network. The report advocates the need for a step change in conservation of England's wildlife sites to ensure they are able to adapt and become part of a strong and resilient network. The report summarises what needs to be done to improve England's wildlife sites to enhance the resilience and coherence of England's ecological network in four words; more, bigger, better, and joined. There are five key approaches which encompass these, which also take into account of the land around the ecological network: (i) Improve the quality of current sites by better habitat management. (ii) Increase the size of current wildlife sites. (iii) Enhance connections between, or join up, sites, either through physical corridors, or through 'stepping stones'. (iv) Create new sites. (v) Reduce the pressures on wildlife by improving the wider environment, including through buffering wildlife sites. To establish a coherent ecological network 24 wide ranging recommendations	The DPD should aim to promote development which supports the resilience of and improves sub regional ecological networks. This includes through facilitating the provision of a high quality green infrastructure network, enhancements to habitats, promoting connections between biodiversity sites and facilitating the right conditions for native species.
	relation to biodiversity is the section 40 duty on all public bodies to have regard to the conservation of biodiversity in England, when carrying out their normal functions. The UK Biodiversity Action Plan (UK BAP) was published in 1994, and is the UK Government's response to the Convention on Biological Diversity (CBD), which the UK signed up to in 1992 in Rio de Janeiro. The CBD called for the development and enforcement of national strategies and associated action plans to identify, conserve and protect existing biological diversity, and to enhance it wherever possible. Priority species and habitats are those that have been identified as being the most threatened and requiring conservation action under the UK Biodiversity Action Plan (UK BAP). The UK transposition of EC Directive 92/43/EC on the conservation of natural habitats and of wild fauna and flora. The Regulations provide for the designation and protection of 'European sites', the protection of 'European protected species', and the adaptation of planning and other controls for the protection of European Sites. The Regulations make it an offence (subject to exceptions) to deliberately capture, kill, disturb, or trade in the plants listed in Schedule 2, or pick, collect, cut, uproot, destroy, or trade in the plants listed in Schedule 4. The Making Space for Nature report, which investigated the resilience of England's wildlife sites do not comprise of a coherent and resilient ecological network. The report summarises what needs to be done to improve England's wildlife sites to enhance the resilience and coherence of England's ecological network in four words; more, bigger, better, and joined. There are five key approaches which necempass which also take into account of the land around the ecological network in four words; more, bigger, better, and joined. There are five key approaches which encempass these, which also take into account of the land around the ecological network: (i) Improve the quality of current sites by better habitat managemen

Policy / Plan / Programme	Main environmental / socio-economic objectives	How the PPP affects, or is affected by the Fareham LPR
	have been made which are united under five key themes:	
	(i) There is a need to continue the recent progress in improving the management and condition of wildlife sites, particularly our SSSIs. We also make recommendations for how these should be designated and managed in ways that enhance their resilience to climate change.	
	(ii) There is a need to properly plan ecological networks, including restoration areas. Restoration needs to take place throughout England. However, in some areas, both the scale of what can be delivered to enhance the network, and the ensuing benefits for wildlife and people, will be very high. These large areas should be formally recognised as Ecological Restoration Zones.	
	(iii) There are a large number of surviving patches of important wildlife habitat scattered across England outside of SSSIs, for example in Local Wildlife Sites. We need to take steps to improve the protection and management of these remaining wildlife habitats. 'Protection' will usually be best achieved through incentive-based mechanisms, but at times may require designation.	
	(iv) There is a need to become better at deriving multiple benefits from the ways we use and interact with our environment.	
	(v) It will not be possible to achieve a step-change in nature conservation in England without society accepting it to be necessary, desirable, and achievable.	
The Natural Choice: Securing the Value of Nature. The Natural Environment White Paper. HM Government 2011.	Published in June 2011, the Natural Environment White paper sets out the Government's plans to ensure the natural environment is protected and fully integrated into society and economic growth. The White Paper sets out four key aims: (i) <u>Protecting and improving our natural environment</u>	The DPD should seek to help deliver the aspirations of the White Paper. The DPD should seek to support natural systems in the DPD area and consider the role of the site allocations in allowing and facilitating people and communities to access and enjoy the natural environment.
	There is a need to improve the quality of our natural environment moving to a net gain in the value of nature. It aims to arrest the decline in habitats and species and the degradation of landscapes. It will protect priority habitats and safeguard vulnerable non-renewable resources for future generations. It will support natural systems to function more effectively in town, in the country and at sea. It will achieve this through joined-up action at local and national levels to create an ecological network which is resilient to changing pressures.	
	(ii) Growing a green economy The ambition is for a green and growing economy which not only uses natural capital in a responsible and fair way but contributes to improving it. It will properly value the stocks and flows of natural capital. Growth will be green because it is intrinsically linked to the health of the country's natural resources. The economy will capture the value of nature. It will encourage businesses to use natural capital sustainably, protecting and improving it through their day-to-day operations and the management of their supply chains.	
	(iii) <u>Reconnecting people and nature</u> The ambition is to strengthen the connections between people and nature. It wants more people to enjoy the benefits of nature by giving them freedom to connect with it. Everyone should have fair access to a good-quality natural	

Policy / Plan / Programme	Main environmental / socio-economic objectives	How the PPP affects, or is affected by the Fareham LPR
	 environment. It wants to see every child in England given the opportunity to experience and learn about the natural environment. It wants to help people take more responsibility for their environment, putting local communities in control and making it easier for people to take positive action. (iv) International and EU leadership The global ambitions are: 	
	 internationally, to achieve environmentally and socially sustainable economic growth, together with food, water, climate and energy security; and to put the EU on a path towards environmentally sustainable, low-carbon and resource-efficient growth, which is resilient to climate change, provides jobs and 	
	supports the wellbeing of citizens.	
Natural Environment White Paper; implementation update report (October 2014)	The white paper 'The Natural Choice: Securing the Value of Nature' (2011) highlighted that a healthy natural environment is built upon sustained economic growth, prospering communities and personal wellbeing. It recognises that the value of nature can be mainstreamed across society by facilitating local action. The 92 commitments that were outlined are now either completed or in process of being completed.	The DPD should recognise and facilitate the connections between people and nature.
UK National Ecosystem Assessment (2011)	The UK National Ecosystem Assessment is the first analysis of the UK's natural environment and the benefits it provides to society and economic prosperity. The assessment leads on from the Millennium Ecosystem Assessment (2005) and analyses services provided by ecosystem set against eight broad habitat types. The ecosystem services provided by these habitat types have been assessed to find their overall condition. The assessment sought to answer ten key questions: 1) What are the status and trends of the UK's ecosystems and the services	The DPD should seek to reflect the emerging importance of the ecosystem service concept. It should be aware of the impacts that spatial planning can have on these services and recognise the services that have the potential to be performed by the natural environment in the DPD area.
	they provide to society?	
	 What are the drivers causing changes in the UK's ecosystems and their services? 	
	3) How do ecosystem services affect human well-being, who and where are the beneficiaries, and how does this affect how they are valued and managed?	
	4) Which vital UK provisioning services are not provided by UK ecosystems?	
	5) What is the current public understanding of ecosystem services and the benefits they provide?	
	6) Why should we incorporate the economic values of ecosystem services into decision making?	
	7) How might ecosystems and their services change in the UK under plausible future scenarios?	
	8) What are the economic implications of different plausible futures?	
	9) How can we secure and improve the continued delivery of ecosystem services?	
	10) How have we advanced our understanding of the influence of ecosystem services on human well-being and what are the knowledge constraints on	

Policy / Plan / Programme	Main environmental / socio-economic objectives	How the PPP affects, or is affected by the Fareham LPR
	more informed decision making?	
UK National Ecosystem Assessment Follow-On (June, 2014)	 The main aims for national government departments are: Incorporating the benefits that our ecosystem provide into policy development Ensuring impact assessments include implications for ecosystems Considering spatial consequences of policies on ecosystems 	The DPD should conduct impact assessments of planning and policie on local ecosystems. The DPD should support local staff with the training on the benefits of the Ecosystem Approach. The DPD should work with the relevant partners to manage natural assests and support business development
Biodiversity 2020: a Strategy for England's Wildlife and Ecosystem Services (2011)	 A new England Biodiversity Strategy, which introduces a package of measures to halt the decline of our wildlife and its habitats. The Strategy includes the following priorities: Creating 200,000 hectares of new wildlife habitats by 2020 – this is equivalent to an area the size of Warwickshire Securing 50% of SSSIs in favourable condition, while maintaining at least 95% in favourable or recovering condition Trialling new approaches to setting fishing quotas to reduce discards Encouraging more people to get involved in conservation by supporting wildlife gardening and outdoor learning programmes Introducing a new designation for local green spaces to enable communities to protect places that are important to them The Strategy will help to deliver the Natural Environment White Paper. 	The DPD should seek to address the objectives of the biodiversity strategy by fully addressing biodiversity considerations through the DPD's development process. In particular the DPD should support new development which avoids sensitive areas and seeks to support sub regional biodiversity networks.
Guide to Biodiversity 2020 and progress update (2013)	 The strategy outlines what is needed to halt overall biodiversity loss by 2020 and sets ambitious goals including: Better wildlife habitats for priority habitat and Sites of Specific Scientific Interest (SSSIs) More, bigger and less fragmented areas for wildlife, increase in priority habitats by at least 200,000ha The restoration of 15% of degraded ecosystems Establishing a Marine Protected Area network Managing and harvesting fish sustainably Marine plans in place by 2022 An overall improvement in the status of wildlife and prevention of further human induced extinctions of known threatened species Significantly more people engaged in biodiversity issues" 	There are resources to help local projects contribute to the 2020 Biodiversity goal
TCPA Biodiversity by Design: A Guide for Sustainable Communities (2004)	The development process should consider ecological potential of all areas including brownfield sites. Local authorities and developers have a responsibility to mitigate impacts of development on designated sites and priority habitats and species and avoid damage to ecosystems.	The DPD should aim to promote development which supports the resilience of and improves sub regional ecological networks. This includes through facilitating the provision of a high quality green infrastructure network, enhancements to habitats, promoting connections between biodiversity sites and facilitating the right conditions for native species.
National Planning Policy Framework (2012))	Replacing PPS9 (Biodiversity and Geological Conservation), the policy sets out the Government's planning policies for England and is a framework for local policies	The DPD should aim to promote development which protects and supports the resilience of and improves sub regional ecological

Policy / Plan / Programme	Main environmental / socio-economic objectives	How the PPP affects, or is affected by the Fareham LPR
	and how they should be applied. In response to the UN resolution 24/187, the framework performs a sustainable development role (economic, social and environmental) in the planning system, outlining 12 core planning principles for plan and decision making, including - Conserving and enhancing the natural environment;	networks. This includes through facilitating the provision of a high quality green infrastructure network, enhancements to habitats, promoting connections between biodiversity sites and facilitating the right conditions for native species. Local geodiversity assets should also be recognised by the DPD.
	The planning system should contribute and enhance the natural and local environment by;	
	 Protecting and enhancing valued landscapes, geological conservation interests and soils; 	
	Recognising the wider benefits of ecosystem services;	
	• Minimising impacts on biodiversity and providing net gains in biodiversity where possible, including by establishing coherent ecological networks that are more resilient to current and future pressures;	
	• Preventing both new and existing development from contributing to or being put at unacceptable risk from, or being adversely affected by unacceptable levels of soil, air, water or noise pollution or land instability; and	
	• Remediating and mitigating despoiled, degraded, derelict, contaminated and unstable land, where appropriate.	
	Plans and decisions should encourage effective use of brownfield sites and take into account the economic benefits of agricultural land when assessing development, seeking to utilise areas of poorer quality land.	
	Local planning strategic approach should plan positively for creation, protection, enhancement and management of networks of biodiversity and green infrastructure.	
	Maintain character and scenic beauty of undeveloped coast and landscapes, especially; Heritage coast, National Parks, the Broads and Areas of Outstanding Natural Beauty.	
	Planning and decision making should occur at a landscape scale across local authority boundaries and assess noise, air and light pollution, considering cumulative impacts.	
	The framework offers guidance to protect and enhance biodiversity specifically regarding priority species/habitats, protected sites and potential/proposed/possible protected sites.	
English Nature: Climate Change - Space for Nature? (2006)	Scene setting information for the next 80 years in terms of climate change's likely effects on biodiversity. Prescribes suggested actions to be taken in preparation for change.	The DPD should support flora and fauna's ability to adapt to the effects of climate change by promoting coherent and resilient ecological network in the borough. This should include new and enhanced green space and green corridors and the restoration of species and habitats appropriate to the borough's physical and geographical context, to levels that are sustainable in a changing climate.
Climate Change Adaptation (2013)	Main action plans:Understanding the risks of climate change by undertaking a UK Climate	The DPD should include measure which support or facilitate implementation of the action plan.



Policy / Plan / Programme	Main environmental / socio-economic objectives	How the PPP affects, or is affected by the Fareham LPR
	 Change Risk Assessment which will be updated every give years Preparing for climate change through a national adaptation programme Adapting essential services and infrastructure to cope with potential changes 	
DEFRA England's Trees, Woods and Forests - a Consultation Document (2006)	Government objectives include: to safeguard England's resource of trees, woods and forests for future generations; to protect the environmental resources of water, soil and air, and to protect and enhance biodiversity and landscapes, and cultural values; to ensure that woodlands and trees enhance the quality of life for those living in, working in, or visiting England; to encourage the development of new or improved market for sustainable woodland products and services where this will deliver identifiable public benefits, nationally or locally.	The DPD should aim to protect trees and woods and recognise their value to landscape, biodiversity, climate change mitigation and adaptation, environmental quality and for the public realm. Planting of trees within new development sites should be encouraged.
Government Forestry and Woodlands Policy Statement (January 2013)	 This policy sets out to protect, improve and expand the public and private woodland assets. The main aims of the policy are: Protecting trees, woods and forests which will be done by using £8.5 million of funding to do in-depth research into tree diseases Improving and sustaining valuable woodland assets so that they can contribute to economic growth Expanding woodland resources with the aim to deliver 12% woodland cover by 2060 Realising more of our woodlands' value Deliver strong arrangements that achieve better quality outcomes for the economy, people and nature" 	The DPD should promote community involvement in the protection of woodlands. Local authorities, businesses and communities are the best to decide their local priorities.
DEFRA Guidance for Local Authorities on Implementing Biodiversity Duty (2007)	The Duty is set out in Section 40 of the Natural Environment and Rural Communities Act (NERC) 2006, and states that: "Every public authority must, in exercising its functions, have regard, so far as is consistent with the proper exercise of those functions, to the purpose of conserving biodiversity". Particular areas of focus include: Policy, Strategy and Procurement; Management of Public Land and Buildings; Planning, Infrastructure and Development; and Education, Advice and Awareness.	Biodiversity considerations should be fully considered by the DPD. In particular development should avoid sensitive areas and seek to increase provision of wildlife friendly areas such as green space within the DPD area. Local geodiversity assets should also be recognised by the DPD.
Biodiversity duty: public authority duty to have regard to conserving biodiversity (October 2014)	Every public authority in England has a duty to conserve biodiversity as part of their policy or decision making. Conserving biodiversity includes restoring or enhancing a population or habitat	 Biodiversity considerations should be acknowledged by the DPD especially when: Developing polices and strategies Managing the planning system Managing land, buildings, woodlands, parks, community amenities, waste, pollution, energy and water Developing infrastructure Making decisions about procurement Implementing economic, environmental and social programmes
CABE Making Contracts Work for Wildlife: How to Encourage	Advises on how to make the most of the potential for biodiversity in urban parks and it shows how the commitment of individuals and employers can make the	The DPD should seek to increase the biodiversity value of built up areas through promoting an expansion of a multifunctional green



Policy / Plan / Programme	Main environmental / socio-economic objectives	How the PPP affects, or is affected by the Fareham LPR
Biodiversity in Urban Parks (2006)	difference between failure and inspiring success.	infrastructure network.
South East England Biodiversity Forum: South East Biodiversity Strategy (2008)	The South East Biodiversity Strategy seeks to provide a strategic framework for the delivery of biodiversity targets in the region; embed a landscape scale approach to restoring whole ecosystems; create the space needed for wildlife to respond to climate change; and be a core element within the strategies and delivery plans of organisations across the South East region.	The DPD should support the framework through seeking to encourage an approach to development which supports a holistic approach to biodiversity requirements, incorporating green infrastructure, landscape protection and habitat provision.
Seeing the Wood for the Trees: A forestry and Woodland Framework for South East of England: 2004	 The Framework seeks the following outcomes for the region: Trees and woodlands supporting the development of sustainable communities; More people's health and well-being improved through visiting woodlands; Greater use being made of trees and woodlands for community projects and activities; Woodlands enhancing and protecting the region's environment, together with safeguards for the heritage features within them; Woodland habitats and species being brought into good ecological condition; The economic value of woodland products to the region being increased; Woodlands playing a greater role in attracting tourism, inward investment and other economic activity; Woodlands and trees, especially ancient woodlands and veteran trees, protected from loss; Integrated, strategic planning of woodland management. The skills base needed to manage our woodlands; Increasing public awareness about woodlands and their management; and The financial viability of woodland management secured. 	The DPD should aim to protect trees and woods and recognise their value to landscape, biodiversity, climate change mitigation and adaptation, environmental quality and for the public realm. Planting of trees within the development sites should be encouraged.
Hampshire Biodiversity Partnership: Biodiversity Action Plan for Hampshire Volume 1 and 2	 The Hampshire Biodiversity Plan provides a local response to the UK Government's National Action Plans for threatened habitats and species. Volume one (strategic plan) of the BAP sets out the objectives of the Partnership, describes Hampshire's biodiversity, and identifies habitats and species of priority concern. It also presents a strategy for information, data and raising awareness of biodiversity. Volume two contains individual action plans for priority habitats and species and topics that have a considerable influence on the conservation of biodiversity Its objectives are as follows: to audit the nature conservation resource of Hampshire to identify from the audit habitats and species of priority nature conservation concern, including those which are locally distinct to prepare action plans for habitats and species is sufficient to enable effective implementation and monitoring of biodiversity objectives 	The DPD should aim to promote development which supports the resilience of and improves sub regional ecological networks. This includes through facilitating the provision of a high quality green infrastructure network, enhancements to habitats, promoting connections between biodiversity sites and facilitating the right conditions for native species. The DPD also should recognise the benefits of improved biodiversity infrastructure for climate change adaptation.

Policy / Plan / Programme	Main environmental / socio-economic objectives	How the PPP affects, or is affected by the Fareham LPR
	 to review general issues affecting biodiversity, such as agriculture and development, and chart a course of appropriate action 	
(contd)	 to raise awareness and involvement in biodiversity conservation across all sectors to encourage individuals and organisations to review their role in biodiversity conservation and the resources required, and develop their own action in response to the Biodiversity Action Plan for Hampshire to maintain an ongoing partnership which will co-ordinate, develop and support action for biodiversity to monitor and review progress towards meeting the above objectives and the targets set out in the habitat and species action plans to periodically update the Biodiversity Action Plan for Hampshire and its component habitat and species action plans to take account of changing circumstances 	
Fareham Local Biodiversity Action Plan Review (2008)	The Local Biodiversity Action Plan identifies priority habitats and species in the borough, setting targets for their conservation and outlining mechanisms for achieving these.	The DPD should support the objectives of the Local Biodiversity Action Plan through protecting and enhancing regional and sub- regional biodiversity networks and seeking to support priority habitats and species
Winchester Biodiversity Action Plan (2005)	This Local Biodiversity Action Plan for Winchester presents a review of the biodiversity within Winchester district and identifies how biodiversity can be protected, enhanced and maintained in the future. It identifies priority habitats and species in the district, sets targets for their conservation, and outlines mechanisms for achieving these. The LBAP is currently being reviewed.	The DPD should support the objectives of the Local Biodiversity Action Plan through protecting and enhancing regional and sub- regional biodiversity networks and seeking to support priority habitats and species.
The Solent Waders and Brent Goose Strategy 2010	The Strategy is a non-statutory document presenting evidence, analysis and recommendations to inform decisions relating to strategic planning as well as individual development proposals. The Strategy relates to internationally important Brent Goose and wading bird populations within and around the Special Protection Areas and Ramsar wetlands of the Solent Coast (Hampshire, Isle of Wight and West Sussex). The underlying principle of the Strategy is to wherever possible conserve extant sites, and to create new sites, enhancing the quality and extent of the feeding and roosting resource outside of designated site boundaries.	The Strategy is based on three years worth of survey data, the majority of which was collected by volunteer surveyors. The survey focussed on Brent Goose feeding sites and wader roosting sites outside of the currently designated coastal areas. Over one thousand sites across the Solent were assessed for current use and for future potential use by birds. These sites have been mapped and identified in the Strategy as forming part of the ecological network of sites, essential for the long- term survival of our coastal bird populations. T DPDs in the borough should seek to protect both currently important sites, and sites which may become important in future years due to factors such as climate change, to ensure the overall availability of roosting and foraging sites does not decrease.
Solent Disturbance and Mitigation Project (various reports)	The Solent disturbance and mitigation project was initiated in response to concerns over the impact of disturbance on coastal birds and their habitats. The focus of the project is on the likely effect of increased visitor pressure and recreational use arising from planned strategic development in the Solent area, in relation to disturbance impacts on overwintering birds within the SPAs and	The DPD should support delivery of SDMP avoidance and mitigation measures in a local context, while contributing the strategic avoidance of disturbance impacts through its spatial distribution of development.

Policy / Plan / Programme	Main environmental / socio-economic objectives	How the PPP affects, or is affected by the Fareham LPR
	 Ramsars. The first phase involved a review of literature on disturbance to birds and data availability for use in future assessment. Phase 2 of the project ran from 2009 to 2012, and gathered data on bird numbers and their responses to various forms of recreational disturbance, while visitor surveys established visiting patterns at specific sites. Household surveys explored which locations are most popular and why. Phase 2 culminated in a modelling exercise to predict the disturbance response effects on birds at hotspots of recreational visiting activity. Phase 3 combined the findings of earlier phases in order to determine how development planning can influence these responses, and explore ways in which impacts might be mitigated. All three phases are now complete and LPAs in the sub-region are cooperatively progressing their implementation plans. 	
South Hampshire Green Infrastructure Strategy 2010	 The purpose of this Strategy is to identify existing green infrastructure (GI), consider what enhancements or introductions should be made, and to recommend how the Strategy might be delivered. The guiding principles for green infrastructure use connectivity and multifunctionality to create a robust network of green spaces to address identified deficits and needs. The vision for the Strategy is: To provide a long term framework (to 2026) to shape and enhance an integrated and multifunctional green network of south Hampshire's distinctive local environments to ensure they can adapt to climate change and are managed and valued as part of sustainable, prosperous and healthy lifestyles. The aims of the strategy are to: Identify sub-regional strategic initiatives and project proposals to provide a high quality of life for the people who live and work in the sub-region. Seek to maximise multifunctional use of open space and natural spaces for a range of benefits including biodiversity, climate change, the production of food, fibre and fuel, economic investment and activity, health, landscape, recreation and well-being. Promote connectivity of all types of greenspace at a range of scales. Provide a key element of the sub-region's mitigation strategy in relation to the Habitats Regulations. 	The DPD should support delivery of multifunctional green infrastructure in a local context.
South Hampshire Strategy (2012)	The strategy is a guide to sustainable development and change to 2026. Their aims are for South Hampshire to enhance its status as:	The DPD should support the strategy aims on a local scale especially through enhancing leisure and cultural offers, enhanced green space

• An area offering prosperity and a high quality of life for residents

A major centre of excellence in creativity, innovation and more

A place where the benefits of growth are harmed by all sectors

An area which is economically, socially and environmentally resilient to

An internationally known area with distinct identity

A location of choice for growing business

sustainable growth

climate change

٠

٠

٠

٠

and enriching the environment.

Policy / Plan / Programme	Main environmental / socio-economic objectives	How the PPP affects, or is affected by the Fareham LPR
	The brighter future will be based on a strengthened economy, skilled workforce, a broader range of housing and better infrastructure. Quality places will be created which increase quality of life and decrease health and well-being inequalities	
CLIMATE CHANGE		
UN Framework Convention on Climate Change (1992)	Sets an overall framework for intergovernmental efforts to tackle the challenge posed by climate change.	The DPD should encourage efficient design of new development and redevelopment; support layout of development which reduces the need to travel and which encourages walking, cycling and public transport use; and support the provision of renewable energy provision in the DPD area. The DPD should also facilitate climate change adaptation, such as a presumption against development in flood risk areas, supporting a growth in green infrastructure and promoting the development of sustainable urban drainage systems.
IPCC Kyoto Protocol to the United Nations Framework Convention on Climate Change (1997)	Commits member nations to reduce their emissions of carbon dioxide and other greenhouse gases, or engage in emissions trading if they maintain or increase emissions of these gases.	The DPD should encourage efficient design of new development and redevelopment; support layout of development which reduces the need to travel and which encourages walking, cycling and public transport use; and support renewable energy provision in the DPD area.
United Nations Climate Change Convention Paris (2015)	 At the convention Governments agreed to key goals under five main headings: Mitigation: reducing emissions Transparency and global stocktake Adaptation Loss and damage Support Within these categories some of the key goals include: A long-term goal of keeping the increase in global average temperature well below 2°C, and an aim to limit the increase to 1.5°C The need for global emissions to peak as soon as possible Come together every 5 years to set more ambitious targets Provide continued support for adaptation in developing countries Recognising the importance of averting, minimising and addressing loss associated with adverse effects of climate change. 	The DPD should seek to strengthen their ability to cope with the impacts of climate change. They should promote efficient sustainable design and the use of renewable energy.
EC Sixth Environmental Action Programme 2002-2012 (2002)	Climate change has been identified as one of four priority areas for Europe. The EAP's main objective is a reduction in emissions of greenhouse gases without a reduction in levels of growth and prosperity, as well as adaptation and preparation for the effects of climate change.	The DPD should encourage efficient design of new development and redevelopment; support layout of development which reduces the need to travel and which encourages walking, cycling and public transport use; and support the provision of renewable energy provision in the DPD area. The DPD should also facilitate climate change adaptation, such as a presumption against development in flood risk areas, supporting a growth in green infrastructure and promoting the development of sustainable urban drainage systems.
EC Seventh Environmental Action Programme	After the sixth EAP climate change was highlighted as still having an unsustainable trend. This EAP aims to achieve the environmental and climate change targets set	The DPD should allow for increased climate change mitigation to help to meet international and national agreed goals and targets for

Policy / Plan / Programme	Main environmental / socio-economic objectives	How the PPP affects, or is affected by the Fareham LPR
	out by the EU and to identify policy gaps where additional targets may be required. Additionally climate change partnerships should be intensified and more action should be taken to mainstream environmental and climate-related development policies.	climate change. They should continue to support growth in green infrastructure and the development of sustainable urban drainage system.
EU Sustainable Development Strategy (2006)	This Strategy identifies key priorities for an enlarged Europe to focus on up to 2010, including climate change and clean energy, and sustainable transport.	The DPD should encourage efficient design of new development and redevelopment; support layout of development which reduces the need to travel and which encourages walking, cycling and public transport use; and support the growth renewable energy provision in the DPD area. The DPD should also facilitate climate change adaptation, such as a presumption against development in flood risk areas, supporting a growth in green infrastructure and promoting the development of sustainable urban drainage systems.
Rio+20 UN Conference on Sustainable Development	The conference took place to mark 10th anniversary of the World Summit and Sustainable Development. The objectives were to secure renewed political commitment for sustainable development, assess progress to date of the major previous summits and address new and emerging challenges. It is an institutional framework for sustainable development. It promotes a green economy in the context of sustainable development and poverty eradication.	The DPD should adhere to the aims set out at the conference, most notably promoting green infrastructure and renew a commitment to sustainable development.
UK Climate Change Act 2008 (2008)	 The 2008 Climate Change Act seeks to manage and respond to climate change in the UK, by: Setting ambitious, legally binding targets; Taking powers to help meet those targets; Strengthening the institutional framework; Enhancing the UK's ability to adapt to the impact of climate change; and Establishing clear and regular accountability to the UK Parliament and to the devolved legislatures. Significantly, the Act sets a legally binding target of at least an 80 percent cut in greenhouse gas emissions by 2050 and at least a 34 percent cut by 2020. These targets are against a 1990 baseline. 	The DPD should seek to encourage a reduction in greenhouse gas emissions, to reflect national targets for climate change mitigation through encouraging modal shift, supporting appropriate locational policies for development, encouraging energy and resource efficiency and supporting renewable energy provision. It should also seek to increase the resilience of the borough to the effects of climate change.
Climate Change Adaptation (2013)	 This policy outlines the adaptations needed for the challenges that climate change pose. The main action plans are: Understanding the risks of climate change by undertaking a UK Climate Change Risk Assessment which will be updated every give years Preparing for climate change through a national adaptation programme Adapting essential services and infrastructure to cope with potential changes" 	The DPD should include measure which support or facilitate implementation of the action plan.
UK Renewable Energy Strategy (2009)	The UK has committed to sourcing 15% of its energy from renewable sources by 2020 – an increase in the share of renewables from about 2.25% in 2008. The Renewable Energy Strategy sets out how the Government will achieve this target through utilising a variety of mechanisms to encourage Renewable Energy provision in the UK. This includes through streamlining the planning system, increasing investment in technologies and improving funding for advice and	The DPD should encourage renewable energy provision, through helping to realise opportunities for new renewable energy facilities in the area and supporting an increase in microgeneration.

Policy / Plan / Programme	Main environmental / socio-economic objectives	How the PPP affects, or is affected by the Fareham LPR
	awareness raising.	
UK Renewable Energy roadmap: 2013 Update	This is the second Update to the 2011 Renewable Energy Roadmap. Renewable energy is continuing to support economic growth through investment. The U.K. has made good progress against the 15% target set out in the 2009 EU Renewable Energy Directive. Building on this ambitious targets have been set out for 2020. The Government has set out a Delivery Plan for the creation of renewable technologies. Their modelling indicates16 GW of offshore wind by 2020, and 39 GW by 2030. New markets need to be created for renewable heat. This is seen as a long-term task as decarbonisation is expected to steadily increase during the second part of the decade.	The DPD should put in place the market framework which enables strong continued investment. Alternative renewable energy resources need to be promoted.
The UK Low Carbon Transition Plan (2009)	 The UK Low Carbon Transition Plan sets out how the UK will meet the Climate Change Act's legally binding target of 34 percent cut in emissions on 1990 levels by 2020. It also seeks to deliver emissions cuts of 18% on 2008 levels. The main aims of the Transition Plan include the following: Producing 30% of energy from renewables by 2020; Improving the energy efficiency of existing housing; Increasing the number of people in 'green jobs'; and Supporting the use and development of clean technologies. 	The DPD should seek to support the aims of the UK Low Transition Plan by promoting renewable energy provision in the DPD area; maximising the energy efficiency of new housing, employment and services; helping facilitate the growth of green jobs and supporting the development of environmental technologies locally.
National Planning Policy Framework (2012)	Replacing 'Planning and Climate Change: Supplement to PPS1', the policy sets out the Government's planning policies for England and is a framework for local policies and how they should be applied. In response to the UN resolution 24/187, the framework performs a sustainable development role (economic, social and environmental) in the planning system, outlining 12 core planning principles for plan and decision making, including - Meeting the challenge of climate change, flooding and coastal change; Adoption of proactive strategies to mitigate and adapt to climate change in line with the objectives and provisions of the Climate Change Act 2008, taking full consideration of flood risk, coastal change and water supply and demand. Support low carbon future by helping to increase the use of renewable and low carbon sources in line with the National Policy Statement for Renewable Energy Infrastructure. Seeks to ensure that all types of flood risk is taken into account ,over the long term, at the planning process to avoid inappropriate development in areas at risk of flooding, and to direct development away from areas of highest risk Under the principle of 'promoting healthy communities' local and neighbourhood plans should identify community green spaces of particular importance to them, ensuring any development of these areas is ruled out in a majority of circumstances.	The DPD should encourage efficient design of new developments in line with the Governments zero carbon buildings policy and support renewable energy use and provision within the borough. The DPD should also facilitate climate change adaptation, such as a presumption against development in flood risk areas or increasing flood risk elsewhere, considerations regarding coastal change (in line with Integrated Coastal Zone Management), supporting a growth in green infrastructure and promoting the development of sustainable urban drainage systems and other measures. The DPD should seek to ensure development does not take place in flood risk areas, and does not increases flood risk in existing or potential (due to climate change) flood risk areas. It should also seek to ensure that new development proposals utilise the SFRA which has been carried out sub regionally, and apply the sequential/exception test where appropriate.
DfT An Evidence Base Review of Public Attitudes to Climate Change and Transport Behaviour (2006)	Summary report of the findings of an evidence base review investigating the research base on public attitudes towards climate change and transport behaviour.	The DPD has a role to play in influencing public behaviour in terms of facilitating the energy efficient design and construction of new buildings, changing travel patterns and reducing car use and improving green infrastructure.



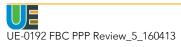
Policy / Plan / Programme	Main environmental / socio-economic objectives	How the PPP affects, or is affected by the Fareham LPR
DfT An Evidence Base Review of Public Attitudes to Climate Change and Transport Behaviour (2006)	Summary report of the findings of an evidence base review investigating the research base on public attitudes towards climate change and transport behaviour.	The DPD has a key role for influencing public behaviour in terms of changing travel patterns, reducing car use, and improving green infrastructure.
Public Attitudes Towards Climate Change and the Impact of Transport (2011)	This report summarises attitudes towards climate change in relation to transport. It shows that the levels of belief in and concern about climate change have been decreasing. The proportion of adults 'fairly concerned' about climate change has fallen from 81% in 2006 to 70% in 2010.	The DPD has a key role for influencing public behaviour in terms of changing travel patterns, reducing car use, and improving green infrastructure.
Carbon Trust: The Climate Change Challenge: Scientific Evidence and Implications (2005)	This report summarises the nature of the climate change issue. It explains the fundamental science and the accumulating evidence that climate change is real and needs to be addressed. It also explains the future potential impacts, including the outstanding uncertainties.	The DPD should promote development which contributes to a limitation of greenhouse gas emissions. It should also facilitate climate change adaptation, through supporting the sustainable management of flood risk areas, promoting design and layout which increases the resilience of the DPD area to climate change, facilitating a growth in green infrastructure and promoting the use of sustainable urban drainage systems.
Energy Saving Trust: Renewable Energy Sources for Homes in Urban Environments (2005)	Provides information about the integration of renewable energy sources into new and existing dwellings in urban environments. It covers the basic principles, benefits, limitations, costs and suitability of various technologies.	The DPD should encourage the incorporation of renewable energy provision into the design of new housing.
Government Office for the South East: Strategy for Energy Efficiency and Renewable Energy (2004)	The strategy seeks to encourage greater energy efficiency and the development of renewable energy sources over the short, medium and longer term.	The DPD should encourage efficient design of new development; support layout of development which reduces the need to travel and which encourages walking, cycling and public transport use; and support renewable energy provision.
Carbon Trust: The Climate Change Challenge: Scientific Evidence and Implications (2005)	This report summarises the nature of the climate change issue. It explains the fundamental science and the accumulating evidence that climate change is real and needs to be addressed. It also explains the future potential impacts, including the outstanding uncertainties.	The DPD should encourage efficient design of new development; support layout of development which reduces the need to travel and which encourages walking, cycling and public transport use; and support renewable energy provision. The DPD should also facilitate climate change adaptation, such as a presumption against development in flood risk areas, supporting a growth in green infrastructure and promoting the development of sustainable urban drainage systems.
South East Climate Change Partnership: Adapting to climate change: a checklist for development (2005)	The document, primarily aimed at developers, their partners, design teams, architects, surveyors and engineers, sets out a checklist and guidance for new developments to adapt to climate change. The aim is to future-proof developments and to build-in resilience to climate change impacts now and in the future.	The DPD should seek to facilitate effective climate change adaptation, including through a presumption against development in flood risk areas, promoting high quality green infrastructure networks and encouraging the incorporation of sustainable drainage systems.
Fareham Borough Council: Environmental Sustainability Strategy, Towards a Greener Fareham (2010)	The main purpose of the strategy is to set out the priority actions which the Borough Council, its partners in the statutory and business sectors and local residents need to take in the near future to ensure the future sustainability of the Borough. Sustainability, in this context, could be defined as enabling the current residents of the Borough to enjoy a better quality of life without compromising the quality of life for future generations	The DPD should seek to facilitate a limitation in greenhouse gas emissions to reflect national targets for climate change mitigation through encouraging modal shift, supporting appropriate locational policies for development, encouraging energy and resource efficiency and supporting renewable energy provision. The DPD should also facilitate climate change adaptation, including through a presumption against development in flood risk areas,

Policy / Plan / Programme	Main environmental / socio-economic objectives	How the PPP affects, or is affected by the Fareham LPR
	The strategy contains three main strands: • Reducing the carbon footprint of the Borough • Managing natural resources more effectively • Adapting to climate change	promoting high quality green infrastructure networks and encouraging the incorporation of sustainable drainage systems.
National Policy Statements (NPS): Renewable Energy Infrastructure NPS (July 2011)	It sets out the Government's policy (England and Wales) for delivery of major energy infrastructure, enabling the planning system to be rapid, predicable and accountable. This NPS, and in particular the policy and guidance on generic impacts and mitigation may be helpful to local planning authorities (LPAs) in preparing their local impact reports.	Any DPDs which include energy infrastructure within their scope should ensure that their applications, and any accompanying supporting documents, are consistent with the instructions and guidance in the Overarching NPS (see Material Assets theme), this technology specific NPS and any other NPSs (see Material Assets theme) that are relevant to the application in question.
National Policy Statements : Water Supply NPS* * This NPS has not yet been published in draft (2012).	It sets out the Government's policy for delivery of major infrastructure, relating to the mitigation of, and adaptation to, climate change. This NPS, and in particular the policy and guidance section on generic environmental impacts and mitigation, may be helpful to local planning authorities (LPAs) in preparing their local impact reports.	N/A
ECONOMIC FACTORS		
EU European Employment Strategy (1997, revised 2005)	The EES is designed as the main tool to give direction to and ensure co-ordination of the employment policy priorities to which Member States should subscribe at EU level.	The DPD should support the growth of jobs and employment across a range of sectors and should support existing jobs. The DPD should facilitate the provision of new educational and learning facilities to help improve skills and increase opportunities in the site allocations area and the surrounding area.
Europe 2020	 Europe 2020 is the EU's ten-year growth strategy. Five ambitious goals have been highlighting addressing five main issues: 1. Employment 2. Innovation 3. Education 4. Social inclusion 5. Climate/energy For the issue of employment a target has been set for 75% of 20-64 year-olds to be employed. 	The DPD should support the growth of jobs and employment across a range of sectors and should support existing jobs. The DPD should facilitate the provision of new educational and learning facilities to help improve skills and increase opportunities in the site allocations area and the surrounding area.
EU The Lisbon Strategy (2000, revised 2005)	The Lisbon Strategy was adopted in March 2000 and aims to make the EU the most dynamic and competitive economy by 2010. This strategy involves a range of policy areas, from research and education to environment and employment.	The DPD should support the growth of jobs and employment across a range of sectors and should support existing jobs. The DPD should facilitate the provision of new educational and learning facilities to help improve skills and increase opportunities in the site allocations area and the surrounding area.
National Planning Policy Framework (2012)	Replacing PPS1(Delivering Sustainable Development), the policy sets out the Government's planning policies for England and is a framework for local policies and how they should be applied. In response to the UN resolution 24/187, the framework performs a sustainable development role (economic, social and environmental) in the planning system, outlining 12 core planning principles for	Sustainable economic development which supports environmental improvements, improves community cohesion and enhances the vitality and vibrancy of urban and rural areas should be a central aim of the DPD.

Policy / Plan / Programme	Main environmental / socio-economic objectives	How the PPP affects, or is affected by the Fareham LPR
	plan and decision making, including - Building a strong competitive economy; NPPF highlights the Government's commitment to securing economic growth to create jobs and prosperity, ensuring the planning system does everything it can to	
	support sustainable economic growth. Local planning authorities should proactively meet development needs recognising potential barriers to invest (including infrastructure, housing and services) and regularly review land allocations.	
	Economic growth in rural areas should be supported to create jobs and sustainable new developments, including expansion of all types of businesses, diversification of agriculture, supporting tourism and retention of local services.	
	In drawing up local plans, local authorities should;	
	• Set out a clear economic vision and strategy for their area which positively and proactively encourages sustainable economic growth;	
	• Set criteria, or identify strategic sites, for local and inward investment to match the strategy and to meet anticipated needs over the plan period;	
	• Support existing business sectors, taking account of whether they are expanding or contracting and, where possible, identify and plan for new or emerging sectors likely to locate in their area. Policies should be flexible enough to accommodate needs not anticipated in the plan and to allow a rapid response to changes in economic circumstances;	
	• Plan positively for the location, promotion and expansion of clusters or networks of knowledge driven, creative or high technology industries;	
	Identify priority areas for economic regeneration, infrastructure provision and environmental enhancement; and	
	• Facilitate flexible working practices such as the integration of residential and commercial uses within the same unit.	
DfES Education and Skills: Delivering Results, A Strategy to 2006 (2002)	Objectives are to: give children an excellent start in education so that they have a better foundation for future learning; enable all young people to develop and to equip themselves with the skills, knowledge and personal qualities needed for life and work; and encourage and enable adults to learn, improve their skills and enrich their lives.	The DPD should encourage the provision of new educational and learning facilities to help improve skills and increase opportunities.
HM Treasury: Science & innovation investment framework 2004-2014 (2004)	Describes how the UK should attract the highest-skilled people and companies which have the potential to innovate turn innovation into a commercial opportunity.	The DPD should facilitate the provision of new educational and learning facilities to help improve skills and increase opportunities. The DPD also has the potential to attract new companies and higher skilled people through supporting the vitality and vibrancy of the wider area and facilitating a high quality local environment through appropriate land use, design and layout.
DEFRA Securing the Future - UK Government sustainable development strategy (2005)	Sets a broad-ranging policy agenda for achieving sustainable development in the UK. This includes topics related to helping people make better choices; sustainable consumption and production; climate change and energy; protecting natural resources and enhancing the environment; and creating sustainable communities.	The DPD, in addition to securing the provision of high quality employment, should facilitate the provision of new educational and learning facilities to help improve skills and increase opportunities.

Policy / Plan / Programme	Main environmental / socio-economic objectives	How the PPP affects, or is affected by the Fareham LPR
DfES 14-19 Education and Skills White Paper (2005)	Sets out proposals, which build on the strengths of the existing education system, designed to ensure that every young person masters functional English and maths before they leave education.	The DPD should facilitate the provision of new educational and learning facilities to help improve skills and increase opportunities in the area.
DfES Five Year Strategy for Children and Learners (2005)	Sets out the DfES skills and education strategy, seeking to address historic weaknesses and put a clear focus on children, learners, parents and employers, promoting personalisation and choice.	The DPD should facilitate the provision of new educational and learning facilities to help improve skills and increase opportunities in the area.
DfES Further Education: Raising Skills, Improving Life Chances (2005)	Seta out a commitment to develop a new approach to funding for 14-19 year-olds and to move to a position where more funding is driven directly by employer and learner choice.	The DPD should facilitate the provision of new educational and learning facilities to help improve skills and increase opportunities in the area.
DTI Technology Strategy - Developing UK Capability (2006)	Key goals are to: help leading sectors and businesses maintain their position in the face of global competition; stimulate those sectors and businesses with the capacity to be among the best in the world to fulfil their potential; ensure that the emerging technologies of today become the growth sectors of tomorrow; and combine all these elements in such a way that the UK becomes a centre for investment by world-leading companies.	The DPD should support the growth of Information & Communications Technology by encouraging and facilitating the expansion of high speed ICT networks across site allocations.
Partnership for Urban South Hampshire: Economic Development Strategy (2006)	The Economic Development Strategy has been prepared by PUSH to explain its commitment, approach and the activities it intends to undertake or encourage to enable the sub region to realise its economic potential and to encourage prosperity over the period 2006-2026. The Strategy focuses on four factors: 1. The skills and labour market 2. Enterprise, innovation and business support 3. Inward investment and business retention 4. Sites and premises	The DPD should facilitate development which will support sustainable economic growth through appropriate provision of development, supporting accessibility, supporting the growth of skills and education and protecting and utilising the borough's high quality environment.
GREEN INFRASTRUCTURE AND	ECOSYSTEMS SERVICES	
Green Infrastructure – Enhancing Europe's Natural Capital (2013)	 Green Infrastructure (GI) is identified as an investment priority. It is recognised as contributing to regional policy and sustainable growth in Europe. GI is seen as particularly important in urban environments. For the full potential of GI to be realised within the next budgetary timeframe (2014 to 2020) the modalities for using it must be established as soon as possible. The strategy's main elements are: Promoting Green Infrastructure in the main EU policy areas Supporting EU-level GI projects 	The DPD should seek to integrate GI in urban areas to create a sense of community and help combat social isolation. In order to revive industry, job markets and competitiveness the DPD should seek more innovative and sustainable ways of promoting economic activities
	 Supporting EU-level Gi projects Improving access to finance for GI projects Improving information and promoting innovation 	
Biodiversity and Ecosystem Services for the EU (2010)	Halting the loss of nature and biodiversity requires a broad commitment by nations, businesses and individual stakeholders. The plan identifies 20 targets to be achieved by 2020. The targets address the underlying causes of biodiversity loss, to reduce pressures on biodiversity, to safeguard biodiversity, to enhance the benefits provided by biodiversity to improve capacity.	The DPD should recognise that the link between ecosystems and employment, income and livelihoods.
Biodiversity 2020: A strategy for	 Provides a range of priorities and key actions including: A more integrated large-scale approach to conservation on land and sea 	The DPD should include measure which support or facilitate

Policy / Plan / Programme	Main environmental / socio-economic objectives	How the PPP affects, or is affected by the Fareham LPR
England's wildlife and ecosystems services (2011)	 Putting people at the heart of biodiversity policy A strategic approach to planning for nature within and across local areas Alignment of measures to protect the water environment with action for biodiversity Approaches to flood and erosion management that conserve the natural environment and improve biodiversity Reduce air pollution impacts on biodiversity targeted at the sectors that are the source of relevant pollutants 	implementation of the strategy.
UK National Ecosystem Assessment Follow-on, June 2014	 Main aims for national government departments: Incorporating the benefits that our ecosystem provide into policy development Ensuring impact assessments include implications for ecosystems Considering spatial consequences of policies on ecosystems 	The DPD can conduct impact assessments of planning decisions and policies on ecosystems. Support local staff training on the benefits of the Ecosystem Approach. Working with relevant partners to manage natural assets and support business development.
Green Infrastructure Guidance; Natural England	 The planning for green Infrastructure should occur at the evidence gathering stage of the planning process, so that green infrastructure response to character and place. The multi-functional nature of green infrastructure means that a number of development plan polices can support its implementation (e.g. Landscape policy, flood risk policy, open space policy). However an overarching policy should ensure green Infrastructure is priorities in planning decisions. The delivery of green infrastructure can come in the following forms: The protection, restoration and enhancement of existing green infrastructure, increasing functionality The creation of new green infrastructure The linking of green infrastructure assets. 	The DPD should promote the development of Green Infrastructure. A green infrastructure network should be outlined and then refined through stakeholdinger consolidation.
Biodiversity 2020: A progress report (2014) (gov.co.uk)	 This is a national strategy for England's wildlife and ecosystem services. It sets out ambitious targets to halt over all loss of biodiversity, support healthy and well functioning ecosystems and establish coherent ecological networks, with more and better places for nature for the benefit of wildlife and people. Some of the goals outlined include: Better wildlife habitats More, bigger and less fragmented areas for wildlife an increase in priority habitats by at least 200,000ha Managing and harvesting fish sustainably 	The DPD should support healthy well functioning ecosystems making the area a better place for nature for the benefit of wildlife and people.
Green Infrastructure Strategy for the Partnership for Urban South Hampshire (2010)	 The aims of the strategy are to: Identify sub-regional strategic initiative and project proposals to provide a high quality of life for the people who live and work in the sub-region Seek to maximise multifunctional use of open space and natural spaces for a range of benefits including biodiversity, climate change, the production of food, economic invest, recreation and well-being Promote connectivity of all types of green space at a range of scales Provide a key element of the sub-region's mitigation strategy in relation to the Habitats regulations 	The DPD should identify areas for green infrastructure that provide the highest quality of life to the residents in the area.
Local Plan Part 3: The Draft Welborne Plan (2013)	The Vision Statement for Welborne seeks to ensure its 'spirit, character and form are inspired by its landscape setting'. Therefore one key aim is to create a new	The DPD should seek to promote open space and green space to be in residents' everyday lives By creating a green corridor network



Policy / Plan / Programme	Main environmental / socio-economic objectives	How the PPP affects, or is affected by the Fareham LPR
	garden community to try and bring everyone closer to the natural environment. The GI strategy provides the opportunity to ensure that every household is within 200m of an open space. The new green corridor network will pass through open down land with significant long distance views.	residents and visitors can have a choice off spaces to reach their homes, jobs and sustainable transport points.
HEALTH		
EC Together for Health: A Strategic Approach for the EU 2008-2013 (2007)	Building on current work, this Strategy aims to provide an overarching strategic framework spanning core issues in health as well as health in all policies and global health issues.	The DPD should support the provision of new health, sporting, leisure and recreational facilities within site allocations and support layouts which encourage walking, cycling and more active lifestyles. The DPD should also ensure the provision of high quality, well located and affordable housing appropriate for local residents' needs.
National Planning Policy Framework (2012)	Replacing PPG17 (Planning for Open Space, Sport and Recreation), the policy sets out the Government's planning policies for England and is a framework for local policies and how they should be applied. In response to the UN resolution 24/187, the framework performs a sustainable development role (economic, social and environmental) in the planning system, outlining 12 core planning principles for plan and decision making, including – Promoting healthy communities; The framework sets out open space, sport and recreation considerations for neighbourhood planning bodies These include an assessment of needs and opportunities; setting local standards; maintaining an adequate supply of open space and sports and recreational facilities; planning for new open space and sports and recreational facilities; and planning obligations. Local and neighbourhood plans should identify community green spaces of particular importance (including recreational and tranquillity) to them, ensuring any development of these areas is ruled out in a majority of circumstances.	The DPD should support the provision and protection of new sporting, leisure, recreational facilities, public rights of way and National trails in the borough and help facilitate enhancements to sub regional multifunctional green infrastructure networks (Local Green Spaces).
DCMS & Strategy Unit: Game Plan: A Strategy for delivering Government's sport and physical activity objectives (2002)	The Government's long term vision for sport and physical activity by 2020 is to increase significantly levels of sport and physical activity, particularly among disadvantaged groups; and to achieve sustained levels of success in international competition.	The DPD should support the provision of new sporting, leisure and recreational facilities in the borough and promote the development of a high quality multifunctional green infrastructure network
A New Strategy for Sport: Consultation Paper (August 2014)	This paper highlights the fact that since 2012 the existing method for increasing sport participation has exhausted its potential for further growth. A new approach is needed which reflects current social, financial, attitudinal and technologies. Once a strategy is developed based on these realities it is more likely that the number of people playing sport and being physically active will increase.	The DPD should promote sport and physical activity as the power of sport extends across almost every area of government activity.
DoH Tackling Health Inequalities: A Programme for Action (2003)	Lays the foundation for meeting the government's targets to reduce the health gap on infant mortality and life expectancy by 2010. The Programme emphasises the need to improve health and the factors that contribute to health faster in disadvantaged areas than elsewhere.	The DPD should support the provision of new health, sporting, leisure and recreational facilities within the borough and support layouts which encourage walking, cycling and more active lifestyles. The DPD should also ensure the provision of high quality, well located and affordable housing appropriate for local residents' needs.
DoH Choosing Health: Making Healthy Choices Easier, White Paper (2004)	Sets out the key principles for supporting the public to make healthier and more informed choices in regards to their health. There is a particular focus on children and young people, and people from poorer communities.	The DPD should support the provision of new health, sporting, leisure and recreational facilities within the borough and support layouts which encourage walking, cycling and more active lifestyles. The DPD should also ensure the provision of high quality, well located and

Policy / Plan / Programme	Main environmental / socio-economic objectives	How the PPP affects, or is affected by the Fareham LPR
		affordable housing appropriate for local residents' needs.
DoH & Department for Work and Pensions Health and Safety Executive: Health, work and well- being - Caring for our future (2005)	Lays out a 'blueprint for change', so that work related illness and accidents can be avoided, but if not ensures people get fast treatment and that they can access occupational health when it is needed. It also puts the emphasis on creating healthy working environments.	The DPD should support the provision of new health, sporting, leisure and recreational facilities within the borough and support layouts which encourage walking, cycling and more active lifestyles. The DPD should also ensure the provision of high quality, well located and affordable housing appropriate for local residents' needs.
DoH Our health, our care, our say: a new direction for community services (2005)	Puts emphasis on moving healthcare into the community and will therefore have an impact on sustainable development considerations, including supporting local economies and how people travel to healthcare facilities.	The DPD should support the provision of new health, sporting, leisure and recreational facilities within the borough and support layouts which encourage walking, cycling and more active lifestyles. The DPD should also ensure the provision of high quality, well located and affordable housing appropriate for local residents' needs.
Forestry Commission: Trees and Woodlands - Nature's Health Service (2005)	Provides detailed examples of how the Woodland Sector (trees, woodlands and green spaces) can significantly contribute to people's health, well-being (physical, psychological and social) and quality of life. Increasing levels of physical activity is a particular priority.	The DPD should seek to support the development of a high quality multifunctional green infrastructure network, whilst recognising the benefits of woodland and new tree planting for health and wellbeing.
Sport England: Mission Possible: The South East Plan for Sport (2004)	 Setting out the regional action plan for sport, the plan aims to: Make the South East an active and successful sporting region Drive up participation levels in the South East by at least 1% year on year. Reduce the 'equity gap' Increase club membership Increase the number of people receiving coaching and tuition Increase the number and quality of leaders for sport Increase the number of people taking part in competition Contribute to England becoming the best sporting nation in the world by 2020 Establish a network of multi sport community clubs Disseminate best practice across the region Support innovation Encourage economic and environmental sustainability Put sport and active recreation at the heart of the planning process in the region Link whole sport plans to local delivery Maximise the positive impact of education in all its forms Use the natural resources of the region to increase participation Encourage informal active recreation All organisations involved in sport and active recreation to work in genuine partnership 	The DPD should support the provision of new sporting, leisure and recreational facilities in the borough and encourage increased activity levels through appropriate design and layout of development.
South East Regional Public Health Group: The South East England Health Strategy (2008)	 The strategy aims to improve the health of the South East's residents through six themes: Reducing health inequalities Promoting a sustainable region Promoting safer communities 	The DPD should support the provision of new health, sporting, leisure and recreational facilities in the borough and support layouts which encourage walking, cycling and more active lifestyles. The DPD should also ensure the provision of high quality, well located and affordable housing appropriate for local residents' needs.

Policy / Plan / Programme	Main environmental / socio-economic objectives	How the PPP affects, or is affected by the Fareham LPR
	 Increasing the positive relationship between employment and health Improving outcomes for children and young people Improving outcomes in later life For each of these strategic themes, a single aim, five objectives and a number of 	
	associated actions by which progress can be monitored have been identified.	
Fareham Borough Council: Fareham Cycle Strategy (2005)	 The Fareham Cycle Strategy seeks to encourage bicycle use in order to relieve traffic congestion and pollution in Fareham and encourage the use of bicycles for leisure to improve health and fitness. Taking account of the SUSTRANS proposals for safer routes to schools, Hampshire County Council's Headstart programme, proposed and existing cycling facilities in neighbouring districts and the wider objectives of the South East Hampshire Transportation Strategy, the strategy covers: Development of cycle tracks and lanes Provision of special facilities for cyclists Use measures such as Toucan crossings, advanced stop lines and road closure exemptions to provide special facilities and minimise danger to cyclists Provide more secure cycle parking Promotion of safe cycling Monitoring cycle accident data 	The DPD should encourage the development of a comprehensive, safe and accessible cycle network to facilitate cyclist-friendly development, and enable intermodality with other modes of transport.
HISTORIC ENVIRONMENT		
UNESCO World Heritage Convention (1972)	Aims of the Convention are: defining cultural and natural heritage; recognising the protection and conservation; understanding the value; and establishing 'the World Heritage fund'.	The protection and enhancement of cultural heritage assets and their settings should be a key consideration for the DPD.
Council of Europe: Convention on the Protection of the Architectural Heritage of Europe (1985)	Aims for signatories to protect their architectural heritage by means of identifying monuments, buildings and sites to be protected; preventing the disfigurement, dilapidation or demolition of protected properties; providing financial support by the public authorities for maintaining and restoring the architectural heritage on its territory; and supporting scientific research for identifying and analysing the harmful effects of pollution and for defining ways and means to reduce or eradicate these effects.	The protection and enhancement of cultural heritage assets and their settings should be a key consideration for the DPD. The DPD should support high quality design and appropriate layout of new development.
Council of Europe: The Convention on the Protection of Archaeological Heritage (Revised) (Valetta Convention) (1992)	The convention defines archaeological heritage and identifies measures for its protection. Aims include integrated conservation of the archaeological heritage, and financing of archaeological research and conservation.	Archaeological assets, both potential and realised should be provided with full consideration through the development of the DPD.
Council of Europe: European Landscape Convention (2006)	Aims to promote the protection, management and planning (including active design and creation of Europe's landscapes, both rural and urban, and to foster European co-operation on landscape issues.	The DPD should support development which protects, and where possible improves the landscape character of the DPD area. This should include augmenting historic landscapes.
DCMS Ancient Monuments and Archaeological Areas Act (1979)	An act to consolidate and amend the law retain to ancient monuments, to make provision of matters of archaeological or historic interest, and to provide grants by secretary of state to the Architectural Heritage fund.	Development affecting areas of archaeological resource will need to have due regard to this Act.

Main environmental / socio-economic objectives

Replacing PPS (Planning for the Historic Environment), the policy sets out the

and how they should be applied. In response to the UN resolution 24/187, the

framework performs a sustainable development role (economic, social and

Government's planning policies for England and is a framework for local policies

UE-0192 FBC PPP Review_5_160413 **Policy / Plan / Programme**

(2012)

National Planning Policy Framework

	 In antework performs a sustainable development role (economic, social and environmental) in the planning system, outlining 12 core planning principles for plan and decision making, including – Conserving and enhancing the historic environment; Local planning authorities should set out a positive strategy for the conservation and enjoyment of the historic environment, including heritage assets most at risk through neglect, decay or other threats. If any heritage asset is affected by a proposed development, planning applicants must supply relevant historical records and consult using appropriate expertise. The significance of any impact to heritage asset should be taken into account by the local authority. Deliberate neglect or damage to the asset should not be taken into account when assessing the impact of the development to the asset. Substantial harm to or loss of a grade II listed building, park or garden should be exceptional. Substantial harm to or loss of designated heritage assets of the highest significance, notably scheduled monuments, protected wreck sites, battlefields, grade I and II* listed buildings, grade I and II* registered parks and gardens, and World Heritage assets of archaeological interest that are demonstrably of equivalent significance to scheduled monuments, should be considered subject to the policies for designated heritage assets. Where a proposed development will lead to substantial harm to a designated heritage asset, local authorities should refuse consent unless the development meets one of the exception criteria outlined in the framework. To enhance or better reveal their significance, Local planning authorities should look for opportunities within Conservation Areas, World Heritage Sites and within the setting of heritage assets. Proposals that preserve the setting, reveal the significance of the asset or make a positive contribution should be treated favourably. 	Archaeological assets, both potential and realised should be provided with consideration by the DPD, proportionate to their significance. The National Planning Policy Framework also requires local plans to include strategic policies for the conservation and enhancement of the historic environment, to contain a clear strategy for enhancing the built and historic environment and to identify land where development would be inappropriate, for instance because of its historical significance.
Planning (Listed Buildings and Conservation Areas) Act (1990)	An act to consolidate certain enactments relating to special controls in respect of buildings and areas of special architectural or historic interest with amendments to give effect to recommendations to give effect to recommendations of the Law Commissions.	Development affecting listed buildings and conservation areas will need to have due regard to this Act.
Heritage Protection for the 21 st Century: White Paper (2007) and Heritage Protection Bill (2008)	Sets out a vision of a unified and simpler heritage protection system, which is easier to understand and use, and is more efficient, accountable and transparent. Also aims to increase the opportunities for public involvement and community engagement within the heritage protection system.	The DPD should aim to increase awareness and understanding of the historic environment through facilitating the protection of assets, enhancing their settings and encouraging walking, cycling and improvements to the public realm. The DPD should also aim to facilitate greater public engagement with the heritage protection system.
The Historic Environment in Local Plans: Good Practice Advice Note	Provides guidance on incorporating heritage considerations into Local Plan making and sustainability appraisal, including:	The DPD should aim to increase awareness and understanding of the historic environment through facilitating the protection of assets,



Policy / Plan / Programme	Main environmental / socio-economic objectives	How the PPP affects, or is affected by the Fareham LPR
(Historic England, 2015)	 Gathering evidence Application of evidence Strategic policies for the conservation of the historic environment Identifying inappropriate development Development Management Policies for the historic environment Site Allocations Planning across boundaries Cumulative impact Section 106 agreements Infrastructure Delivery Plans Supplementary Planning Documents (SPDs) Strategic Environmental Assessments (SEA)/ Sustainability Appraisals (SA) Neighborhood Plans 	enhancing their settings and encouraging walking, cycling and improvements to the public realm. The DPD should also aim to facilitate greater public engagement with the heritage protection system.
DCMS The Historic Environment: A Force for Our Future (2001)	Sets out how the historic environment holds the key to: an inspiring education resource; more attractive towns and cities; a prosperous and sustainable countryside; world class tourist attractions; and new jobs.	The protection and enhancement of cultural heritage assets and their settings should be a key consideration for the DPD.
English Heritage and CABE: Buildings in Context: New Development in Historic Areas (2002)	Aims to stimulate a high standard of design when development takes place in historically sensitive contexts by showing 15 case studies in which achievement is far above the ordinary and trying to draw some lessons both about design and about the development and planning process, particularly regarding building in sensitive locations.	Development in areas of sensitivity for their historic environment value should have due regard to this document.
English Heritage and CABE: Guidance on Tall Buildings (2003)	Provides advice and guidance on good practice in relation to tall buildings in the planning process and to highlight other related issues which need to be taken into account, i.e. where tall buildings would and would not be appropriate.	Provision for tall buildings (if they are proposed) should have regard to this guidance document.
ODPM Secure and Sustainable Buildings Act (2004)	Amends the Building act, and others, with regard to sustainable construction practices and conservation of historic buildings. Also states the general nature of security provisions which should be in place at the construction stage and beyond.	The protection and enhancement of cultural heritage assets and settings should be a key consideration for the DPD.
English Heritage: Conservation Principles for the Sustainable Management of the Historic Environment	This English Heritage document sets out the framework for the sustainable management of the historic environment. This is presented under the following six headline 'principles': Principle 1: The historic environment is a shared resource Principle 2: Everyone should be able to participate in sustaining the historic environment Principle 3: Understanding the significance of places is vital Principle 4: Significant places should be managed to sustain their values Principle 5: Decisions about change must be reasonable, transparent and consistent Principle 6: Documenting and learning from decisions is essential.	The DPD should seek to ensure that the principles set out in the document are reflected by new development.

Policy / Plan / Programme	Main environmental / socio-economic objectives	How the PPP affects, or is affected by the Fareham LPR
HOUSING		
EU Sustainable Development Strategy (2006)	This Strategy identifies key priorities for an enlarged Europe to focus on up to 2010. This includes climate change and clean energy, sustainable transport, sustainable protection and consumption, health, better use of natural resources, social inclusion and fighting global poverty. It aims to achieve better policy integration in addressing these challenges, and to ensure that Europe looks beyond its boundaries in making informed decisions about sustainability.	The DPD should support the development of energy efficient, environmentally sustainable housing which both limits short term impacts during construction and limits longer term impacts on a range of environmental receptors. New residential development should also support community cohesion and residents' wellbeing.
Review of the EU Sustainable Development Strategy (EU SDS) – Renewed Strategy	 The strategy considers 7 key priority challenges, the majority of which are based around actions for the commission and Member States: 1. Climate change and clean energy 2. Sustainable transport 3. Sustainable consumption & production 4. Conservation and management of natural resources 5. Public Health 6. Social inclusion, demography and migration 7. Global poverty and sustainable development challenges Actions for sustainable transport require local authorities to develop and implement urban transport plans and systems considering closer co-operation between cities and surrounding regions. 	The DPD should implement urban transport plans and systems which consider cooperation between local towns and cities.
DTI Draft Strategy for Sustainable Construction (2006)	"Themes for Action" include: re-use existing built assets; design for minimum waste; aim for lean construction; minimise energy in construction; minimise energy in building use; avoid polluting the environment; preserve and enhance bio- diversity; conserve water resources; respect people and their local environment; and set targets (benchmarks & performance indicators).	The DPD should support the development of energy efficient, environmentally sustainable housing which both limits short term impacts during construction and limits longer term impacts on a range of environmental receptors. New residential development should also support community cohesion and residents' wellbeing.
HM Treasury: Barker Review of Housing Supply, Delivering Stability: Securing our Future Housing Needs (2004)	Government objectives include: to achieve improvements in housing affordability in the market sector; a more stable housing market; location of housing supply which supports patterns of economic development; and an adequate supply of publicly-funded housing for those who need it.	The DPD should ensure the provision of high quality, well located and affordable housing appropriate for local residents' needs.
DCLG Code for Sustainable Homes: A Step Change in Sustainable Home Building Practice (2006)	Aims to measure sustainability of new homes according to a set of criteria which have been developed from the Building Research Establishment (BRE) EcoHomes Standard; the Code has six levels set by a scoring system, whereby points are given for achieving certain levels of sustainability. Compliance requires meeting minimum standards for water efficiency, with additional points awarded for meeting standards relating to surface water run-off and pollution.	The DPD should support as high Code for Sustainable Homes ratings as possible for new housing development.
National Planning Policy Framework (2012)	 Replacing PPS3 (Housing), the policy sets out the Government's planning policies for England and is a framework for local policies and how they should be applied. In response to the UN resolution 24/187, the framework performs a sustainable development role (economic, social and environmental) in the planning system, outlining 12 core planning principles for plan and decision making, including – Delivering a wide choice of high quality homes; and Requiring good design; Local planning authorities must significantly boost the supply of housing through; Affordable and meeting needs of the market, identifying accessible sites for 5, 	The DPD should ensure the provision of high quality, well located and affordable housing appropriate for the market's needs and in line with a housing strategy based on a housing trajectory.

Policy / Plan / Programme	Main environmental / socio-economic objectives	How the PPP affects, or is affected by the Fareham LPR
	 6-10 and 11-15 years worth of housing/growth. Illustrating the expected rate of housing delivery through a housing trajectory and set out a strategy. Deliver high quality housing, widen opportunities for home ownership and create sustainable inclusive and mixed communities. Making allowance for windfall sites on the basis that such sites are consistently available. Resisting inappropriate development of residential gardens. Avoid isolated country homes unless they were truly outstanding or innovative in design or enhance the surroundings. Sustainable development in rural areas housing should be located where it will enhance or maintain the vitality of rural communities. The Government attaches great importance to the design of the built environment and it is a key aspect of sustainable development. Planning policies and decisions should aim to ensure that developments: Will function well and add to the overall quality of the area, not just for the short term but over the lifetime of the development; Establish a strong sense of place, using streetscapes and buildings to create attractive and comfortable places to live, work and visit; Optimise the potential of the site to accommodate development, create and sustain an appropriate mix of uses (including incorporation of green and other public space as part of developments) and support local facilities and transport networks; Respond to local character and history, and reflect the identity of local surroundings and materials, while not preventing or discouraging appropriate innovation; Create safe and accessible environments where crime and disorder, and the fear of crime, do not undermine quality of life or community cohesion; and Are visually attractive as a result of good architecture and appropriate landscaping. 	
DCLG Homes for the future: more affordable, more sustainable (2007)	The Housing Green Paper outlines plans for delivering homes; new ways of identifying and using land for development; more social housing- ensuring that a decent home at an affordable price is for the many; building homes more quickly; more affordable homes; and greener homes - with high environmental standards and flagship developments leading the way.	The DPD should ensure the provision of high quality, well located and affordable housing appropriate for local residents' needs, whilst promoting high environmental standards.
DCLG Building a Greener Future: Policy Statement (2007)	This policy statement confirms the Government's intention for all new homes to be zero carbon by 2016 with a major progressive tightening of the energy efficiency building regulations - by 25% in 2010 and by 44% in 2013 - up to the zero carbon target in 2016.	The DPD should support as high Code for Sustainable Homes ratings as possible for new housing development.
South East Regional Housing Board: Regional Housing Strategy 2008- 2011 (2008)	The Regional Housing Strategy (RHS) is an updated version of that developed in 2005. It sets out the framework for how housing will be provided and funded across the South East from 2008 to 2011. The three main priorities of the s of the strategy are as follows:	The DPD should seek to provide a range of housing types and tenures in the development area, including affordable housing. It should also seek to ensure that new housing is high quality, energy efficient, and of is of high standard.

Policy / Plan / Programme	Main environmental / socio-economic objectives	How the PPP affects, or is affected by the Fareham LPR
	 Build more affordable homes; Bring decent housing within reach of people on lower incomes; and Improve the quality of new housing and of existing stock. Under these three priorities, the strategy seeks to the framework for addressing a number of issues. This includes related to tenure; type and size of housing; distribution; rural housing; decent housing; funding; accommodation for gypsies and travellers; delivery mechanisms; sustainable development; health and supporting vulnerable people. 	The DPD should also support improvements to (and access to) green infrastructure, and support high quality, and energy efficient design. The location of new development should support accessibility by sustainable modes of transport.
Fareham Borough Council: Homelessness Strategy (2007)	 The strategy, which covers the period 2007-10, sets out a strategy and action plan for people who are homeless or at risk of homelessness within Fareham. Its priorities are as follows: Maintaining and, if possible, further reducing, the current number of households in temporary accommodation. Further developing preventative measure to achieve a further reduction in homelessness applications by 20% and in homelessness acceptances by 10% by 2010. To reduce the use of Bed and Breakfast accommodation to nil by 2010. To reduce the number of evictions in Council and Housing Association properties by 50% by 2010 from a baseline of 2006/07. Further developing the private rented sector as a means of housing people threatened with homelessness. As part of the overall housing strategy, enabling the provision of 100 new units of affordable housing accommodation every year. Developing an inter agency awareness raising programme to improve understanding of housing and homelessness issues. Enabling the provision of a "clean and dry" facility for people recovering from the effects of substance misuse. Consider the need for emergency accommodation and advice centre for young people. Developing a supported lodgings scheme for young people and undertaking research to establish the scale of youth homelessness in the borough Reviewing and adapting procedures to improve information sharing between different parts of the housing service and external agencies. 	The DPD should ensure the provision of a wide range of high quality, well located and affordable housing appropriate for local residents' needs.
Fareham Borough Council: Housing Strategy 2009-2012 (2009)	 The overall aim of the Borough's Housing Strategy is to ensure that all of the residents of Fareham have access to a decent home which is affordable within their means. Under this aim, the key objectives of the strategy are: To facilitate the provision of additional affordable housing across all tenures within the borough thus working towards achieving a Balanced Housing Market; To reduce the level of homelessness and adopt measures which prevent it occurring; To support vulnerable people to access and maintain housing appropriate to 	The DPD should reflect the priorities of the housing strategy by supporting the development of high quality, well located and affordable housing appropriate for local residents' needs.

Policy / Plan / Programme	Main environmental / socio-economic objectives	How the PPP affects, or is affected by the Fareham LPR
	 their needs; To improve the standard of housing across all sectors; and To ensure that the development and management of housing contributes to the maintenance of a good quality environment and the development of sustainable communities. 	
Localism Act (2011)	 The Localism Bill shifts power from central government back into the hands of individuals, communities and councils. It includes five key measures that underpin the Government's approach to decentralisation: Community rights - Using new community rights, local community and voluntary bodies, and parish councils can nominate land and buildings for inclusion on a list of assets maintained by the local authority Neighbourhood planning - Parish and town councils or, where they exist, neighbourhood forums will lead the creation of neighbourhood plans, supported by the local planning authority. Housing - The Localism Act will let councils decide: how best to help homeless people, how to manage their housing waiting lists, the length of tenancy that best fits a household's needs and control of the revenue from council tenants. General power of competence - Councils will be able to work creatively to meet local needs, without having to wait for agreement from central government. Empowering cities and other local areas - The Localism Act empowers major cities and other local authorities to: develop their areas, improve local services and increase their competitiveness. We expect the powers to commence by 	The DPD should reflect the greater local power, both within the community and in the councils, that the act provides.
LANDSCAPE	April 2012	
Council of Europe: European Landscape Convention (2006)	Aims to promote the protection, management and planning (including active design and creation of Europe's landscapes, both rural and urban, and to foster European co-operation on landscape issues.	The DPD should seek to protect, and where possible improves the landscape character of the area. This should include augmenting historic landscapes. Similarly it should seek to reduce the impact of traffic and transport infrastructure on landscape quality.
Hampshire Integrated Character Assessment 2011	Updates and builds upon the Hampshire Landscape: A Strategy for the Future (2000), and address landscapes, townscapes and seascapes at a local and strategic scale.	The DPD should seek to protect, and where possible improves the landscape character of the area. This should include augmenting historic landscapes and promoting landscape scale environmental protection. Similarly it should seek to reduce the impact of traffic and transport infrastructure on landscape quality.
Hampshire Integrated Character Assessment (2011)	 This assessment complements local assessments by providing a strategic overview. It takes into consideration: Landscape character Landscape types Townscape assessments 	The DPD should seek to protect, and where possible improves the landscape character of the area. This should include augmenting historic landscapes and promoting landscape scale environmental protection. Similarly it should seek to reduce the impact of traffic and transport infrastructure on landscape quality.
South Downs Joint Committee: The	The plan is the statutory Management Plan for the nationally designated and	The DPD should seek to reflect the ambitions of the Management

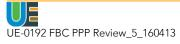


Policy / Plan / Programme	Main environmental / socio-economic objectives	How the PPP affects, or is affected by the Fareham LPR
South Downs Management Plan 2008-13 (2008)	 protected landscape of the South Downs. The plan sets out ten ambitions for the South Downs, including, 1. An unspoilt landscape of the highest quality and diversity; 2. An historic and cultural heritage valued by local people and visitors and benefiting future generations; 3. A tranquil landscape with extensive dark night skies; 4. A landscape rich in wildlife, with extensive swathes of interlinking habitat managed to maximise benefits for nature; 5. Unpolluted air, soil and water to allow the landscape and wildlife of the South Downs to be sustained, and reduced CO₂ emissions that exceed government targets; 6. Sustainable management of the land supported by the necessary skills and expertise; 7. A buoyant local economy supported by, and directly contributing to the management of natural beauty and its enjoyment; 8. Wide ranging opportunities for countryside recreation and access respecting the natural beauty of the South Downs; 9. Sustainable communities strongly linked to the locality, with the housing to support local needs and essential workers; and 	Plan and support the integrity of the South Downs National Park. Particular areas where the DPD can have an influence include the protection of landscape quality including landscape features; tranquillity; noise, air and light pollution; and improvement of sustainable access to the South Downs.
Partnership Management Plan: Shaping the future of your South Downs National Park (2014-2019)	 Widespread awareness and understanding of the South Downs. There are four main outcomes of the plan: Conserving and enhancing the land by effectively managing the negative impact of development and cumulative change Increase the capacity within the landscape for its natural resources, habitats and species to adapt to the impacts of climate change and other pressures A better connected network of habitats and increased population and distribution of priority species Enhanced condition and status of cultural heritage assets and their settings so they can contribute positively to local distinctiveness and sense of place 	The DPD should seek to reflect the ambitions of the Management Plan and support the integrity of the South Downs National Park. Particular areas where the DPD can have an influence include the protection of landscape quality including landscape features; tranquillity; noise, air and light pollution; and improvement of sustainable access to the South Downs.
MATERIAL ASSETS (INCLUDIN	G ENERGY AND WASTE)	
EC Sixth Environmental Action Programme 2002-2012 (2002)	Natural resources and waste (in particular recycling) has been identified as one of four priority areas for Europe. The EAP requires member states to achieve 22% of electricity production from renewable energies by 2010; to significantly reduce the volumes of waste generated and the quantity going to disposal; and to give preference to waste recovery and recycling.	European renewables targets should be considered by the DPD. The DPD should also seek to reduce the volume and quantity of waste generated, and promote reuse and recycling.
EC Seventh Environmental Action Programme (2013)	In the final assessment of the 6 th EAP it was concluded that . There was an unsustainable trend still persisting for natural resources and wastes. This EAP highlights the clear objective of protecting, conserving and enhancing the Unions	The DPD should adhere to the European targets. The DPD should protect, enhance and conserve natural capital through reducing quantity of waste generated and promoting reuse and recycling.

Policy / Plan / Programme	Main environmental / socio-economic objectives	How the PPP affects, or is affected by the Fareham LPR
	natural capital. Natural resources need to be managed sustainably to meet the 2020 goal. By 2020 at least 15% of degraded ecosystems should be restored.	
EC Directive on Electricity Production from Renewable Energy Sources (2001)	Seeking to promote renewable energy use in electricity production, the directive, which took effect in October 2001, sets national indicative targets for renewable energy production from individual member states. Whilst the overall target for the 15 original member states is for 22% of electricity to be produced from renewable sources, the target for the UK is 10%.	The DPD should encourage renewable energy provision in borough through helping to realise opportunities for new renewable energy facilities in the area and supporting an increase in microgeneration.
EC Renewable energy progress report (2015)	In the EU 25 countries are expected to meet their 2013/14 interim renewable energy targets. The renewables target has resulted in around 326 Mt of avoided CO2 emissions in 2012, rising to 388 Mt in 2013. This has led to a reduction in the EU's demand for fossil fuels. The EU is making good progress towards its 2020 goals, however the target will still be challenging.	The DPD should seek to reduce their CO2 emissions and promote the use of renewable energy.
EC Waste Framework Directive (1975, updated 2006)	Objective is the protection of human health and the environment against harmful effects caused by the collection, transport, treatment, storage and tipping of waste. Particular focus is placed on the re-use of recovered materials as raw materials; restricting the production of waste; promoting clean technologies; and the drawing up of waste management plans.	Sustainable waste management, including the provision of sites for localised recycling and reuse facilities, should be a key consideration for the DPD.
EC Waste Framework Directive (2008)	 The directive requires that waste be managed without endangering human health and harming the environment and most important without risk to water, air, soil, plants or animals. It introduces the 'polluter pays principle' and the 'extended producer responsibility'. Two recycling and recovery targets for 2020 are: 50% preparing for re-use and recycling of certain waste materials from households 70% preparing for re-use, recycling and other recovery of construction and demolition waste. 	The DPD should promote local recycling and reuse facilities. A waste prevention programme should also be considered.
EC Landfill Directive (1999)	Aims to prevent or reduce as far as possible negative effects on the environment, in particular the pollution of surface water, groundwater, soil and air, and on the global environment, including the greenhouse effect, as well as any resulting risk to human health, from the landfilling of waste, during the whole lifecycle of the landfill.	Sustainable waste management, including the provision of sites for localised recycling and reuse facilities, should be a key consideration for the DPD.
EC Landfill Waste (2015)	Land filling is the least preferable waste management option and should be limited. The objective of the Directive 1999 is to prevent or reduce as far as possible negative effects on the environment, especially on surface water groundwater, soil, air and on human health.	The DPD should discourage the use of landfills and promote sustainable waste management.
National Planning Policy Framework (2012)	Replacing MPS1 (Planning and Minerals), the policy sets out the Government's planning policies for England and is a framework for local policies and how they should be applied. In response to the UN resolution 24/187, the framework performs a sustainable development role (economic, social and environmental) in the planning system, outlining 12 core planning principles for plan and decision making, including – Facilitating the sustainable use of minerals; The framework sets out guidance for local mineral plans including: Identifying policies for existing and new sites of national importance, definition of Mineral	The DPD should, if relevant recognise the potential of former minerals sites for landscape and biodiversity/geodiversity-led restoration. It should also, where appropriate, aim to safeguard against the sterilisation of certain minerals resources and related infrastructure.

Policy / Plan / Programme	Main environmental / socio-economic objectives	How the PPP affects, or is affected by the Fareham LPR
	Safeguarding Areas so that locations of mineral sources are not sterilised by other developments, safeguarding of existing and planned mineral infrastructure (rail links, wharfage, storage, processing etc), environmental criteria to ensure there is not an unacceptable environmental impact and policies for reclaiming land and site aftercare.	
	The framework sets out the principles and the key planning policy objectives against which plans for minerals and decisions on individual applications should be made. These cover the areas of exploration, survey, safeguarding, protection of heritage and countryside, supply, bulk transportation, environmental protection, efficient use, and restoration.	
	Mineral planning authorities should plan for steady and adequate supply of aggregates by; preparing a Local Aggregate Assessment, participating in an Aggregate Working Party, making provision for land-won in mineral plans, take account of National and sub national guidelines, using landbanks as an indicator of supply, maintaining separate landbanks for specific qualities and making adequate provisions.	
	Mineral planning authorities should also: clearly distinguish between the three phases of development when planning on-shore oil and gas development, encourage underground gas and carbon storage, indicate areas of acceptable coal extraction and spoil sites and encourage capture and use of methane from coal mines.	
Cabinet Office: Waste Not, Want Not, A Strategy for tackling the waste problem (2002)	A study into how England's current waste management practices could be improved to reduce the current, and growing, waste problem.	Sustainable waste management, including the provision of sites for localised recycling and reuse facilities, should be a key consideration for the DPD.
DEFRA Waste and Emissions Trading Act (2003)	Sets out legislative provisions for waste (including waste sent to landfill, waste management in England and Wales, and recycling plans), and about penalties for non-compliance with schemes for the trading of emissions quotas.	Sustainable waste management, including the provision of sites for localised recycling and reuse facilities, should be a key consideration for the DPD.
DTI Energy White Paper: Our Energy Future – Creating a Low Carbon Economy (2003)	Sets out Government's long term energy policy, including requirements for cleaner, smarter energy; improved energy efficiency; reduced carbon emissions; and reliable, competitive and affordable supplies.	The DPD should support energy efficient layout and design in development and help facilitate the provision of localised renewable energy facilities.
DTI Sustainable Energy Act (2003)	Aims include increasing the use of renewable energy; cutting the UK's carbon emissions; maintaining the reliability of the UK's energy supplies; promoting competitive energy markets in the UK; and reducing the number of people living in fuel poverty.	The DPD should support energy efficient layout and design in development and help facilitate the provision of localised renewable energy facilities.
National Planning Policy Framework (2012)	Replacing PPS22 (Renewable Energy), the policy sets out the Government's planning policies for England and is a framework for local policies and how they should be applied. In response to the UN resolution 24/187, the framework performs a sustainable development role (economic, social and environmental) in the planning system, outlining 12 core planning principles for plan and decision making, including - Meeting the challenge of climate change, flooding and coastal change;	The DPD should have due regard to the NPPF principle (Meeting the challenge of climate change, flooding and coastal change) for renewable energy applications.
	Support low carbon future by helping to increase the use of renewable and low carbon sources in line with the National Policy Statement for Renewable Energy	

Policy / Plan / Programme	Main environmental / socio-economic objectives	How the PPP affects, or is affected by the Fareham LPR
	Infrastructure.	
UK Renewable Energy Strategy (2009)	The UK has committed to sourcing 15% of its energy from renewable sources by 2020 – an increase in the share of renewables from about 2.25% in 2008. The Renewable Energy Strategy sets out how the Government will achieve this target through utilising a variety of mechanisms to encourage Renewable Energy provision in the UK. This includes through streamlining the planning system, increasing investment in technologies and improving funding for advice and awareness raising.	The DPD should encourage renewable energy provision in the borough through helping to realise opportunities for new renewable energy facilities and supporting an increase in microgeneration.
Updated National Waste Planning Policy: Planning for Sustainable Waste Management, 2013	 Sustainable waste management is achieved through: Providing a framework for communities which makes them more responsible for their own waste Helping to secure the disposal of waste without endangering human health or damaging the environment Ensuring the design of new development supports sustainable waste management 	The DPD should take into account other local authorities and work together across neighbour waste planning authorities.
DEFRA Waste Strategy for England (2007)	Aims are to reduce waste by making products with fewer natural resources; break the link between economic growth and waste growth; re-use products or recycle their materials; and recover energy from other wastes where possible. Notes that for a small amount of residual material, landfill will be necessary.	Sustainable waste management, including the provision of sites for localised recycling and reuse facilities, should be a key consideration for the DPD.
Waste Management Plan for England (2013)	 The plan supersedes the Waste Strategy for England (2007). It is a non-site specific high level document which sets out to promote high quality recycling, the re-use of products and preparing for re-use activities. Measures to be taken to ensure that by 2020: At least 50% by weight of waste from households is prepared for re-use or recycled At least 70% by weight of construction and demolition waste is subjected to material recovery 	The DPD should promote recycling and re-use waste management options. A waste management plan should also be created.
DTI Micro Generation Strategy (2006)	Acknowledges that local authorities can be pro-active in promoting small-scale, local renewable energy generation schemes through "sensible use of planning policies".	The DPD should help facilitate the provision of localised renewable energy facilities.
Microgeneration Strategy (2011)	As the micro generation sector develops the Government is creating new financial incentives to up port the growth of small-scale renewable energy generation. However financial incentives alone will not guarantee growth in the renewable and low carbon energy sector because there are many financial barriers facing the sector. The Government, the industry and consumers need to continue to work together to identify and overcome these barriers.	The DPD should help facilitate the provision of localised renewable energy facilities. The DPD should take advantage of the financial incentives offered by the government.
Government Office for the South East: Strategy for Energy Efficiency and Renewable Energy (2004)	The strategy seeks to encourage greater energy efficiency and the development of renewable energy sources over the short, medium and longer term.	The DPD should encourage efficient design of new development; and help facilitate the provision of localised renewable energy provision.
Fareham Borough Council: Environmental Sustainability	The main purpose of the strategy is to set out the priority actions which the Borough Council, its partners in the statutory and business sectors and local	The DPD should encourage efficient design of new development; and help facilitate the provision of localised renewable energy provision.



Policy / Plan / Programme	Main environmental / socio-economic objectives	How the PPP affects, or is affected by the Fareham LPR
Strategy, Towards a Greener Fareham (2010)	residents need to take in the near future to ensure the future sustainability of the Borough. Sustainability, in this context, could be defined as enabling the current residents of the Borough to enjoy a better quality of life without compromising the quality of life for future generations The strategy contains three main strands: • Reducing the carbon footprint of the Borough • Managing natural resources more effectively • Adapting to climate change	Sustainable waste management, including the provision of sites for localised recycling and reuse facilities, should be a key consideration for the DPD.
National Policy Statements : Overarching National Policy Statement (NPS) for Energy (July 2011)	This Overarching National (England and Wales) Policy Statement for Energy (EN-1) is part of a suite of NPSs issued by the Secretary of State for Energy and Climate Change. It sets out the Government's policy for delivery of major energy infrastructure, enabling the planning system to be rapid, predicable and accountable. A further five technology-specific NPSs for the energy sector cover different types of energy infrastructure (see below NPSs). These are used in conjunction with this NPS where relevant to an application. This NPS, and in particular the policy and guidance section on generic environmental impacts and mitigation, may be helpful to local planning authorities (LPAs) in preparing their local impact reports.	This NPS is likely to be a material consideration in decision making on Energy infrastructure planning applications (that fall under the Town and Country Planning Act 1990 - as amended). NPS is a clear statement of Government objectives, crucial to meeting key goals on carbon emission reductions, energy security and affordability. All the energy NPSs have been subject to Appraisal of Sustainability (AoS) and Habitats Regulations Assessments (HRAs).
National Policy Statements : Fossil Fuel Electricity Generating Infrastructure NPS (July 2011)	It sets out the Government's (England and Wales) policy for delivery of major energy Infrastructure, enabling the planning system to be rapid, predicable and accountable. This NPS, and in particular the policy and guidance section on generic environmental impacts and mitigation, may be helpful to local planning authorities (LPAs) in preparing their local impact reports.	Any DPDs which include energy infrastructure within their scope should ensure that their applications, and any accompanying supporting documents, are consistent with the instructions and guidance in the Overarching NPS, the technology specific NPS and any other NPSs that are relevant to the application in question.
National Policy Statements : Renewable Energy Infrastructure NPS (July 2011)	It sets out the Government's (England and Wales) policy for delivery of major energy Infrastructure, enabling the planning system to be rapid, predicable and accountable. This NPS, and in particular the policy and guidance section on generic environmental impacts and mitigation, may be helpful to local planning authorities (LPAs) in preparing their local impact reports.	Any DPDs which include energy infrastructure within their scope should ensure that their applications, and any accompanying supporting documents, are consistent with the instructions and guidance in the Overarching NPS, the technology specific NPS and any other NPSs that are relevant to the application in question.
National Policy Statements : Gas Supply Infrastructure & Gas and Oil Pipelines NPS (July 2011)	It sets out the Government's (England and Wales) policy for delivery of major energy Infrastructure, enabling the planning system to be rapid, predicable and accountable. This NPS, and in particular the policy and guidance section on generic environmental impacts and mitigation, may be helpful to local planning authorities (LPAs) in preparing their local impact reports.	Any DPDs which include energy infrastructure within their scope should ensure that their applications, and any accompanying supporting documents, are consistent with the instructions and guidance in the Overarching NPS, the technology specific NPS and any other NPSs that are relevant to the application in question.
National Policy Statements : Electricity Networks Infrastructure NPS (July 2011)	It sets out the Government's (England and Wales) policy for delivery of major energy Infrastructure, enabling the planning system to be rapid, predicable and accountable. This NPS, and in particular the policy and guidance section on generic environmental impacts and mitigation, may be helpful to local planning authorities	Any DPDs which include energy infrastructure within their scope should ensure that their applications, and any accompanying supporting documents, are consistent with the instructions and guidance in the Overarching NPS, the technology specific NPS and any other NPSs that are relevant to the application in question.

Policy / Plan / Programme	Main environmental / socio-economic objectives	How the PPP affects, or is affected by the Fareham LPR
	(LPAs) in preparing their local impact reports.	
National Policy Statements : Nuclear Power Generation NPS (July 2011)	It sets out the Government's (England and Wales) policy for delivery of major energy Infrastructure, enabling the planning system to be rapid, predicable and accountable. This NPS, and in particular the policy and guidance section on generic environmental impacts and mitigation, may be helpful to local planning authorities (LPAs) in preparing their local impact reports.	Any DPDs which include energy infrastructure within their scope should ensure that their applications, and any accompanying supporting documents, are consistent with the instructions and guidance in the Overarching NPS, the technology specific NPS and any other NPSs that are relevant to the application in question.
National Policy Statements : Hazardous Waste	 This NPS (England only), and in particular the policy and guidance section on generic environmental impacts and mitigation, may be helpful to local planning authorities (LPAs) in preparing their local impact reports. The NPS covers; Construction of facilities in England where the main purpose of the facility is expected to be the final disposal or recovery of hazardous waste and the capacity is expected to be: in the case of the disposal of hazardous waste by landfill or in a deep storage facility1, more than 100,000 tonnes per year; in any other case, more than 30,000 tonnes per year. The alteration of a hazardous waste facility in England where the main purpose of the facility is the final disposal or recovery of hazardous waste and the alteration is expected to have the following effect: in the case of the disposal of hazardous waste by landfill or in a deep storage facility, to increase by more than 100,000 tonnes per year. 	N/A
POPULATION AND QUALITY O	F LIFE	
EU Sustainable Development Strategy (2006)	This Strategy identifies key priorities for an enlarged Europe to focus on up to 2010. This includes health, social inclusion and fighting global poverty. It aims to achieve better policy integration in addressing these challenges, and to ensure that Europe looks beyond its boundaries in making informed decisions about sustainability.	The DPD should support community cohesion through the provision of new educational, health, leisure and recreational facilities and by facilitating development which improves the public realm, promotes social inclusion and accessibility.
Review of the EU Sustainable Development Strategy (EU SDS) – Renewed Strategy	 The strategy considers 7 key priority challenges, the majority of which are based around actions for the commission and Member States: Climate change and clean energy Sustainable transport Sustainable consumption & production Conservation and management of natural resources Public Health Social inclusion, demography and migration Global poverty and sustainable development challenges Actions for sustainable transport plans and systems considering closer co-operation 	The DPD should implement urban transport plans and systems considering closer co-operation between cities and surrounding regions

Policy / Plan / Programme	Main environmental / socio-economic objectives	How the PPP affects, or is affected by the Fareham LPR
	between cities and surrounding regions.	
UN The Aarhus Convention (1998)	Links environmental rights and human rights. It establishes that sustainable development can be achieved only through the involvement of all stakeholders and links government accountability and environmental protection.	The DPD has the potential to promote development which improves community cohesion, enhances environmental quality and facilitates stakeholder involvement.
Social Exclusion Unit: Preventing Social Exclusion (2001)	The primary aims are to prevent social exclusion, and reintegrate people who have become excluded. Improvement is required in the areas of truancy, rough sleeping, teenage pregnancy, youth at risk and deprived neighbourhoods.	The DPD should support community cohesion through the provision of new educational, health, leisure and recreational facilities and by facilitating development which improves the public realm, promotes social inclusion and accessibility.
National Planning Policy Framework (2012)	 Replacing PPS12 (Local Spatial Planning) and PPG17 (Planning for Open Space, Sport and Recreation), the policy sets out the Government's planning policies for England and is a framework for local policies and how they should be applied. In response to the UN resolution 24/187, the framework performs a sustainable development role (economic, social and environmental) in the planning system, outlining 12 core planning principles for plan and decision making, including - Promoting healthy communities, and Supporting high quality communications infrastructure; The planning system can play an important role in facilitating social interaction and creating healthy, inclusive communities. Local planning authorities should create a shared vision with communities of the residential environment and facilities they wish to see. Local policies and decisions should therefore promote: Safe and accessible environments and developments. Opportunities for members of the community to mix and meet. Plan for development and use of high quality shared public space. Guard against loss of facilities. Ensure established shops can develop in a sustainable way Ensure integrated approach to housing and community facilities and services. Local and neighbourhood plans should identify community green spaces of particular importance (including recreational and tranquillity) to them, ensuring any development of these areas is ruled out in a majority of circumstances. The framework sets out open space, sport and recreation considerations for neighbourhood planning bodies These include an assessment of needs and opportunities; setting local standards; maintaining an adequate supply of open space and sports and recreational facilities; planning for new open space and sports and recreational facilities; planning obligations. Advanced, high quality communications infrastructure is essential for sustainable economic growth. The development of high spee	The DPD should have due regard to the NPPF 'promoting healthy community' and 'Supporting high quality communications infrastructure' principles.
	The NPPF states on page 17 that 'to deliver the social, recreational and cultural facilities and services that the community needs, planning policies and decisions should plan for the use of shared space and guard against unnecessary loss of	The DPD should support and diversify current and future social, recreational and cultural facilities and services.

Policy / Plan / Programme	Main environmental / socio-economic objectives	How the PPP affects, or is affected by the Fareham LPR
	valued facilities. Also to ensure that established facilities and services are retained and able to develop for the benefit of the community.'	
Cabinet Office: Reaching Out: An Action Plan on Social Exclusion (2006)	Sets out an action plan to improve the life chances of those who suffer, or may suffer in the future, from disadvantage. Guiding principles for action include: better identification and earlier intervention; systematically identifying 'what works'; promoting multi-agency working; personalisation, rights and responsibilities; and supporting achievement and managing underperformance.	The DPD should support community cohesion through the provision of new educational, leisure and recreational facilities and by facilitating development which improves the public realm, promotes social inclusion and accessibility.
Chief Secretary to the Treasury: Every Child Matters - Change for Children - Green Paper (2003)	Aims to ensure that every child has the chance to fulfil their potential by reducing levels of education failure, ill health, substance misuse, crime and anti-social behaviour.	The provision of new educational, leisure and recreational facilities should be a key consideration for DPD. The DPD should also support development which improves the public realm, reduces crime and the fear of crime and supports community cohesion.
EU Sustainable Development Strategy (2006)	This Strategy identifies key priorities for an enlarged Europe to focus on up to 2010, including social inclusion and fighting global poverty. It aims to achieve better policy integration in addressing these challenges, and to ensure that Europe looks beyond its boundaries in making informed decisions about sustainability.	Sustainable development should be the central consideration of the DPD. The DPD should support a limitation of deprivation in the area by: promoting development location and layout which improves accessibility to services, facilities and amenities; enhancing the local environment through appropriate land use, design and layout and incorporation of green infrastructure; facilitating the provision of new educational and learning facilities to help improve skills and increase opportunities; and supporting social inclusion.
ODPM Warm Homes and Energy Conservation Act (2000)	Requires the Government to develop and instigate a strategy to eradicate fuel poverty in England by 2016 and Wales by 2018.	The DPD should help facilitate the provision of affordable, high quality and energy efficient housing.
The green deal: guide to the Domestic Renewable Heat Incentive (2014)	The Domestic Renewable Head Incentive is a long-term Government financial support scheme for homeowners, social and private landlords to install renewable heating systems in their homes	The DPD should help facilitate the provision of affordable, high quality and energy efficient housing. The DPD should promote renewable energy resources.
ODPM Sustainable Communities: Building for the Future (2003)	Sets out a long-term programme of action for delivering sustainable communities in both urban and rural areas. It aims to tackle housing supply issues in the South East of England, low demand in other parts of the country, and the quality of our public spaces.	The DPD should support a limitation of deprivation in the area by: promoting development location and layout which improves accessibility to services, facilities and amenities; enhancing the local environment through appropriate land use, design and layout and incorporation of green infrastructure; facilitating the provision of new educational and learning facilities to help improve skills and increase opportunities; and supporting social inclusion.
Sustainable Communities Act 2007	The act was passed to 'promote the sustainability of local communities'. Power was given to the people to shape the future of their communities. Local communities submit proposals which they believe will improve the social, economic or environmental well-being of their local area.	The DPD have increased control of their areas and they should take advantage of this.
ODPM & Home Office: Safer Places: The Planning System and Crime Prevention (2004)	Practical guide to designs and layouts that may help with crime prevention and community safety, including well-defined routes, places structured so that different uses do not cause conflict, places designed to include natural surveillance and places designed with management and maintenance in mind.	The DPD should draw on this guide by promoting design and layout which improves perceptions of security and reduces crime and the fear of crime.
Home Office: Youth Justice - The next steps - companion document to	The key proposals are to: strengthen parenting interventions; improve understanding of trials and trial preparation; manage remandees better in the community; establish a simpler sentencing structure with more flexible	The provision of new educational, leisure and recreational facilities should be a key consideration for the DPD. The DPD should also support development which improves the public realm, reduces the

Policy / Plan / Programme	Main environmental / socio-economic objectives	How the PPP affects, or is affected by the Fareham LPR
Every Child Matters (2000)	interventions; run community intensive supervision and surveillance as the main response to repeat and serious offending while still having custody available; introduce a more graduated progression between secure, open and community facilities; and improve youth justice skills and organisation.	fear of crime and supports community cohesion.
DEFRA England's Trees, Woods and Forests - a Consultation Document (2006)	Government objectives include: to safeguard England's resource of trees, woods and forests for future generations; to protect the environmental resources of water, soil and air, and to protect and enhance biodiversity and landscapes, and cultural values; to ensure that woodlands and trees enhance the quality of life for those living in, working in, or visiting England; to encourage the development of new or improved market for sustainable woodland products and services where this will deliver identifiable public benefits, nationally or locally.	Appropriate planting and management of trees as part of a wider and improved green infrastructure network should be supported by the DPD.
Government Forestry and Woodlands Policy Statement (January, 2013)	 Main aims of the policy: Protecting trees, woods and forests which will be done by using £8.5 million of funding to do in-depth research into tree diseases Improving and sustaining valuable woodland assets so that they can contribute to economic growth Expanding woodland resources with the aim to deliver 12% woodland cover by 2060 Realising more of our woodlands' value Deliver strong arrangements that achieve better quality outcomes for the economy, people and nature 	The DPD should increase promotion of community involvement in the management of their local woodlands. Local authorities, businesses and communities are the best to decide their local priorities.
Countryside Agency: The Countryside in and Around Towns – A vision for connecting town and country in the pursuit of sustainable development (2005)	A vision for the landscape of urban/rural fringe environments and how to better manage these areas and make improvements. Key functions for the environment include: a bridge to the country; a gateway to the town; a health centre; a classroom; a recycling and renewable energy centre; a productive landscape; a cultural legacy; a place for sustainable living; an engine for regeneration; and a nature reserve.	The provision of a high quality multifunctional green infrastructure network should be a key aim for the DPD. This should support work already being carried out.
English Nature: Accessible Natural Green Space Standards in Towns and Cities: A Review and Toolkit for their Implementation (2003)	Aims to help Local Authorities develop policies which acknowledge, protect and enhance the contribution natural spaces make to local sustainability. Three aspects of natural space in cities and towns are discussed: their biodiversity; their ability to cope with urban pollution; ensuring natural spaces are accessible to everyone. The report aims to show how size and distance criteria can be used to identify the natural spaces which contribute most to local sustainability.	The DPD should seek to support the expansion of Accessible Natural Green Space and improve the quality of existing areas.
English Nature: Accessible Natural Green Space Standards in Towns and Cities: A Review and Toolkit for their Implementation (2003)	Aims to help Local Authorities develop policies which acknowledge, protect and enhance the contribution natural spaces make to local sustainability. Three aspects of natural space in cities and towns are discussed: their biodiversity; their ability to cope with urban pollution; ensuring natural spaces are accessible to everyone. The report aims to show how size and distance criteria can be used to identify the natural spaces which contribute most to local sustainability.	The DPD should seek to support the expansion of Accessible Natural Green Space and improve the quality of existing areas.
The Cultural Agenda South East England Cultural Consortium (2002)	 The regional Cultural Strategy seeks to Encompass the Region's shared memory, experience and identity; Include minority as well as majority interests; 	The DPD should support cultural activities in the borough through the appropriate provision of new and improved facilities, and improved accessibility to existing and new facilities elsewhere in the borough.

Policy / Plan / Programme	Main environmental / socio-economic objectives	How the PPP affects, or is affected by the Fareham LPR
	 Support the excellent as well as encouraging the wider and more inclusive participation; Value the traditional as well as the experimental; Emphasise lifelong learning and release individual creativity; and See cultural activity as fundamental to people's health, well-being and the quality of life in the Region. 	
Hampshire County Council: Hampshire Cultural Strategy (2003)	 Currently under review, the strategy aims to strengthen culture in the county through the following key objectives: Enable forward looking, innovative and creative cultures to flourish in the county; Encourage affordable and easy access to high quality cultural activities and facilities for all; Facilitate a recognition and understanding of the history of Hampshire and its people, in the context of the United Kingdom, European and world history; Ensure that the learning opportunities offered by cultural facilities and activities of Hampshire are fully utilised; Promote and encourage the sharing of the cultures of minority groups within the county; and Ensure that cultural activity plays an increasing role in the economy of the country in a sustainable way. 	The DPD should support cultural activities through the appropriate provision of new and improved facilities, and improved accessibility to existing and new facilities elsewhere in the borough.
Hampshire Strategic Partnership: Shaping our future together- the Hampshire Sustainable Community Strategy 2008-2018 (2008)	 The Sustainable Community Strategy sets out a vision for Hampshire over its ten year time period. The main themes and aims of the strategy are as follows: Safe and strong communities: a strong community spirit where people can get involved in what is going on and makes a positive contribution low levels of crime and antisocial behaviour, enabling people to go about their lives without fear safe roads Health and well-being: children have the best possible start in life people can expect a long and healthy life facilities for recreation and enjoyment and celebration of local culture vulnerable people are supported and protected older people are able to retain their independence Economic prosperity and lifelong learning: a good education a diverse range of training opportunities sufficient to develop skills opportunities for further learning attractive employment opportunities near to where people live an environment which supports business opportunity a range of housing that is affordable for local people 	With the borough-wide SCS (see below), the countywide SCS should be a key consideration for the development of the DPD. The DPD should seek to achieve a large degree of integration with the SCS.

Policy / Plan / Programme	Main environmental / socio-economic objectives	How the PPP affects, or is affected by the Fareham LPR
	 Environment, infrastructure and transport: cities, towns and villages where people enjoy living and are happy to bring up their children clean rivers and air protection from flooding accessibility to an outstanding countryside and coastline a comprehensive and well maintained infrastructure of roads and public transport across the county access to international gateways, London and the rest of the UK high quality, accessible and local public services providing value for money and responsive to communities needs 	
Network Fareham: A Sustainable Community Strategy for Fareham 2010-2020 (2009)	Fareham's Sustainable Community Strategy (SCS) has been developed by the Local Strategic Partnership, Network Fareham. It sets out the overarching vision for the borough and act as a framework for key agencies such as the Borough Council, County Council, Police, health services and the voluntary and community sector to work within in order to promote the social, environmental and economic wellbeing of the people of Fareham. The overall vision of the SCS is: "To improve the quality of life for all current and future residents by preserving all that is good about Fareham, whilst increasing prosperity and making it an even more inclusive, safe and attractive place to be." The SCS focuses on seven themes: Children and Young People; Community Engagement; Community Safety; Economic Development; Environment and Transport; Health and Well-being; and Housing.	The Fareham SCS should be central to the development of the DPD: The DPD should seek to achieve a large degree of integration with the SCS.
Fareham Borough Council: Independence, Access and Choice A Strategy For Older People In Fareham 2008 – 2013 (2008)	 The strategy seeks to improve the quality of life for older people in Fareham. The strategy has five main aims, as follows: Promote the independence of older people to enable them to lead active lives Help older people to maintain a healthy lifestyle Help older people to access services Ensure that agencies work in partnership to provide services which cut across narrow organisational priorities. Ensure that older people have a voice so that their views are taken into account. 	The DPD should seek to ensure the provision of services and facilities which meets the needs of older people and promote easy access to amenities both within borough.
Equality Act 2010* *Most of the provisions came into force in October 2010. Further provisions came into force in April 2011. Some provisions are outstanding (2012).	The Equality Act 2010 is the law which bans unfair treatment and helps achieve equal opportunities in the workplace and in wider society. The act replaced previous anti-discrimination laws with a single act to make the law simpler and to remove inconsistencies. The act protects everyone against unfair treatment, on the basis of protected characteristics: age, disability, gender reassignment, marriage and civil partnership, pregnancy and maternity, race, religion or belief, sex, and sexual orientation.	The DPD should seek to ensure provision of goods, services, facilities, public functions, the disposal and management of premises, education and associations, all meets the act's requirements.
SOIL		
DEFRA: Safeguarding our Soils: A	The Soil Strategy for England outlines the Government's approach to	The DPD should seek to limit the loss of the highest quality

Policy / Plan / Programme	Main environmental / socio-economic objectives	How the PPP affects, or is affected by the Fareham LPR
Strategy for England (2009)	safeguarding soils for the long term. It provides a vision to guide future policy development across a range of areas and sets out the practical steps that are needed to take to prevent further degradation of our soils, enhance, restore and ensure their resilience, and improve understanding of the threats to soil and best practice in responding to them. Key objectives of the strategy include:	agricultural land, support a reduction of soil loss and erosion, promote an improvement of soil quality, including a reduction of land contamination, and promote soil protection during the construction activities linked with new areas of development.
	Better protection for agricultural soils;	
	 Protecting and enhancing stores of soil carbon; 	
	 Building the resilience of soils to a changing climate; 	
	 Preventing soil pollution; 	
	Effective soil protection during construction and development; and	
	Dealing with the legacy of contaminated land	
National Planning Policy Framework (2012)	Replacing PPS7 (Sustainable development in rural areas), the policy sets out the Government's planning policies for England and is a framework for local policies and how they should be applied. In response to the UN resolution 24/187, the framework performs a sustainable development role (economic, social and environmental) in the planning system, outlining 12 core planning principles for plan and decision making, including conserving and enhancing the natural environment;	The DPD should seek to limit the loss of higher quality agricultural land and valued geology.
	The planning system should contribute and enhance the natural and local environment by;	
	 Protecting and enhancing valued landscapes, geological conservation interests and soils; 	
	Recognising the wider benefits of ecosystem services;	
	• Preventing both new and existing development from contributing to or being put at unacceptable risk from, or being adversely affected by unacceptable levels of soil, air, water or noise pollution or land instability; and	
	• Remediating and mitigating despoiled, degraded, derelict, contaminated and unstable land, where appropriate.	
	Planning policies and decisions should also ensure that:	
	• The site is suitable for its new use taking account of ground conditions and land instability, including from natural hazards or former activities such as mining, pollution arising from previous uses and any proposals for mitigation including land remediation or impacts on the natural environment arising from that remediation;	
	 after remediation, as a minimum, land should not be capable of being determined as contaminated land under Part IIA of the Environmental Protection Act 1990; and 	
	• adequate site investigation information, prepared by a competent person, is presented.	
	Plans and decisions should encourage effective use of brownfield sites and take	

Policy / Plan / Programme	Main environmental / socio-economic objectives	How the PPP affects, or is affected by the Fareham LPR
	into account the economic benefits of agricultural land when assessing development. The presence of best and most versatile agricultural land (defined as land in grades 1, 2 and 3a of the Agricultural Land Classification), should be taken into account alongside other sustainability considerations. Where significant development of agricultural land is unavoidable, local planning authorities should seek to use areas of poorer quality land (grades 3b, 4 and 5) in preference to that of a higher quality, except where this would be inconsistent with other sustainability considerations.	
Soils Lead Coordination Network: Soils and the Natural Heritage: a Vision by the Soils LCN for the Protection of the UK Soil Resource and Sustainable Use of Soils (2007)	 This document sets out the Soils Lead Coordination Network's vision for soil conservation. The "desired outcomes" of the vision are as follows: (i) Maintaining the diversity and biodiversity of UK soils; (ii) Controlling and when appropriate reversing loss of soil carbon and water-holding capacity; (iii) Reducing accelerated soil erosion and sediment transport into watercourses; and (iv) Ensuring appropriate status of soils in mitigation and remediation scenarios to control the impact of climate change. 	The DPD should seek to reflect the vision presented in the document by seeking to support a reduction of soil loss and erosion, promote an improvement of soil quality, including a reduction of land contamination, and promote soil protection during development.
WATER		
Water Framework Directive 2000/60/EC	This provides an overarching strategy, including a requirement for EU Member States to ensure that they achieve 'good ecological status' by 2015. River Basin Management Plans were defined as the key means of achieving this.	The DPD should seek to ensure that water quality is not negatively affected by planned developments, including regarding surface run- off during and after construction which could lead to a deterioration in quality of local watercourses.
The Water Act (2014)	This act makes provisions about the water industry. It highlights compensation for modification to abstract water; about main river maps; records of waterworks; for the regulation of the water environment; about the provision of flood insurance; about internal drainage boards and about Regional Flood and Coastal Committees	The DPD should regulate the water environment and promote sustainable use of water resources.
DTI Building a Better Quality of Life: A Strategy for More Sustainable Construction (2000, currently under review)	Encourages construction industry to adopt a more sustainable approach towards development; identifies ten Themes for Action, which include conserving water resources.	The DPD should support water efficiency, the use of sustainable urban drainage systems and appropriate layout to support water quality and quantity.
DEFRA The Water Environment (Water Framework Directive) (England and Wales) Regulations (2003)	Requires all inland and coastal waters to reach "good status" by 2015. This is being done by establishing a river basin structure within which demanding environmental objectives are being set, including ecological targets for surface waters.	The DPD should support development which reduces the frequency and severity of pollution events, limits the risk of flooding, improves water quality and facilitates water conservation and reuse.
National Planning Policy Framework (2012)	Replacing PPS23 (Planning and Pollution Control), the policy sets out the Government's planning policies for England and is a framework for local policies and how they should be applied. In response to the UN resolution 24/187, the framework performs a sustainable development role (economic, social and environmental) in the planning system, outlining 12 core planning principles for plan and decision making, including - Conserving and enhancing the natural	The DPD should treat potential pollution from new development as a material consideration, help realise opportunities for the remediation of contaminated The DPD should set out the criteria against which applications for potentially polluting developments will be considered in accordance with of NPPF.

Policy / Plan / Programme	Main environmental / socio-economic objectives	How the PPP affects, or is affected by the Fareham LPR
	 environment, and Meeting the challenge of climate change, flooding and coastal change; The planning system should contribute to and enhance the natural and local environment by: preventing both new and existing development from contributing to or being put at unacceptable risk from, or being adversely affected by unacceptable levels of soil, air, water or noise pollution or land instability. In preparing plans to meet development needs, the aim should be to minimise pollution and other adverse effects on the local and natural environment. Local planning authorities should adopt proactive strategies to mitigate and adapt to climate change, taking full account of flood risk, coastal change and water supply and demand considerations. Inappropriate development in areas at risk of flooding should be avoided by directing development is areas at risk of flood risk, but where development is necessary, making it safe without increasing flood risk, but where development is necessary, making it safe without increasing flood risk develop policies to manage flood risk from all sources, taking account of advice from the Environment Agency and other relevant flood risk management bodies, such as lead local flood authorities and internal drainage boards. Local Plans should apply a sequential, risk-based approach to the location of development to avoid where possible flood risk to people and property and manage any residual risk, taking account of the impacts of climate change, by: applying the Sequential Test; if necessary, applying the Exception Test; safeguarding land from development that is required for current and future flood management; using opportunities offered by new development to reduce the causes and impacts of flooding; and where climate change is expected to increase flood risk so that some existing development may not be sustainable in the long-term, seeking opportunities to facilitate the relocation	The DPD should seek to ensure development does not take place in flood risk areas, and does not increases flood risk in existing or potential (due to climate change) flood risk areas. It should also seek to ensure that new development proposals utilise the SFRA which has been carried out sub regionally, and apply the sequential/exception test where appropriate.
Environment Agency: Water Resources for the Future: A Strategy for England and Wales (2001, reviewed 2005)	housing, to more sustainable locations. Looks at the steps needed to manage water resources to the 2020s and beyond, with the overall aim of improving the environment while allowing enough water for human uses.	The DPD should promote development which limits the risk of flooding, improves water quality and facilitates water conservation and reuse.
Future Water: The government's water strategy for England	Sets out how they want the water sector to look by 2030. They aim to improve water resources for wildlife, humans and habitats. Their vision is for sustainable delivery of secure water supplies in a protected water environment.	The DPD should discourage water waste and promote the sustainable use of water resources.
Environment Agency: Building a Better Environment: A Guide for Developers (2006)	Guidance on addressing key environmental issues through the development process (focusing mainly on the issues dealt with by the Agency), including managing flood risk, surface water management, use of water resources,	The DPD should promote development which reduces the frequency and severity of pollution events, limits the risk of flooding, improves water quality and facilitates water conservation and reuse.



Policy / Plan / Programme	Main environmental / socio-economic objectives	How the PPP affects, or is affected by the Fareham LPR
	preventing pollution.	
Environment Agency: Building a Better Environment (2013)	Guidance on key environmental issues throughout the development process. It highlights the fact that developers need to consider the health of the environment when planning, designing and managing their construction. They give advice on issues including providing green infrastructure, sustainable construction and design, managing the risk of flooding and managing waste.	The DPD should promote development which reduces the frequency and severity of pollution events, limits the risk of flooding, improves water quality and facilitates water conservation and reuse. The DPD should promote knowledge regarding sustainable construction, climate change and ecosystem services.
Environment Agency: Groundwater Protection: Policy and Practice (2007)	The Environment Agency is the statutory body responsible for the protection and management of groundwater resources in England & Wales. The Environment Agency have set out a framework for the regulation and management of groundwater in a set of documents, collectively known as Groundwater Protection: Policy and Practice (GP3). In these documents the Environment Agency describe their aims and objectives for groundwater, their technical approach to its management and protection, the tools to be used and the policies and approach to the application of legislation. The documents also provide a route map to other policies, strategies, procedures and technical resources related to groundwater.	The DPD should seek to protect the quality and quantity of groundwater in the wider area through promoting development which reduces the frequency and severity of pollution events, limits the risk of flooding, improves water quality and facilitates water conservation and reuse. The presence of the Source Protection Zones in the east of the borough will require close management of surface water runoff to protect groundwater.
Groundwater Protection: polices and practice (GP3) Part 4 Draft for consultation	Sets how how to manage and protect groundwater. The aim is to bring benefits to land, wildlife, food risk manage and ensure wise resource use whilst reflecting the need to act to reduce climate change and its consequences.	The DPD should seek to protect the quality and quantity of groundwater in the wider area through promoting development which reduces the frequency and severity of pollution events, limits the risk of flooding, improves water quality and facilitates water conservation and reuse. The presence of the Source Protection Zones in the east of the borough will require close management of surface water runoff to protect groundwater.
POS, LGA: Planning Policies for Sustainable Building: Guidance for Local Development Frameworks (2006)	Recommends ways of integrating benchmarks for sustainable building into Local Development Frameworks. Includes a definition of sustainable building, covering design and construction practice, and water conservation techniques. These include water efficiency measures such as dual flush WCs, rainwater collection and greywater recycling, and a maximum standard for water use in hotels and offices.	The DPD should support water efficiency, the use of sustainable urban drainage systems and appropriate layout to support water quality and quantity.
Defra and Environment Agency, River Basin Management Plan South East River Basin District (2009)	The River Basin Management plan focuses on the protection, improvement and sustainable use of the water environment. This plan has been prepared under the Water Framework Directive, which requires all countries throughout the European Union to manage the water environment to consistent standards. The plan describes the river basin district, and the pressures that the water environment faces. It highlights what this means for the current state of the water environment, and what actions will be taken to address the pressures. It sets out what improvements are possible by 2015 and how the actions will make a difference to the local environment – the catchments, estuaries, the coast and groundwater. Of relevance to the DPD, the status and objectives for the Wallington River and River Meon have been established through the River Basin Management Plan.	The DPD should seek to support improvements to the area's water environment, including on the River Meon and Wallington River. In this context it should support development which reduces the frequency and severity of pollution events, limits the risk of flooding, improves water quality and facilitates water conservation and reuse.
River basin management plans (RBMP) (2014)	 They set out how to work together to improve the water system. For each district RBMPs set out: State of the water environment Pressures affecting the water environment 	The DPD should seek to support improvements to the area's water environment. In this context it should support development which reduces the frequency and severity of pollution events, limits the risk of flooding, improves water quality and facilitates water conservation

Policy / Plan / Programme	Main environmental / socio-economic objectives	How the PPP affects, or is affected by the Fareham LPR
	 Objectives for protecting and improving the water environment Actions or measures needed to achieve the objective. 	and reuse.
Partnership for Urban South Hampshire: PUSH Integrated Water Strategy (2008)	 The Strategy examines the options and risks, particularly in regard to water supply, water quality and impacts on European conservation sites, associated with the implementation of the policies for South Hampshire in the (then) draft South East Plan. This study takes forward recommendations made in the Integrated Water Management Overview commissioned in 2006. The aspects relevant to the Local Development Framework include related to the following: The sustainable housing agenda should continue to be promoted; Planning requirements for additional infrastructure should be clarified; Efforts should be made to identify the benefits of securing reductions in diffuse pollution and the locations where this would be most beneficial; The implications of the forthcoming Water Framework Directive should be examined; Improved planning for development in flood risk areas; Ensure that existing communities are satisfactorily protected from flooding; Seek to increase the Standard of Protection for new and existing communities; Review and update SFRAs; Establish a recording and monitoring strategy for surface water flooding and develop surface water and groundwater management plans as an effective response; Review critical infrastructure at risk of flooding; Develop coordinated sub-regional policies and guidance; LDF preparation to address water issues; The determination of planning applications should have greater regard to water management issues; and Increased working with partners. 	The DPD should seek to support the recommendations outlined by the strategy and secure their implementation through development.
Atkins, Environment Agency, Partnership for Urban South Hampshire: Partnership for Urban South Hampshire Strategic Flood Risk Assessment (2007)	A Strategic Flood Risk Assessment was completed for the PUSH area in December 2007. The document summarises the background and policy for the development of SFRAs, the guiding principles for undertaking a SFRA, the outputs of the SFRA and strategic flood risk management guidance for the various Local Planning Authorities in the PUSH area.	The DPD should have full regard to the outcome of the SFRA carried out locally. This will be a vital document to help the area adapt to increases in flood risk brought about by the effects of climate change. It should also seek to ensure that any development fully utilises the SFRA, and where appropriate the sequential and exception tests.
Environment Agency: East Hampshire Catchment Abstraction Licensing Strategy (2013)	This Licensing Strategy sets out how water resources are managed in the East Hampshire CAMS area. It provides information about where water is available for further abstraction and an indication of how reliable a new abstraction licence may be. The strategy was produced in February 2013 using evidence and information gathered during the Catchment Abstraction Management Strategy (CAMS) process which it supersedes. Through this process the Environment Agency considers the impact of abstraction at all flows. This helps to manage future abstraction more sustainably.	The DPD should seek to support sustainable water management and promote the sustainable use of water resources.

Policy / Plan / Programme	Main environmental / socio-economic objectives	How the PPP affects, or is affected by the Fareham LPR
	The document provides information on the geology and hydrology within the East Hampshire CAMS area and resource availability in terms of surface and groundwater and reliability of abstraction within the CAMS area. It also details how abstractions are managed within the CAMS area, including the principles that guide licence application assessment; the abstraction licence application process; opportunities for license trading; new authorisations and restoring sustainable abstractions.	
Southern Water: Water Resources Management Plan 2010-2035 (2009)	 The Water Industry Act 1991, as amended by the Water Act 2003, places a requirement on all water companies to prepare a Water Resources Management Plan (WRMP). The Water Resources Management Plan sets out how Southern Water proposes to ensure that there is sufficient security of water supplies to meet the anticipated demands of all its customers over the 25-year planning period from 2010 to 2035. It aims to address the following issues: Security of water supplies; New housing; Climate change; Energy use; Impacts of environment legislation; and Providing best value to customers 	The DPD should seek to support sustainable water management and promote the sustainable use of water resources.
Portsmouth Water: Water Resources Management Plan (2009)	 The Water Resources Management Plan for Portsmouth Water proposes the following actions: The development of a Farlington Washwater Recovery Plant by 2011/12. Initiating a Leakage Savings Programme which will reduce leakage levels from the current target of 29.7 Ml/d to a new target of 26.7 Ml/d by 2014/15. 	The DPD should seek to support sustainable water management and promote the sustainable use of water resources.
	 Instigating a promotional Water Efficiency Programme which will include sending cistern devices to all customers starting in 2010/11. The programme will be repeated on a five-yearly basis as the devices only have a short life expectancy. Beginning a 25 year programme of Compulsory Metering for all domestic households, where practicable, beginning in 2010/11. The Company plans a targeted programme which will minimise the overall costs of meter installation. Developing Additional Boreholes at Lavant and Brickkiln Water Treatment Works within the currently licensed abstraction limits by 2014/15 and continuing the development of Havant Thicket Winter Storage Reservoir for completion by 2021 Promoting a programme of Retrofit Fitting of Dual Flush Devices in toilets from 2015/16. 	

Policy / Plan / Programme	Main environmental / socio-economic objectives	How the PPP affects, or is affected by the Fareham LPR
Portsmouth Water Resource Management Plan (2014)	 Long term planning for the provision of public water supplies is a vital aspect for the security of water supply to customers whilst respecting the needs of the environment. The expectations of this plan are: Falling per capita consumption Falling leakage as a result of reductions in supply pipe leakage Taking into account longer term supply challenges including issues with climate change Meets the commitment to further work set out in the last Water Resources Management Plan 	The DPD should seek to support sustainable water management and promote the sustainable use of water resources.
National Policy Statements : Water Supply NPS* * This NPS has not been published in draft yet (2012).	It sets out the Government's policy for delivery of major infrastructure, relating to the mitigation of, and adaptation to, climate change. This NPS, and in particular the policy and guidance section on generic environmental impacts and mitigation, may be helpful to local planning authorities (LPAs) in preparing their local impact reports.	N/A
National Policy Statements : Waste Water NPS *This NPS is not in force (Consultation started 16 November 2010 and ended 22 February 2011 – not yet designated)	It sets out the Government's (England only, including national project in England) policy for the provision of major waste water infrastructure, enabling the planning system to be rapid, predicable and accountable. Major waste water infrastructure is defined as; • construction of waste water treatment plants which are expected to have a capacity exceeding a population equivalent4 of 500,000 when constructed; or • alterations to waste water treatment plants where the effect of the alteration is expected to increase by more than a population equivalent of 500,000 the capacity of the plant. Waste water (generally a mixture of domestic waste water from baths, sinks, washing machines and toilets, and waste water from industry. It will often also contain rainwater run-off from roofs and other impermeable surfaces). This NPS, includes a policy and guidance section on generic environmental impacts and mitigation.	N/A
River Hamble to Portchester Coastal Flood and Erosion Risk Management Coastal Defence Strategy – in development	The current approach to managing our coastline is made up of three tiers. The highest level tier is to produce a Shoreline Management Plan, which sets out high level policies across long sections of coastline over 100 years.	The DPD should support the delivery of the Coastal Defence Strategy, and individual schemes which it identifies as necessary.
River Hamble to Portchester Coastal Flood and Erosion Risk Management Strategy (2014)	Large parts within the Strategy area are already defended, however thecondition and remaining life of the defences and protection given by them are highly variable. This means there are large areas of lower lying land across Gosport and Fareham that are at risk of flooding. This strategy is made up of policies to defend against flooding and erosion.	The DPD should support the delivery of the Coastal Defence Strategy, and individual schemes which it identifies as necessary.

UE-0192 FBC PPP Review	5	160413
------------------------	---	--------

Policy / Plan / Programme	Main environmental / socio-economic objectives	How the PPP affects, or is affected by the Fareham LPR
	The North Solent Shoreline Management Plan was approved in 2010 and sets the policies along the coastline for Fareham. The second tier is to produce a strategy for a selected area of coastline. The strategy will define how to deliver these high level policies for smaller more local areas, and determine implementation plans for any required schemes that are technically, economically and environmentally sound. The third tier is for detailed design and delivery of schemes. The River Hamble to Portchester Coastal Flood and Erosion Risk Management Strategy will look at the high level policies set by the North Solent Shoreline Management Plan for this stretch of coastline and will determine the best approach for delivering the policies and implementing plans for any schemes that the strategy has identified as needed for this area. The strategy covers 50 km of coastline between the River Hamble (Hook Spit) in the West and Portchester in the East. The area is host to two major settlements, Gosport and Fareham, and includes a mixture of coastline features such as low eroding cliffs and shingle beaches on the open coast, and low lying estuarine floodplains within Portsmouth Harbour. The strategy works will be undertaken in 2 phases: Phase 1 is the Scoping phase, where work is done to assess and compile information which is required to develop a comprehensive, sustainable strategy that promotes technically, environmentally and economically sound defence measures for the coast. Phase 2 is the Development phase, where outputs of the scoping phase will be an agreed brief for the development phase. This will enable the project team to ensure a proportionate approach is taken to developing the strategy, ensuring all existing information of benefit can be utilised and developed, and any unnecessary works avoided. Work has begun on the Scoping phase of the strategy, which was due to be completed in August 2012.	

Appendix D: Baseline Data

Please see following pages.



This page is intentionally blank.

1 Accessibility and Transportation

1.1 Summary of Policy and Plan Review

- 1.1.1 European and UK transport policies and plans place emphasis on the modernisation and sustainability of the transport network. Specific objectives include reducing pollution and road congestion through improvements to public transport, walking and cycling networks and reducing the need to travel. National policy also focuses on the need for the transport network to support sustainable economic growth.
- 1.1.2 The PPPs highlight that congestion and poor air quality resulting from transport are key issues for a number of locations in the wider South Hampshire sub-region. Regional and local plans therefore focus on appropriate design, location and layout of development, increasing investment in infrastructure, improving the quality and accessibility of public transport, supporting walking and cycling, and enhancing road safety. The Hampshire Local Transport Plan 2011 to 2031 sets out the transport plan for the county.
- 1.1.3 Key policies outline that the use of public transport, cycling and walking should all be encouraged by creating more cycling networks, connecting and improving current links and networks, pedestrian proofing travel infrastructure, encouraging public transport use and discouraging single car use. New residential and employment development should be planned with good accessibility to transport services and facilities and walking and cycling networks. Transport planning should aim to minimise negative effects on the environment, and should be fully integrated with other areas of policy making, for example, economic development, energy and land-use planning.

1.2 Transportation Infrastructure

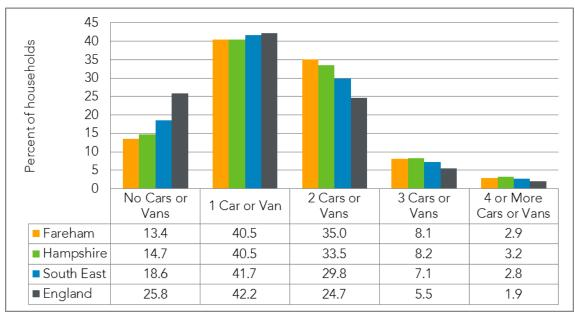
- 1.2.1 Fareham borough is easily accessed via Junctions 9 (west Fareham), 10 and 11 (east Fareham) of the M27 motorway, which provides good regional and national transport links via the Strategic Road Network, although junction 10 of the motorway is currently east-facing only and does not allow all-moves interchanges. The motorway junctions are all connected to the A27, which transects the borough east to west. The A32 offers connectivity to the eastern areas, crossing the borough in a north-south direction, joining the A27 in Fareham town centre. The north west of the borough can be accessed from the A27 via the A3051.
- 1.2.2 There are three rail stations in Fareham borough; one to the west of the borough in Swanwick, one in Fareham town centre and Portchester station in the east. Fareham rail station is located on the south coast rail route, and the town has direct trains to a range of destinations including London (Victoria and Waterloo), Portsmouth, Southampton, Brighton, Bristol and Cardiff. Fareham rail station and town centre are connected to Gosport town centre via the Eclipse Bus Rapid Transit service which runs along a disused rail line for part of the route.



- 1.2.3 The main regional airports are: Southampton Airport, which is approximately 24 kilometres (15 miles) from Fareham town centre and Bournemouth which is approximately 70km (43mi) away. Both Gatwick and Heathrow Airports are approximately 110km (68mi) away. Two international sea ports, Portsmouth European Ferryport and Southampton cruise liner and container port, are relatively close (11km/7mi and 22km/14mi, respectively). Figure 1.16 shows the area's road and rail network.
- 1.2.4 Fareham's local cycling strategy produced an action plan for the promotion of cycling and the development of cycle infrastructure⁴. As a result, there are extensive off the road routes in Locks Heath and Whitely, and a mix of on road and off road paths in the town centre. Various other routes are present on some link roads⁵. Additionally, Fareham borough is part of the National Cycle Network, which links cities all over the country by cycle routes. There is a network of public bridleways across the borough. Information on these routes and their locations is freely accessible via the Hampshire County Council website⁶.

1.3 Car Ownership, Commuting and Modal Share

1.3.1 However, these road, rail and air links mask potential accessibility issues in the future. Congestion on the local road network, particularly around Junctions 10 and 11 of the M27, is a major issue, and one which is likely to increase as current Local Plans (DSP and Welborne Plans) are implemented. Due partly to Fareham's relative affluence, car ownership in the borough is higher than regional and national averages – according to the latest data available, 86.6% of households in Fareham have access to a car or van, compared to 85.3% for Hampshire, 81.4% for the South East and 74.2% for England⁷ (2011 census data). The number of households owning two or more cars is also higher than regional and national averages; see Figure 1.1.



⁴ FBC (2005): Fareham Cycle Strategy 2005-2011. Accessed online [6/1/16] at:

⁷ Neighbourhood Statistics: <u>Car or Van Availability, 2011 (QS416EW) (2011)</u>. Accessed online [6/1/16].

https://www.fareham.gov.uk/pdf/planning/cyclestrategy.pdf)

⁵ FBC (2010): Fareham Cycle Map. Accessed online [6/1/16] at: <u>http://www.fareham.gov.uk/pdf/planning/cyclemap.pdf</u>

⁶ Mapping Hampshire's countryside, accessed online[6/1/16] <u>http://localviewmaps.hants.gov.uk/LocalViewmaps/Sites/ROWOnline/#</u>

Figure 1.1: Car ownership in Fareham (Source: Census, 2011)

1.3.2 This is reflected by travel to work data, where a higher proportion of the population travel by car to work than county, regional and national averages, and a lower proportion of people travel by public transport or walking⁸. However, higher than average numbers travel to work by bicycle, perhaps reflecting the quality and extent of cycle infrastructure highlighted in the previous section; see Figure 1.2.

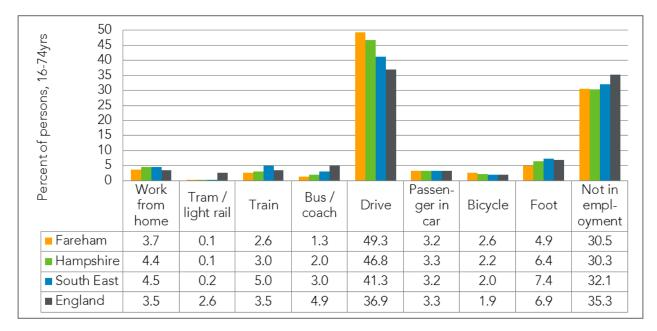


Figure 1.2: Modal share of journeys to work (Source: Census, 2011)

1.3.3 A large proportion of the working population (53% or 30,072 resident workers) travel to destinations outside of the borough for work, highlighting a trend of out-commuting from Fareham. The top five destinations for out-commuters in 2011 were Portsmouth (7,819), Winchester (4,943), Southampton (3,460), Eastleigh (3,206) and Gosport (2,878), as illustrated in Figure 1.3 and Figure 1.4°. Conversely, 24,674 workers in-commute to the borough, the principal sources being Gosport (7,090) and Portsmouth (4,223).

1.4 Traffic Flows

1.4.1 The Council commissioned specific model runs within the South Hampshire Sub-regional Transport Model (SRTM) to explore potential future growth in traffic associated with the Welborne Plan (the new community to the north of Fareham). The latest of these was prepared in December 2013 (MVA, 2013). The modelled scenarios include background traffic growth in the context of continuing development and prevailing economic conditions in the sub-region, together with the added traffic impacts of developing Welborne, to a future year of 2036. The model outputs thus represent an assessment of cumulative effects because the local

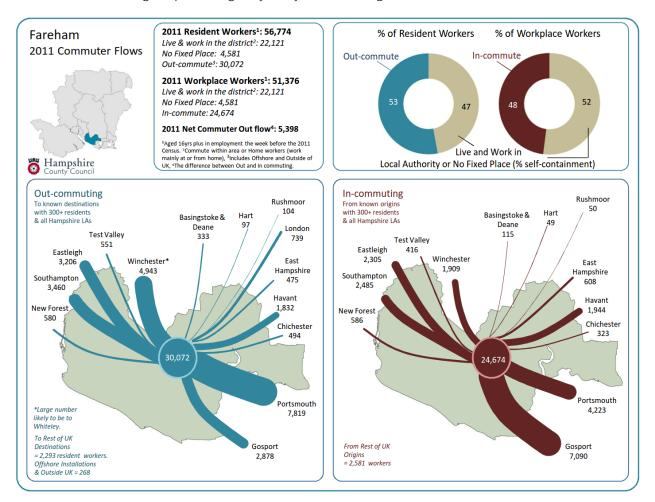
⁹ Hampshire Facts & Figures: Commuter Flows. Accessed online [6/1/16] at: <u>http://www3.hants.gov.uk/factsandfigures/figures-</u> economics/communterpatterns.htm



⁸ Neighbourhood Statistics: <u>Method of Travel to Work, 2011 (QS701EW) (2011)</u>. Accessed online [6/1/16].

development plan residential and employment targets of each borough/district in the subregion are included within the modelled baseline.

1.4.2 In early 2013 a re-validation exercise was undertaken on the SRTM with a prime objective to improve highway link flow validation on the strategic highway network including on the M27 in the vicinity to the proposed Welborne site. The re-validation work incorporated traffic data provided subsequent to original model development (2010) and advancements / best practice in the coding of specific highway and junction arrangements.





- 1.4.3 The SRTM model represents conditions up to the year 2036. Known developments and committed highway schemes are included within the models' reference case scenarios (2014, 2019, 2026, 2031 and 2036) to provide the most accurate representation of future year conditions. A list of the known developments and committed highway schemes included in the Reference Cases is provided in MVA 2013, Appendix B.
- 1.4.4 Welborne land use assumptions were defined by the Council as follows:
 - Year: 2036;
 - Dwellings: 6,500;
 - Employment: 112,00m2 (B1: 30,000 m2; B2: 35,000 m2; B8: 40,000 m2; A1: 7,000 m2);

Schools: four.

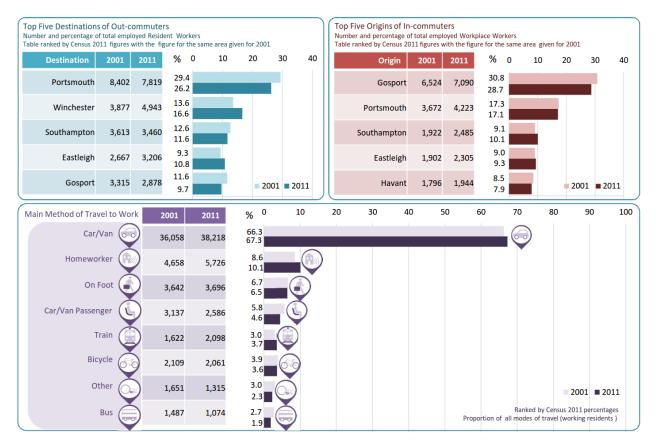


Figure 1.4: Commuter destinations and modes of transport (Source: Census, 2011)

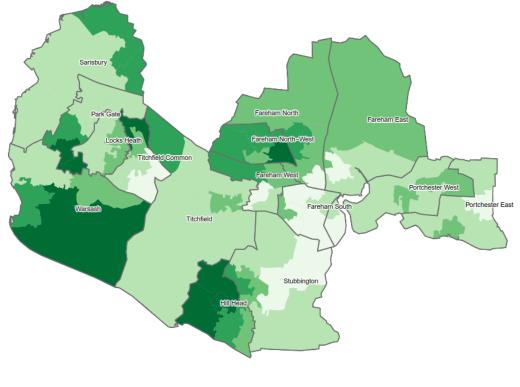
1.4.5 Highway and public transport assumptions for run 8b were:

- Year: 2036;
- Highway:
 - o Roundabout from M27 J10 onto A32,
 - o 4 Welborne site access on A32 (4 roundabouts),
 - o New on/off slips on M27 west of J10 and dumbbells under bridge,
 - o Additional lane SB through M27 underpass and signals on approach arm,
 - New WB off slip at J10 providing access to west of development (replacing existing off-slip with direct link to A32);
- Public transport:
 - o All existing A32 Bus services to divert in to Welborne,
 - o Bus Rapid Transit (BRT) from Welborne to Gosport,
 - o BRT from Welborne to Portsmouth via A27, and
 - o BRT from Welborne to Portsmouth via M27 J10 (Fast Track).

1.4.6 Run 8b outputs are compared against run1, which is a modelled representation of the changing baseline situation between 2010 and 2036. Figure 1.17 to Figure 1.20 illustrate the total AM peak baseline modelled traffic in 2036, flow changes predicted as a result of Welborne, flow changes at the M27 junction 9, and flow changes at the M27 junction 11, respectively.

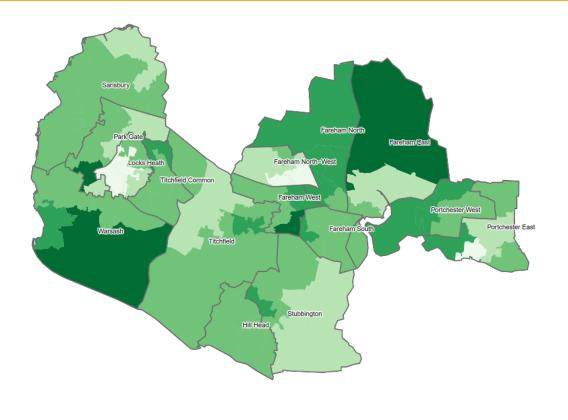
1.5 Spatial Context

1.5.1 Figure 1.5 to Figure 1.14 illustrate the spatial variability in accessibility to key services by walking, public transport and cycling from different parts of the borough, based on Census 2011 data (Singleton, 2014). The data are mapped as travel time to employment centres, GP, hospitals, primary and secondary schools, foodstores and town centres. In general terms the data show that travel times are shortest for residents in town and district centres, particularly for accessibility to employment centres, schools and foodstores, but this pattern is less uniform for access to health care facilities. Warsash, Hill Head, Fareham East and Fareham North are the locations which tend to have the longest travel times to key services. The development of Welborne will improve accessibility to a range of services (employment, foodstores, schools and healthcare) in Fareham East and North.



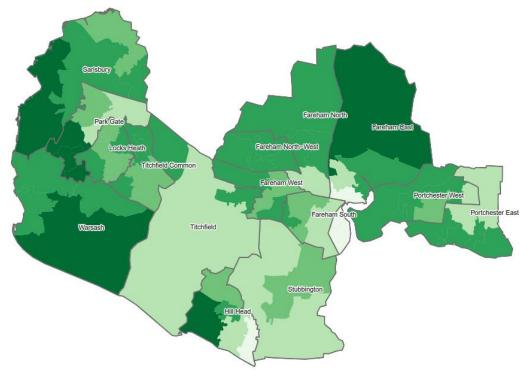
under 7min. To 10min. 10 to 13min. 13 to 16min. over 16min.

Figure 1.5: Travel time to nearest employment centre by public transport/walking in 2011



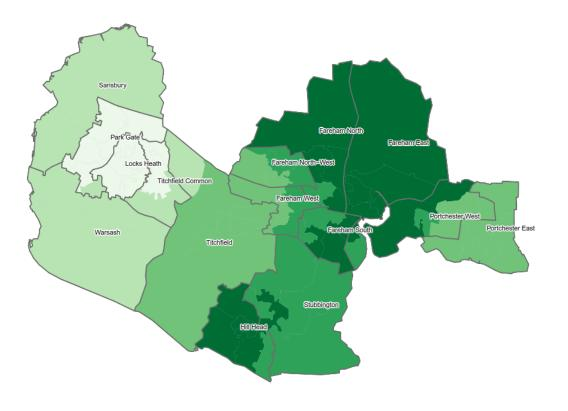
under 7min. To 10min. 10 to 13min. 13 to 17min. over 17min.

Figure 1.6: Travel time to nearest GP by public transport/walking in 2011



under 26min. 🔳 26 to 38min. 🔳 38 to 47min. 🔳 47 to 57min. 🔳 over 57min.





under 7min. To 13min. 13 to 22min. 22 to 26min. over 26min.

Figure 1.8: Travel time to nearest hospital by cycle in 2012

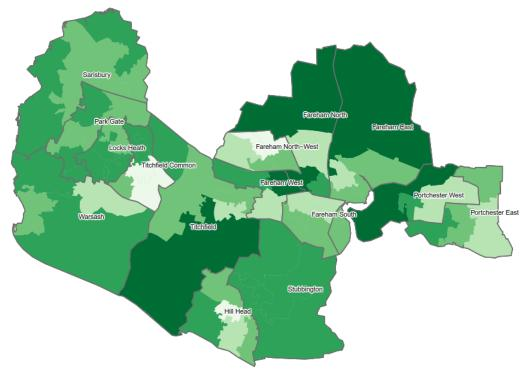
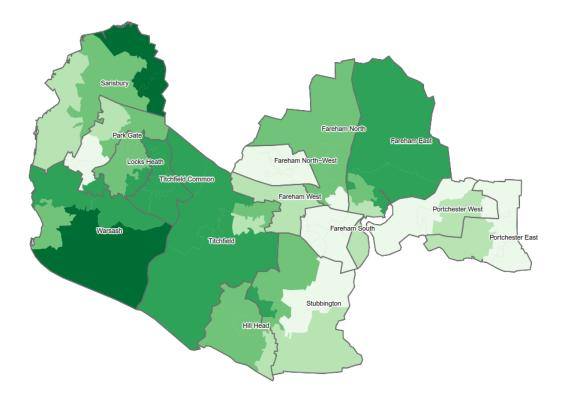


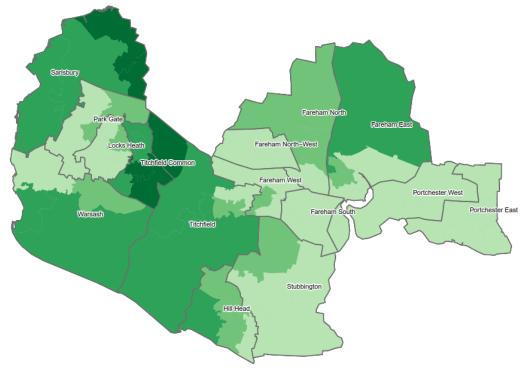
Figure 1.9: Travel time to nearest primary school by public transport/walking in 2011





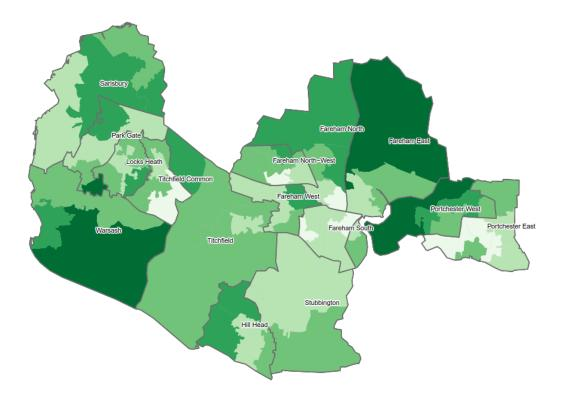
under 11min. = 11 to 16min. = 16 to 22min. = 22 to 29min. = over 29min.

Figure 1.10: Travel time to nearest secondary school by public transport/walking in 2011



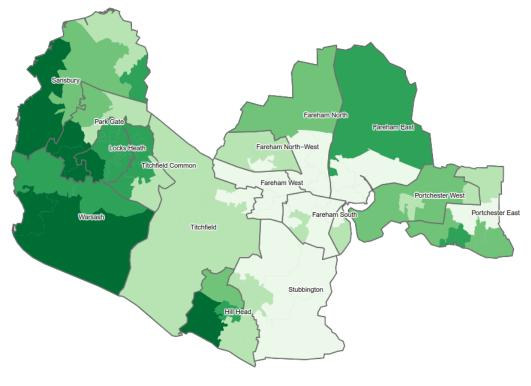
under 5min. = 5 to 6min. = 6 to 8min. = 8 to 10min. = over 10min.

Figure 1.11: Travel time to nearest secondary school by cycle in 2012

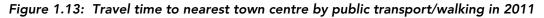


under 6min. = 6 to 8min. = 8 to 10min. = 10 to 13min. = over 13min.

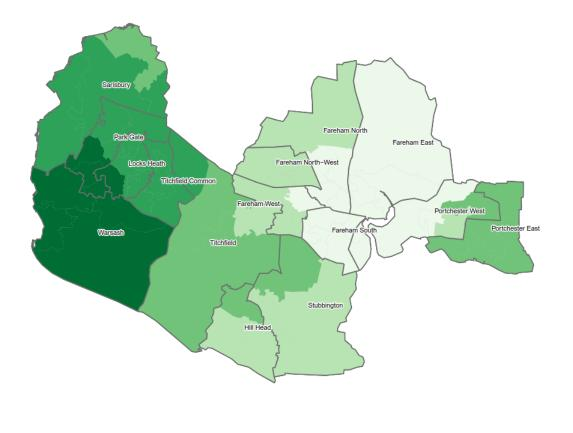
Figure 1.12: Travel time to nearest foodstore by public transport/walking in 2011



under 13min. 13 to 18min. 18 to 23min. 23 to 31min. over 31min.







under 8min. 🛛 8 to 13min. 🔳 13 to 19min. 🔳 19 to 27min. 🔳 over 27min

Figure 1.14: Travel time to nearest town centre by cycle in 2012

1.6 Likely Evolution of the Baseline in the absence of the Local Plan Review

- 1.6.1 If the Local Plan Review is not adopted, it is assumed that relevant policies in the current Local Plan and National Planning Policy would apply. Baseline trends relevant to accessibility and transportation that may continue under such a scenario include:
 - The implementation of the Hampshire Local Transport Plan 3 will lead to improvements in sustainable transport infrastructure in the area. This will encourage the use of sustainable modes of transport, including public transport and walking and cycling opportunities.
 - > Traffic flows and congestion on the local and Strategic Road Network are likely to increase as the economic climate improves and South Hampshire's population increases.
 - However, increasing congestion will be offset to a degree by a range of planned transport improvements, the most significant of which include:
 - Changing junction 10 of the M27 to an 'all-moves' interchange which will provide direct access to the M27 from the planned new development but will also help improve access to the M27 for Fareham residents south of the Motorway taking pressure of adjacent junctions 9 & 11;

- Four new roundabouts on the A32 Wickham Road north of the M27 to provide access to Welborne, and a general increase in traffic flows in the vicinity of Welborne, both during construction and operation;
- Public transport, cycling and walking accessibility improvements in the vicinity of Welborne, and between Welborne and Fareham town centre;
- Extensions to the existing Bus Rapid Transit route from Gosport to Fareham town centre, onwards to Welborne and Portsmouth; and
- A new Stubbington By-pass to reduce congestion within Stubbington and improve access to the Gosport peninsular; see Figure 1.15.

1.7 Key Issues

- 1.7.1 Key issues for accessibility and transportation relevant to the Local Plan Review are:
 - Many key roads and junctions in the wider area experience congestion and delay, particularly during peak periods. This also affects the quality of public transport provision.
 - The scale of development proposed, together with anticipated growth in the demand for travel from existing communities within the sub-region, will place further demand on already stretched transport networks. Traffic management measures will be required to ensure that the existing network is used effectively.
 - Development located close to the M27 motorway has the potential to encourage car use and increase congestion in the area. This could lead to poor air quality, increased noise pollution, health issues, poor quality of the public realm and increased greenhouse gas emissions.
 - Existing bus services require improvement to meet the needs of future growth associated with new development allocations. This raises significant accessibility issues for those without access to a car.
 - Local accessibility issues especially affect people who experience social exclusion, with linked issues related to personal security, cost, lack of easy-to-understand travel information and reliability of services.
 - In keeping with Fareham's local cycling strategy, cycle networks should be extended to respond to new development allocations.
 - A new borough-wide transport assessment is currently being commissioned as part of the evidence base for the LPR, information from which will inform future assessment stages of the SA.

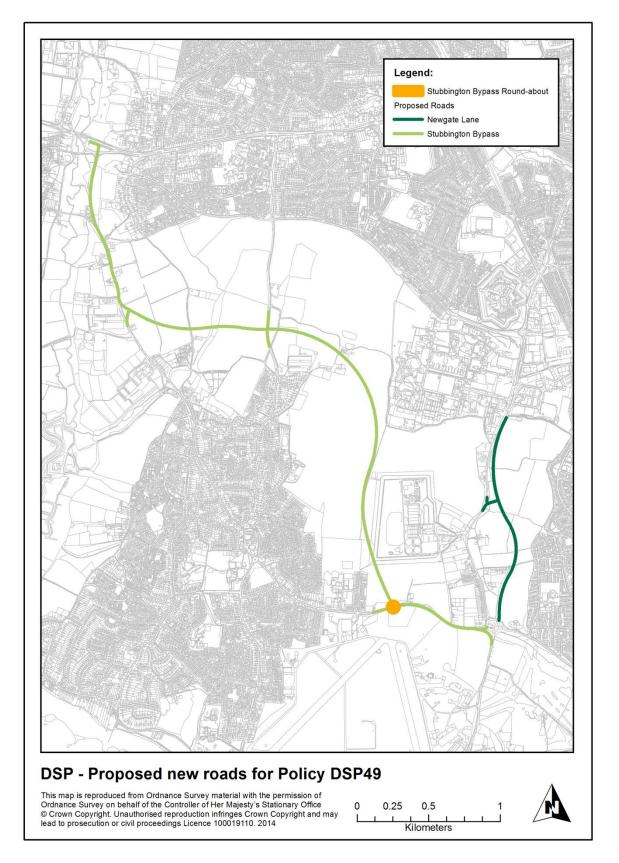
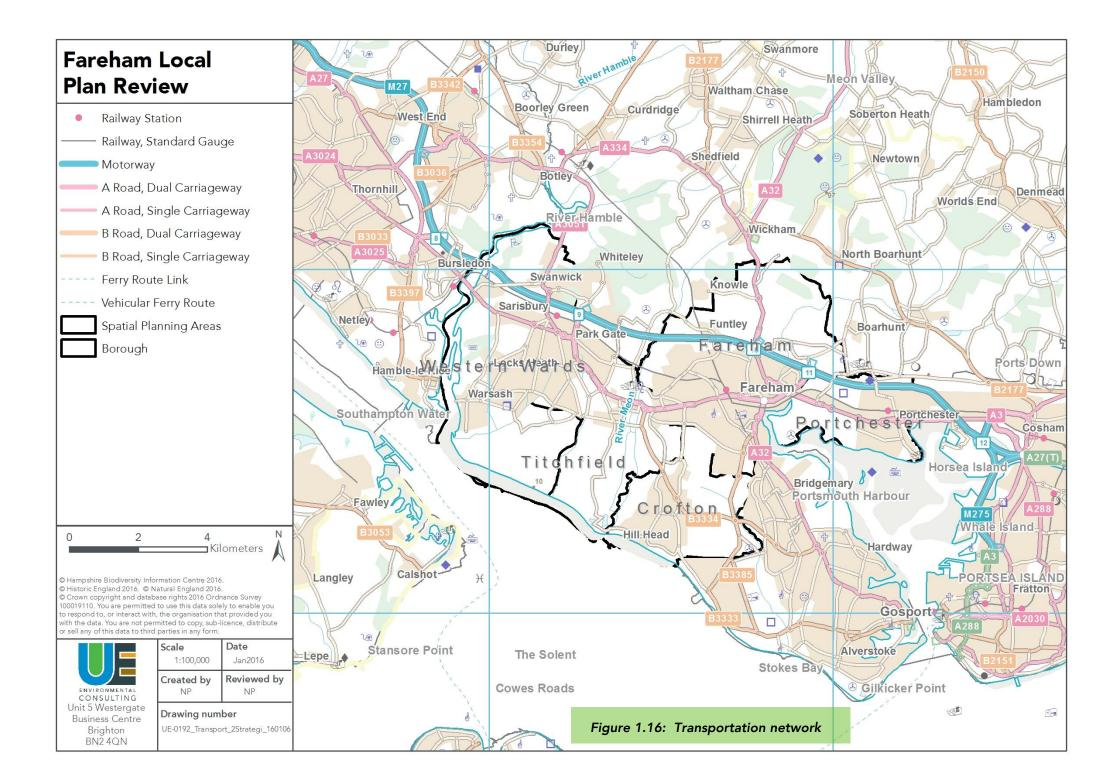


Figure 1.15: Proposed route of Stubbington by-pass as shown on the Local Plan policies map¹⁰

¹⁰ Fareham Borough Council (2015): Local Plan Policies Map. Accessed online [6/1/16] at: <u>https://maps.fareham.gov.uk/LocalViewWeb_External/Sites/PoliciesMap2015/#</u>





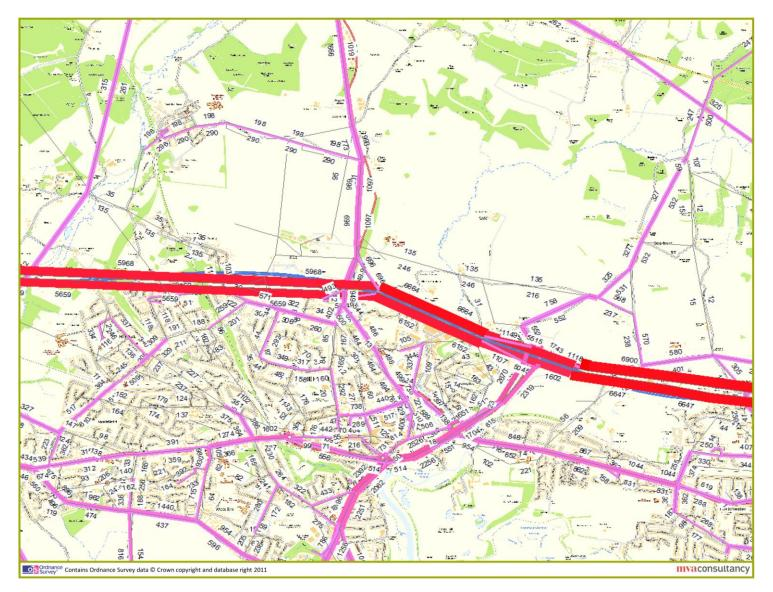


Figure 1.17: Total traffic flow run1 AM peak (Source: MVA, 2013)



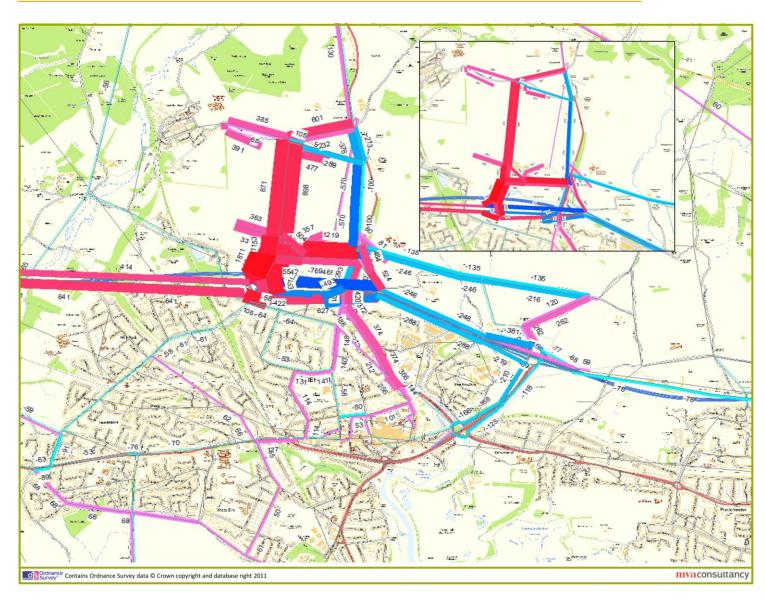
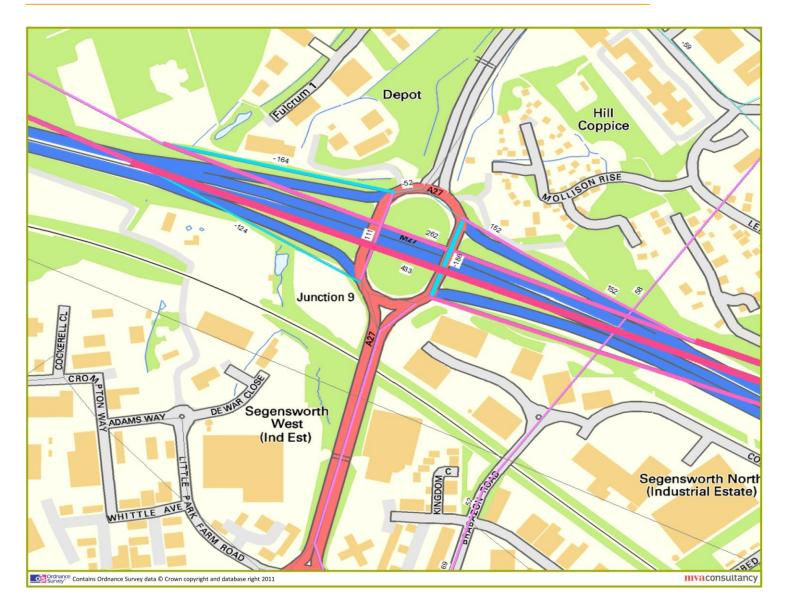


Figure 1.18: Traffic flow change run8b vs run1 (>50pcu only) AM peak (Source: MVA, 2013)



June 2017









SA/SEA for the Fareham Local Plan Review: Scoping Report

June 2017

UE-0192 SEA- Baseline Update_5_170606

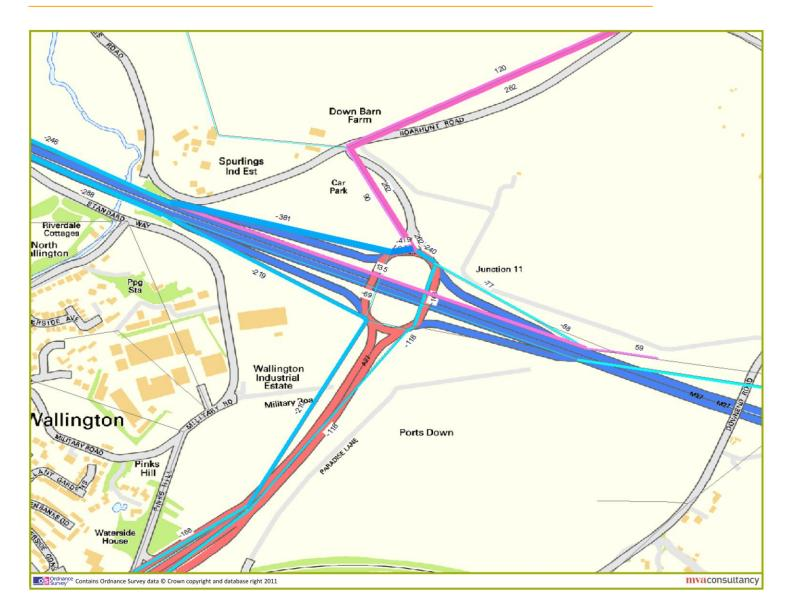


Figure 1.20: Traffic flow change run8b vs run1 (>50pcu only) M27J11 AM peak (Source: MVA, 2013)



2 Air Quality

2.1 Summary of Policy and Plan Review

- 2.1.1 A number of objectives have been established in relation to air quality at both the European and the UK level (emanating from the 1996 EC Air Quality Directive). This includes the setting of targets for reducing emissions of specific pollutants to minimise negative impacts on health and the environment. At the sub-regional and local level emphasis is placed on reducing emissions of nitrogen dioxide (NO₂) from the transport sector.
- 2.1.2 The location and layout of development should be promoted in a way which supports modal shift, clean technologies and the provision of green infrastructure. Air pollution should be limited by identifying key sectors contributing to national emissions. Public transport, walking and cycling should be promoted as real alternatives to a car in order to limit the growth in pollution.

2.2 Air Pollution Sources

- 2.2.1 There are currently no Defra-funded Automatic Urban and Rural Network air monitoring locations within Fareham borough.
- 2.2.2 Air quality is generally good in the borough, however, there are still some concerns over nitrogen dioxide (NO₂) levels caused by road traffic. The air quality at three Fareham Borough Council monitoring sites in the Fareham Spatial Planning Area was found to marginally exceed the annual mean Air Quality Strategy objective of 40µg/m³ in 2013, and as such the two Air Quality Management Areas (AQMA) remain in place.
- 2.2.3 The Council does not currently monitor for any other pollutant other than NO₂. No other significant local transport sources have been identified since the previous Local Air Quality Management assessments. There have been no new or significantly altered sources of industrial, commercial or domestic emissions since the previous Local Air Quality Management assessments (Fareham Borough Council, 2014a).

2.3 Air Quality Hotspots

- 2.3.1 The Environment Act 1995 requires local authorities to periodically review and assess the local air quality against the air quality objectives contained in the Air Quality (England) Regulations 2000 (SI928, as amended). Objectives have been set for:
 - Benzene;
 - > 1,3-Butadiene;
 - Carbon monoxide (CO);



- Lead (Pb);
- ▶ (NO₂;
- Particulates (PM₁₀); and
- Sulphur dioxide (SO₂).
- 2.3.2 Where air quality monitoring suggests that there is a risk of exceeding an air quality objective, a Detailed Assessment should be carried to investigate whether the objective will be exceeded. If an objective will not be met, an Air Quality Management Area is designated and action taken at a local level to ensure that air quality in the area improves.
- 2.3.3 The air quality in Fareham borough is generally good, with the main source of air pollution being road transport emissions (especially heavy goods vehicles), in particular from the M27 motorway, the A32 and the A27. Initial assessments of Fareham's air quality against a range of pollutants made in 1999 suggested that no AQMAs were required.
- 2.3.4 Following an Updating and Screening Assessment in 2003, which indicated that the level of air pollutants were within specified limits, an air quality progress report was submitted to DEFRA in May 2004. This report utilised results from an extended nitrogen dioxide (NO₂) survey in the borough using an increased number of monitoring sites. The report suggested that readings for NO₂ at some locations may exceed the National Air Quality Objective. Subsequently, after further monitoring, an AQMA was declared for NO₂ for a section of Gosport Road in Fareham in July 2006, and in December 2007 for Portland Street in Fareham; see Figure 2.2. Both of these designations are due to emissions from transport. As part of the AQMA designation, continuous automated monitoring is being undertaken at these locations.
- 2.3.5 The latest air quality progress report (2014) for Fareham highlights that air quality objectives for benzene, 1,3-butadiene, carbon monoxide, lead, PM₁₀ and sulphur dioxide will continue to be met in the borough, with no accompanying requirement to undertake a detailed assessment for these pollutants. Following reconfiguration of Quay Street roundabout to a "throughabout" in late 2011, early indications were that nitrogen dioxide pollution may be improving at Portland Street. Indeed, analysis of diffusion tube and continuous analyser data in 2012 showed there to be no exceedences of the NO₂ objectives at relevant locations either outside or inside the existing AQMAs.
- 2.3.6 However, diffusion tube analysis in 2013 revealed that NO₂ levels marginally exceeded the annual mean Air Quality Strategy objective of 40μg/m³ at three monitoring sites (out of 49), though this may be attributed to the effect of regional meteorological conditions as this increased for all sites compared with 2012 data (Fareham Borough Council, 2014a). The AQMAs will therefore remain declared for the time being. One of the sites exceeding the objective was outside of the AQMAs (site G10 which is to the north of the Gosport AQMA). As a detailed assessment for the same site in 2010 showed no exceedances at the facades of the houses, it was not considered necessary to adjust the Gosport AQMA to incorporate this area, however continued monitoring will be undertaken and, if necessary, a further detailed assessment may be undertaken at this site.



2.3.7 In addition to diffusion tube analysis, the Council has also undertaken continuous automatic monitoring of NO₂ at the Elms Road site within the Gosport Road AQMA since 2008, and at Portland Street since 2012. The only recorded exceedance of the annual mean Air Quality Strategy objective of 40µg/m³ was at Elms Road in 2010, with concentrations since then fluctuating around 33-35 µg/m³ (at both sites) (Fareham Borough Council, 2014a).

2.4 Air Quality Management

2.4.1 Any changes in air quality which come about as a result of the Local Plan Review are likely to be closely linked to traffic flow through the borough. The location of allocations and their connections with the existing road network will therefore need to be carefully considered. This is particularly important given that annual mean concentrations of NO₂ have been increasing at many of Fareham's monitoring sites over the period since 2009, including within the past three reported years (2011-2013), as shown within Figure 2.1.

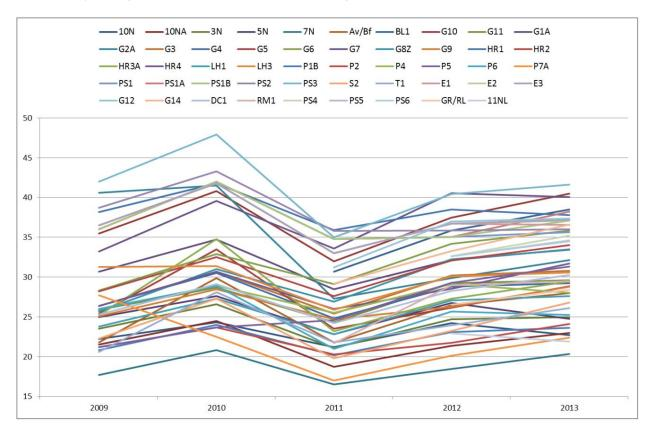


Figure 2.1: Trends in Annual Mean Nitrogen Dioxide Concentrations Measured at Diffusion Tube Monitoring Sites (Source: Fareham Borough Council, 2014a)

2.5 Spatial Context

2.5.1 Air quality in Hampshire is generally good, with road transport again being the single largest source of air pollution in the county. Five of the 11 local authorities in Hampshire have declared AQMAs, as well as the unitary authorities of Southampton and Portsmouth. Eastleigh and



Winchester have particularly high NO₂ levels, exceeding $55\mu g/m^3$ at Southampton Road in Eastleigh¹¹, and exceeding $50\mu g/m^3$ at three sites in Winchester¹².

2.5.2 Within Fareham borough, air quality differs significantly across the five Spatial Planning Areas. Both of the borough's AQMAs (and all three automated monitoring sites with recently reported exceedances for NO₂) are located within the Fareham Spatial Planning Area, whilst only Crofton is unaffected by traffic along the M27 or A27.

2.6 Likely Evolution of the Baseline in the absence of the Local Plan Review

- 2.6.1 If the Local Plan Review is not adopted, it is assumed that relevant policies in the current Local Plan and National Planning Policy would apply. Traffic flow and congestion in and around the borough may increase as the economic climate improves and South Hampshire's population increases. This could lead to worsening air quality due to pollutants associated with transport, particularly within the Fareham Spatial Planning Area and areas adjacent to the M27 and A27, although could be offset to an extent by planned transportation infrastructure improvements (see section 1.6).
- 2.6.2 Fareham Borough Council previously identified the following local developments which may impact on air quality in the local authority area in the future, and which will be taken into consideration in future Local Air Quality Management reports:
 - Industrial and commercial development at the Solent Enterprise Zone at Daedalus airfield; and
 - The planned residential, commercial and industrial development north of Fareham at Welborne.

2.7 Key Issues

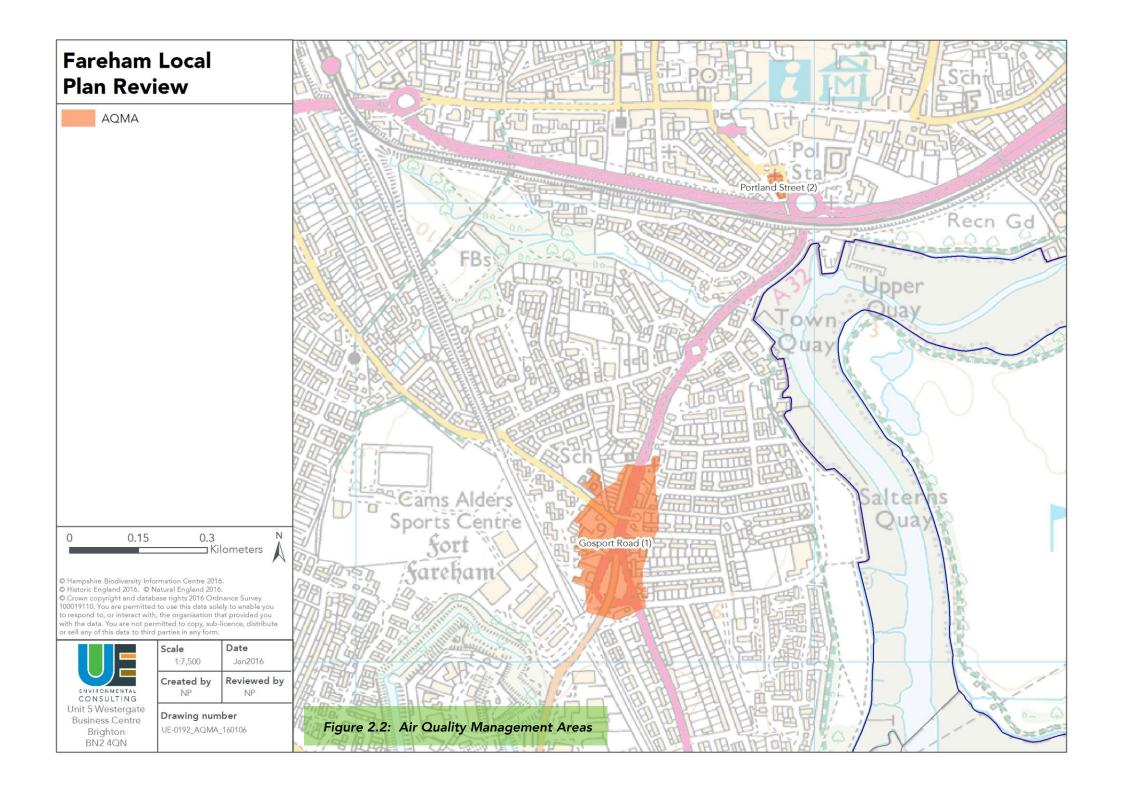
- 2.7.1 Key issues for air quality relevant to the Local Plan Review are:
 - Increased traffic flows generated by the site allocations could add to overall emissions and pollutants associated with transport, leading to worsening air quality across the borough, particularly in areas already susceptible to traffic congestion.
 - Increases in traffic flows may also undermine efforts to improve air quality in the existing AQMAs in the borough, at Gosport Road and Portland Street.

http://www.winchester.gov.uk/assets/files/24758/Air-Quality-2014-Revised-.pdf



¹¹ Eastleigh Borough Council (2012): Air Quality Updating and Screening Assessment for Eastleigh Borough Council. Accessed online [7/1/16] at: <u>https://www.eastleigh.gov.uk/media/39201/EastleighUSA2012A.pdf</u>

¹² Winchester City Council (2014): Air Quality 2014 (Revised). Accessed online [7/1/16] at:



This page is intentionally blank.

3 Biodiversity and Geodiversity

3.1 Summary of Policy and Plan Review

- 3.1.1 The objectives of policies and plans at all levels focus on the conservation of biological diversity (including a reduction in the current rate of biodiversity loss), and the protection and monitoring of endangered and vulnerable species and habitats. PPPs also emphasise the ecological importance of geodiversity. The integration of biodiversity considerations into all environmental and socio-economic planning is strongly advocated.
- 3.1.2 The Natural Environment White Paper (Defra, 2011a) has a close focus on promoting high quality natural environments, expanding multifunctional green infrastructure networks and initiating landscape scale action to support ecological networks. The White Paper specifically seeks to: protect core areas of high nature conservation value; promote corridors and 'stepping stones' to enable species to move between key areas; and initiate Nature Improvement Areas, where ecological functions and wildlife can be restored. The White Paper is supported by the Biodiversity Strategy for England (Defra, 2011b). This seeks to halt overall biodiversity loss, support healthy, well-functioning ecosystems and establish coherent ecological networks with more and better places for nature for the benefit of wildlife and people.
- 3.1.3 Development which supports the borough's biodiversity and geodiversity resources should be promoted, especially where it improves the resilience of regional ecological networks. Green infrastructure and biodiverse design and layout should be encouraged. Opportunities to promote species conservation should be explored and promoted. Natural systems should be supported and the role of site allocations should be considered in facilitating people and communities to access and enjoy the natural environment.
- 3.1.4 The importance of the ecosystem service concept and the benefits of improved biodiversity infrastructure for climate change adaptation should be recognised. Sub-regional ecological networks can be promoted through facilitating the provision of green infrastructure, enhancements to habitats, promoting connections between biodiversity sites and facilitating the right conditions for native species. Increasing the biodiversity value of built up areas should be promoted through an expansion of a multifunctional green infrastructure network.

3.2 Habitats

3.2.1 The biodiversity of Fareham borough is represented by a diverse range of habitats which in turn support a variety of protected and priority species. Volume 2 of the Biodiversity Action Plan (BAP) for Hampshire (Hampshire Biodiversity Partnership, 2000) sets out action plans for 22 key habitats and 43 priority species, together with three grouped action plans for a further 25 of the 493 priority species within the county. Work to implement the Hampshire BAP is monitored and reported through the State of Hampshire's Biodiversity report and three-yearly corporate actions plans for biodiversity, the latest of which covered the period 2008 to 2011.

3.2.2 Alongside the county-wide BAP, the Fareham Local Biodiversity Action Plan (LBAP; FBC, 2008) sets out which Hampshire BAP priority habitats and species are present in the borough and additionally identifies habitats and species which are important in a Fareham borough context. It includes a five year action plan with targets and indicators of progress. Priority habitats highlighted by the LBAP are listed in Table 3.1 (FBC, 2008).

Fareham LBAP priority habitats	
Ancient semi-natural woodland	Shingle
Plantations on ancient woodland sites	Maritime Cliffs
Secondary woodland	Ponds
Scrub	Grazing Marsh
Hedgerows	Reedbeds
Unimproved neutral grasslands	Rivers & Chalk Streams
Unimproved calcareous grasslands	The Titchfield Canal
Arable land	Estuaries
Heathland	Amenity Grassland
Intertidal Mudflats	Parks, Gardens and Allotments
Saltmarsh	Open Mosaic Habitats on Previously Developed Land

 Table 3.1: Fareham Local Biodiversity Action Plan priority habitats (Source: FBC, 2008)

3.2.3 Hampshire Biodiversity Information Centre (HBIC; 2016¹³) provided GIS data for the currently known extent and distribution of priority habitats in and around the borough, as shown in Figure 3.1 and Figure 3.2. Table 3.2 lists these habitats by type and quantity within the borough.

Table 3.2: Priority habitats in Fareham borough (Source: HBIC, 2016)

Туре	На	Туре	На
Coastal and Floodplain Grazing Marsh	355.05	Lowland Meadows	23.87
Coastal Saltmarsh	30.85	Lowland Mixed Deciduous Woodland	468.52
Coastal Sand Dunes	0.0015	Maritime Cliff and Slopes	1.45
Coastal Vegetated Shingle	12.93	Purple Moor Grass and Rush Pastures	4.21
Hedgerows	0.098	Reedbeds	48.87
Intertidal mudflats	309.57	Saline Lagoons	1.23
Lowland Calcareous Grassland	17.17	Traditional Orchards	0.15
Lowland Dry Acid Grassland	6.28	Wet Woodland	53.08
Lowland Heathland	2.08	Wood-Pasture and Parkland	11.89

¹³ Hampshire Biodiversity Information Centre (February 2016): Ecological Data Search: Fareham Borough Plus 2km Buffer

3.3 Species

- 3.3.1 Reflecting the habitats present, Fareham borough contains a wide range of priority species. Of the 493 priority species listed in the Hampshire BAP, 50 species which are representative of the various habitat types present are regularly reported on to gain an overall assessment of change in priority species status in a regular and consistent way. Based on reporting between 2000 and 2010, the Hampshire Biodiversity Information Centre has compiled a list of priority species which are present in the various local authority areas in Hampshire. This is accompanied by an assessment of whether their status changed between 1995 and 2011, i.e. whether numbers of each species are increasing, stable, declining, fluctuating or lost. Table 3.3 sets out the priority species known to occur in Fareham borough and their trend status between 1999 and 2011.
- 3.3.2 Under the Natural Environment and Rural Communities Act 2006, the Council has a duty promote the conservation of habitats and species of principal importance in England. A 'section 41' list of these habitats and species is maintained by the Secretary of State. The list includes all UK priority habitats and species occurring in England, plus hen harrier (*Circus cyaneus*)¹⁴.

Scientific name	Common name	1999-2009	2000-2010	2001-2011
Triturus cristatus	Great crested newt	Decline **	Decline **	[Decline **]
Bombus humilis	Brown-banded carder bee	Increase	[Increase]	[Increase]
Lucanus cervus	Stag beetle	Stable	[Stable]	[Stable]
Alauda arvensis	Skylark	Stable	Stable	Stable
Branta bernicla bernicla	Dark-bellied Brent goose	Decline	Decline	Decline
Caprimulgus europaeus	Nightjar	Stable	Stable	Stable
Lullula arborea	Woodlark	Increase	Stable	Increase
Luscinia megarhynchos	Nightingale	Decline	Decline	Decline
Milaria calandra	Corn bunting	Decline	Decline	Decline
Pyrrhula pyrrhula	Bullfinch	Stable	Stable	Stable
Streptopelia turtur	Turtle dove	Decline	Decline	Decline
Sylvia undata	Dartford warbler	Increase	Decline	Decline
Tringa totanus	Redshank	Decline	Decline	Stable
Vanellus vanellus	Lapwing	Stable	Decline	Decline
Argynnis paphia	Silver-washed fritillary	[Stable]	Increase	[Stable]
Cupido minimus	Small blue	[Decline]	Decline *	Decline *
Lysandra coridon	Chalkhill blue	[Fluctuating]	Fluctuating	Fluctuating

 Table 3.3: Monitored priority species' population trends, 1999-2011 (Source: HBIC, 2012)

http://webarchive.nationalarchives.gov.uk/20140605090108/http://www.naturalengland.org.uk/ourwork/conservation/biodiversity/protectandmanage/habsandspeciesimportance.aspx



¹⁴ Natural England: Habitats and species of principal importance in England. Accessed online [8/1/16] at:

Scientific name	Common name	1999-2009	2000-2010	2001-2011
Chamaemelum nobile	Chamomile	Stable	[Stable]	Stable
Orchis morio	Green-winged orchid	Decline	[Decline]	Decline
Thesium humifusum	Bastard toadflax	Stable	[Stable]	Stable
Zostera marina	Eelgrass	Decline	Stable	[Stable]
Arvicola amphibius	Water vole	Stable	Stable	Stable
Eptesicus serotinus	Serotine bat	[Decline]	[Decline]	Stable
Lepus europaeus	Brown hare	Stable	Stable	Stable
Muscardinus avellanarius	Dormouse	Stable	Stable	Stable
Apoda limacodes	Festoon	Stable	[Stable]	Stable
Hypena rostralis	Buttoned snout	Stable	[Stable]	Stable

* Decline slowing; ** Decline continuing and accelerating; [Square brackets] indicate an assessment by HBIC

- 3.3.3 Other pertinent legislation affording various levels of protection to species includes; The Conservation of Habitats and Species Regulations 2010 (as amended; 'the Habitats Regulations'), Wildlife and Countryside Act 1981 (as amended; WCA), Countryside and Rights of Way Act 2000 (CRoW), Protection of Badgers Act 1992, Convention on the Conservation of European Wildlife and Natural Habitats 1979 (Bern Convention) and Wild Mammals Act 1996. Desk studies and field surveys will be required to ascertain the presence of protected/priority species within an appropriate geographical range of development site allocations.
- 3.3.4 It should be noted that arable land of relatively low intrinsic ecological value can have the potential to support notable species. An example of this is the dark-bellied Brent goose (*Branta bernicla bernicla*), a qualifying feature on the citation for Portsmouth Harbour SPA/Ramsar (see below) and a priority species in Hampshire and Fareham. During the winter months Brent goose relies on amenity grassland and arable land as a high-tide food resource, with such sites having a role to play in supporting Brent goose numbers particularly during cold winters, or in years when their numbers are especially high. The *Solent Wader and Brent Goose Strategy* (King, 2010) contains information on important sites used by Brent goose and waders, as well as a suggested policy response. Sites within Fareham borough listed within the strategy as "Important" or "Uncertain" are shown on Figure 3.3 and Figure 3.4.

3.4 Nature Improvement Areas and Biodiversity Opportunity Areas

3.4.1 There are no Nature Improvement Areas (NIA) within the borough, the closest being the South Downs Way Ahead NIA approximately 10.5km to the north. However, there are six Biodiversity Opportunity Areas (BOA) partially within the borough; see Figure 3.5. Biodiversity Opportunity Areas are a non-statutory initiative established at the south-east regional level in 2009 and represent priority areas of great opportunity for the restoration and creation of priority habitats. BOAs do not include all the priority habitats in a region, but contain concentrations of wildlife habitat. Targeting nature conservation action towards BOAs is intended to result in a landscape scale approach to conservation. The statements for Forest of Bere, Portsdown Hill, Portsmouth Harbour, Meon Valley, The Solent, and Hamble Valley BOAs are summarised in Table 3.4¹⁵.

Table 3.4: Biodiversity Opportunity Area Statements

Biodiversity Opportunity Area Statements

Forest of Bere BOA

<u>Landscape Character Area</u>: South Hampshire Lowland and Heath, Avon, Test, Itchen and Meon Valleys <u>Landscape Type</u>: Settled Lowland Mosaic Ancient Forest / Major River Valleys

<u>Geology</u>: Predominantly Clay, Silt and Sand and Sand bedrock with Clay, Silt, Sand and Gravel river terrace deposits in the valleys.

<u>Biodiversity</u>: The core area of the Forest of Bere is centred around the Southwick Estate and includes the present Forest of Bere Site of Importance for Nature Conservation (SINC), West Walk SINC, and Bishops' Inclosure SINC on the western boundary of the BOA, owned by the Bishop of Winchester in medieval times. This area contains high concentrations of ancient woodlands, wooded common, wood pasture, unimproved grassland and relic heath and is of particular importance for its small-leaved lime.

<u>Targets & Opportunities</u>: Lowland Heath; Lowland Dry Acid Grassland; Lowland Mixed Deciduous Woodland; Wet Woodland; Lowland Meadow

Portsdown Hill

Landscape Character Area: South Hampshire Lowland and Heath

Landscape Type: Open Downland

<u>Geology</u>: Chalk bedrock with no notable superficial deposits.

<u>Biodiversity</u>: Portsdown Hill is an isolated east-west chalk anticline with a long south-facing escarpment. Despite only limited grazing and extensive disturbance, these slopes still support a rich chalk grassland flora and a rich and diverse insect fauna. The BOA extends this area to include other relic fragments of species-rich chalk grassland (SINCs) and areas of high suitability for restoration to chalk grassland.

Targets & Opportunities: Lowland Calcareous Grassland

Portsmouth Harbour

Landscape Character Area: South Hampshire Coast

Landscape Type: Harbours / Settled Coast Plain

<u>Geology</u>: The bedrock is predominantly chalk in the northern half, with Sand and Clay, Silt and Sand in the southern half. There are deposits of Clay, Silt, Sand and Gravel in northern and central regions, Sand and Gravel to the south-west and north-east, and Sand, Silt and Clay to the north and eastern fringes.

<u>Biodiversity</u>: This area is centred on Portsmouth Harbour SSSI which is the westernmost of the three extensive and connected tidal basins - Portsmouth, Langstone and Chichester Harbours. The intertidal area of Portsmouth Harbour includes 776ha of mudflats & eelgrass beds and about 173ha of cordgrass Spartina marshes. The BOA has been extended to include further coastal habitats (many SINCs) along the perimeter of the harbour where opportunities exist to enhance and expand certain habitats.

<u>Targets & Opportunities</u>: Coastal Grazing Marsh; Coastal Salt Marsh; Purple Moor Grass and Rush Pastures

¹⁵ Hampshire Biodiversity Partnership: Biodiversity Opportunity Areas. Accessed online [8/1/16] at: <u>http://www3.hants.gov.uk/hampshirebiodiversity/boas.htm</u>



Biodiversity Opportunity Area Statements

Meon Valley

Landscape Character Area: Avon, Test, Itchen and Meon Valleys / South Hampshire Downs

Landscape Type: Major River Valleys

<u>Geology</u>: Chalk bedrock occurs in the north-western half of the area, the south-eastern half made up of Clay Silt and Sand, Sand Silt and Clay, and Sand bedrock. Deposits of Clay, Silt, Sand and Gravel run through the river valley, with Gravel, Silt and Sand deposits occurring in some central and northern areas.

<u>Biodiversity</u>: The River Meon arises on the chalk and supports a classic chalk stream flora. From its source south of the village of East Meon the River Meon forms a narrow, visually enclosed valley with only one principal water course and few meanders. Whilst much of the upper floodplain has been agriculturally improved there are a few fragmentary areas of ecological value, particularly at the lower end where there are several unimproved wet SINC meadows between Titchfield and Fareham. Titchfield Haven SSSI lies at the southern end of the river and comprises freshwater marsh with reedbeds, unimproved wet meadow and fen.

<u>Targets & Opportunities</u>: Purple Moor Grass and Rush Pastures; Wet Woodland; Lowland Meadow; Reedbed; Lowland Fen

The Solent

Landscape Character Area: South Hampshire Coast

Landscape Type: Major Estuary and Solent / Settled Coastal Plain / Major River Valleys

<u>Geology</u>: A bedrock of Sand, Silt and Clay with just Clay to the north-west of the area. Clay and Silt and Clay, Silt, Sand and Gravel deposits run along the length of the coastal edges with Sand and Gravel river terrace deposits found further inland. Gravel deposits are found at the south-eastern end of the area and Peat occurs in the Alver valley.

Biodiversity: This area extends along the eastern shore of Southampton Water from Lee-on-the-Solent to the mid-Itchen estuary and includes the lower estuary of the River Hamble. The area comprises extensive intertidal muds with a littoral fringe of vegetated shingle, saltmarsh, reedbed, marshy grasslands, soft rock cliffs and deciduous woodland. The site is an integral part of Southampton Water which is of international importance for over-wintering dark-bellied Brent geese, and of national importance for three species of wildfowl (great-crested grebe, teal and wigeon) and five species of wader (black-tailed godwit, dunlin, grey plover, ringed plover, redshank). The area also supports an outstanding assemblage of nationally scarce coastal plants. In addition, the cliffs at Brownwich and the foreshore at Lee-on-The Solent are of national geological importance. SSSIs include the Lee on Solent to Itchen Estuary, which includes Hamble Common, a mosaic of acidic grassland and wet heath, with neighbouring SINCs supporting species-rich grassland, secondary woodland with relic heath, also grazing marsh and a reed-fringed freshwater fleet at Hook Lake and ancient deciduous woodland extending inland along a former tidal re-entrant. Vegetated shingle, a nationally restricted habitat, is found fronting the reed bed at Hook Spit. Other SSSIs include Titchfield Haven which was formerly the estuary of the River Meon, and comprises an extensive freshwater marsh, supporting large reed beds, wet, unimproved meadows, pools and patches of fen. The area is important for surface-feeding ducks and possesses a rich wetland breeding bird community. Browndown Common SSSI, the Wild Grounds SSSI, other SINCs in the Alver Valley floodplain and at Gilkicker Point SINC are included, and include important areas of vegetated shingle/grass heath, acid oak woodland, wet woodland, swamp & reed beds and brackish grassland. Areas of less interesting vegetation are included where they are known to support over wintering Brent geese and other waders or are of high potential for re-creation of seminatural coastal habitats.



Biodiversity Opportunity Area Statements

Targets & Opportunities: Coastal Grazing Marsh and Coastal Salt Marsh

Hamble Valley

Landscape Character Area: South Hampshire Lowland and Heath / South Hampshire Coast / Avon, Test, Itchen and Meon Valleys

Landscape Type: Settled Lowland Mosaic Ancient Forest / Major River Valleys / Settled Coastal Plain

<u>Geology</u>: The bedrock for the area consists of Clay Silt and Sand in the south and north with Sand scattered throughout the area. There is Chalk bedrock at the far north-eastern and eastern fringes. Deposits of Silt and Clay, Sand Silt and Gravel and Clay run through the river valley.

Biodiversity: This area comprises the Upper Hamble Estuary and Woods SSSI, the Hamble river valley, its main tributaries and headwaters which extend to the Moors SSSI at Bishop's Waltham to the north and Botley Wood SSSI to the east. The upper section of the Hamble estuary supports a narrow zone of mudflats, saltmarsh, reedswamp and ancient semi-natural woodland. Twelve types of ancient broadleaved woodland occur within the Upper Hamble SSSI. Of particular interest is the transition between zones of pedunculate oak/birch/hazel through sessile oak/birch/hazel to sessile oak/birch in response to changes from heavy London Clay soils to light, well-drained valley sands and gravels, and the gradation from ancient semi-natural woodland to estuarine saltmarsh. The Hamble woodlands are also notable for their stands of small-leaved lime. A number of small unimproved neutral/wet grassland SINCs occur further along the river valley & its tributaries, including complexes at Calcott Farm and Ford Lake. Unimproved wet meadows, draining into a central pool with associated mature alder can be found in the headwaters of a tributary of the River Hamble at the Moors SSSI which lies near the junction of the Chalk and Reading Beds. The meadows are fed by a series of springs which may yield water of differing base status since the vegetation exhibits both acid and basic elements. Another tributary of the Hamble drains from a dense concentration of ancient semi-natural & replanted woodland SINCs at Biddenfield, arising further along at Shedfield Common, an area of relic heath, valley mire and species rich grassland. A third tributary drains from Botley Wood SSSI though an area of species-rich rushy pasture & wet woodland SINCs at North Whiteley. Botley Wood SSSI itself comprises a large tract of ancient semi-natiral and replanted woodland in a poorly-drained low-lying hollow. Despite the coniferisation it is of exceptional importance for its rich insect populations which depend upon the woodland clearings, broad herb-rich rides and relict stands of semi-natural deciduous woodland. Where undisturbed, the semi-natural woodland cover consists largely of hazel coppice with oak/alder standards on the drier, acidic soils, grading to damp alder woodland on the poorly-drained clay. The alder is mostly grown from old coppice and supports a lush, species-rich ground flora. The ride vegetation is very varied and supports abundant herbs, sedges and rushes.

<u>Targets & Opportunities</u>: Wet Woodland; Lowland Meadow; Lowland Mixed Deciduous Woodland; Purple Moor Grass and Rush Pastures

3.5 Nature Conservation Designations

3.5.1 There are a number of internationally, nationally and locally designated nature conservation sites within and near to Fareham borough. European sites provide ecological infrastructure for the protection of rare, endangered or vulnerable natural habitats and species of exceptional importance within the European Union. These sites consist of Special Areas of Conservation (SACs, designated under European Council Directive 92/43/EEC on the conservation of natural habitats and of wild fauna and flora ('the Habitats Directive')) and Special Protection Areas (SPAs, designated under European Council Directive 2009/147/EC on the conservation of wild



birds ('the Birds Directive')). Meanwhile, the National Planning Policy Framework (DCLG, 2012) and Circular 06/05 (ODPM, 2005b) require that Ramsar sites (UNESCO, 1971) are treated as if they are fully designated European sites for the purposes of considering development proposals that may affect them.

- 3.5.2 The following European and Ramsar sites are within relatively accessible distance from the borough, the locations of which are shown on Figure 3.6 and Figure 3.7, and could potentially be affected as a result of development due to their specific environmental sensitivities. Collectively these sites protect some of Europe's best examples of calcareous grassland, deciduous woodland, heathland, bog, chalk river, estuarine and coastal habitats, supporting a rich assemblage of invertebrate, fish, amphibian, breeding and overwintering bird, and mammal species. A separate Habitats Regulations Assessment for the Local Plan Review will investigate the potential for adverse effects on European and Ramsar sites.
 - Butser Hill (SAC)
 - Emer Bog (SAC)
 - River Itchen (SAC)
 - Solent and Isle of Wight Lagoons (SAC)
 - Solent Maritime (SAC)
 - The New Forest (SAC)
 - Chichester and Langstone Harbours (SPA)
 - Portsmouth Harbour (SPA)
 - Solent and Dorset Coast potential SPA (pSPA)
 - Solent and Southampton Water (SPA)
 - The New Forest (SPA)
 - Chichester and Langstone Harbours (Ramsar)
 - Portsmouth Harbour (Ramsar)
 - Solent and Southampton Water (Ramsar)
 - > The New Forest (Ramsar)
- 3.5.3 Fareham borough contains a number of nationally designated nature conservation sites, and there are six Sites of Special Scientific Interest in the borough, covering over 500ha. Two of these SSSIs have also been designated for the geological interest. Geological SSSIs are discussed in more detail below. The SSSIs in the borough are presented in Table 3.5 and represented in Figure 3.8:
- 3.5.4 Additionally, the Botley Wood and Everett's and Mushes Copses SSSI is located approximately 2km north of Fareham borough, within Winchester district. Within Hampshire as a whole, more than 97% of SSSIs are in favourable or unfavourable-recovering condition¹⁶. The condition of

https://designatedsites.naturalengland.org.uk/ReportConditionSummary.aspx?countyCode=19&ReportTitle=HAMPSHIRE



¹⁶ Natural England: Designated Sites View. Accessed online [8/1/16] at:

SSSI units in Fareham is shown on Figure 3.9. There is also one recommended (but not yet designated) Marine Conservation Zone at Fareham Creek.

- 3.5.5 Natural England encourages local authorities to formally designate appropriate sites as Local Nature Reserves under Section 21 of the National Parks and Access to the Countryside Act 1949. A Local Nature Reserve (LNR) designation demonstrates a commitment by the local authority to manage land for biodiversity, protect it from inappropriate development and provide opportunities for local people to study and enjoy wildlife. Within Fareham borough, there is one National Nature Reserve (NNR) at Titchfield Haven, and five Local Nature Reserves; Hook-with-Warsash LNR, Kites Croft LNR, Gull Coppice LNR, Holly Hill Woodland Park LNR, Titchfield Haven LNR, and Warsash Common LNR, as shown on Figure 3.8. There is also the Swanwick Lakes Nature Reserve, managed by the Wildlife Trust.
- 3.5.6 There are a number of sites that are important for nature conservation but are not covered by statutory national and international designations. As highlighted by Figure 3.10 and Figure 3.11, there are over 100 Sites of Importance for Nature Conservation (SINCs) within the borough, including ancient woodlands, grassland, heathland, coastal and wetland habitats, and sites which support notable species.

SSSI name	Notified features
Downend Chalk Pit	ED - Cenomanian-Maastrichtian (Geological)
Lee on the Solent to Itchen Estuary	Aggregations of non-breeding birds - Black-tailed Godwit, Limosa limosa islandica; Dunlin, Calidris alpina alpina; Great crested Grebe, Podiceps cristatus; Grey Plover, Pluvialis squatarola; Redshank, Tringa totanus; Ringed Plover, Charadrius hiaticula; Teal, Anas crecca; Wigeon, Anas penelope Vascular Plant Assemblage EC – Aves (Geological) EC - Mesozoic - Tertiary Fish/Amphibia (Geological) EC - Quaternary Of South Central England (Geological)
Portsdown Hill	CG2 - Festuca ovina - Avenula pratensis lowland calcareous grassland CG3 - Bromus erectus lowland calcareous grassland CG4 - Brachypodium pinnatum lowland calcareous grassland CG5 - Bromus erectus - Brachypodium pinnatum lowland calcareous grassland Invertebrate Assemblage
Portsmouth Harbour	Aggregations of non-breeding birds - Black-tailed Godwit, Limosa limosa islandica; Brent Goose (Dark-bellied), Branta bernicla bernicla; Dunlin, Calidris alpina alpina; Grey Plover, Pluvialis squatarola CG2 - Festuca ovina - Avenula pratensis lowland calcareous grassland Population of Schedule 5 crustacean - Gammarus insensibilis, Lagoon Sand Shrimp Population of Schedule 5 sea anemone - Nematostella vectensis, Starlet Sea Anemone SM13a - Puccinellia maritima saltmarsh, Puccinellia maritima dominant sub-

Table 3.5: Site of Special Scientific Interest feature summaries



SSSI name	Notified features
	community SM14 - Atriplex portulacoides saltmarsh SM15 - Juncus maritimus - Triglochin maritima saltmarsh SM16a - Festuca rubra saltmarsh Puccinellia maritima sub-community SM6 - Spartina Anglica Saltmarsh Vascular Plant Assemblage
Titchfield Haven	Aggregations of non-breeding birds - Teal, Anas crecca; Wigeon, Anas penelopeAssemblages of breeding birds - Lowland open waters and their marginsM22 - Juncus subnodulosus - Cirsium palustre fen meadowM23 - Juncus effusus / acutiflorus - Galium palustre rush pastureMG10 - Holcus lanatus - Juncus effususMG11 - Festuca rubra - Agrostis stolonifera - Potentilla anserina grasslandMG12 - Festuca ArundinaceaMG13 - Agrostis stolonifera - Alopecurus geniculatus grasslandMG9 - Holcus lanatus - Deschampsia caespitosaS10 - Equisetum fluviatile swampS14 - Sparganium erectum swampS19 - Eleocharis palustris swampS20 - Scirpus lacustris sp. tabernaemontani swampS21 - Scirpus maritimus SwampS22 - Glyceria fluitans water-margin vegetationS23 - Other water-margin vegetationS24 - Phragmites australis - Eupatorium cannabinum tall-herb fenS26 - Phragmites australis - Urtica dioica tall-herb fenS28 - Phalaris arundinacea tall-herb fenS4 - Phragmites australis swampS5 - Glyceria maxima swampS6 - Carex riparia swampS7 - Carex acutiformis swamp
Upper Hamble Estuary and Woods	MG5 - Cynosurus cristatus - Centaurea nigra grassland S21 - Scirpus maritimus swamp S4 - Phragmites australis swamp and reed-beds S5 - Glyceria maxima swamp Sheltered muddy shores (including estuarine muds) SM14 - Atriplex portulacoides saltmarsh SM16a - Festuca rubra saltmarsh Puccinellia maritima sub-community SM24 - Elytrigia atherica saltmarsh SM4-28 - Saltmarsh



SSSI name	Notified features
	W10 - Quercus robur - Pteridium aquilinum - Rubus fruticosus woodland
	W16 - Quercus sppBetula sppDeschampsia flexuosa woodland
	W6 - Alnus glutinosa - Urtica dioica woodland
	W7 - Alnus glutinosa - Fraxinus excelsior - Lysimachia nemorum woodland
	W8 - Fraxinus excelsior - Acer campestre - Mercurialis perennis woodland

3.6 Geological Features

- 3.6.1 The geodiversity of the borough is an important asset. Geodiversity is the collective term describing the geological variety of the Earth's rocks, fossils, minerals, soils and landscapes together with the natural process which form and shape them. Geodiversity underpins biodiversity by providing diversity of habitat, with the soil being the link between them. It also embraces the built environment by providing the basis for neighbourhood character and local distinctiveness through building stone and material.
- 3.6.2 Figure 3.12 highlights the geology of Fareham borough and the surrounding areas. The basic underlying geology of the wider area is formed by a bed of chalk, which was laid down in the late Cretaceous Period. This is evident to the east of Fareham where an outlier of the South Downs forms the prominent ridge of Portsdown Hill. Across the remainder of the borough, this chalk is buried beneath younger deposits of clays, silts, sands and gravels from the Paleogene and Quaternary Periods.
- 3.6.3 Whilst there are no Regionally Important Geodiversity Sites in the borough, there are two SSSIs notified for geological features. Downend Chalk Pit SSSI is a large former chalk quarry on the south side of the western end of Portsdown Hill in the east of Fareham borough, and provides an insight into the geology of the Late Cretaceous Period. Lee on the Solent to Itchen Estuary SSSI yielded the first British bird fossils of the mid-Eocene, a rich source of sharks teeth and a range of Palaeolithic artefacts, while the cliffs north of Hillhead provide a cross-section through the 'staircase' of Solent terraces.

3.7 Spatial Context

3.7.1 Titchfield and the Western Wards support the greatest abundance of priority habitats, particularly grazing marsh and woodland respectively. The coastal parts of the borough (Portchester, Crofton, Titchfield and Western Wards) tend to have better access to, and be more constrained by, nature conservation designations particularly those of national or international importance. However, sites of local importance and fragments of ancient woodland are dotted throughout the borough, albeit with less frequency within the settlement boundaries.

3.8 Likely Evolution of the Baseline in the absence of the Local Plan Review

- 3.8.1 If the Local Plan Review is not adopted, it is assumed that relevant policies in the current Local Plan and National Planning Policy would apply. Baseline trends relevant to biodiversity and geodiversity that may continue under such a scenario include:
 - Biodiversity in the borough is likely to be affected by development proposals, although policies DSP13-15 include requirements for biodiversity gain and avoidance of negative impacts.
 - Improvements in biodiversity are likely to arise due to the increasing integration of biodiversity considerations within forward planning in the borough and the wider subregion.
 - Increased demand for water coupled with diffuse pollution via run-off may place additional pressures freshwater, wetland and coastal habitats.
 - Although some of Hampshire's priority species continue to decline, studies indicate that the rates of decline are slowing. Many priority species have stable populations, and some are increasing, particularly where focused conservation effort has taken place (e.g. heathlands, chalk grassland SSSIs).
 - Climate change has the potential to affect biodiversity in a range of ways, including through changes in the distribution and abundance of species (including non-native species) and changes to the composition and character of habitats.

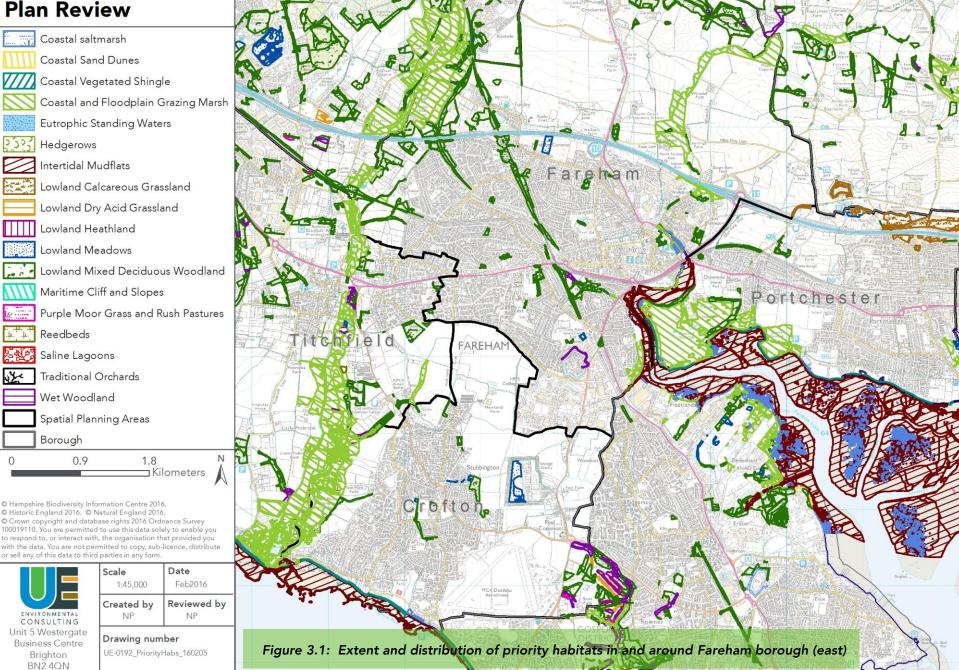
3.9 Key Issues

- 3.9.1 Key issues for biodiversity and geodiversity relevant to the Local Plan Review are:
 - Potential impacts on priority habitats and species from new developments. Protected species are also present within the borough, including badger, bats, breeding birds, dormouse, great crested newt and reptiles.
 - There are significant opportunities for biodiversity enhancement in the area, including at the landscape scale. Six Biodiversity Opportunity Areas, which are regional priority areas of great opportunity for restoration and creation of priority habitats, are present across the borough.
 - Potential effects on designated sites of nature conservation interest, many of which are in coastal locations. All SSSIs in the borough (except Portsdown) have at least one unit in unfavourable condition; all but one unit within Portsmouth Harbour are in unfavourable-recovering condition, while all units within Titchfield Haven are unfavourable with one unit in decline. More than three-quarters of Botley Wood and Everett's and Mushes Copses SSSI is in unfavourable-recovering condition, with one unit destroyed.
 - Hedgerows are important local biodiversity assets some of which may be lost to development.
 - There are significant opportunities for tree planting and improved management of woodland through the development of the site allocations. This will help alleviate threats

to parkland and veteran trees, including from development pressures, poor management and fragmentation.


- Protecting and enhancing the area's green and blue infrastructure network will support local and sub-regional biodiversity networks by helping to improve connectivity for habitats and species, and provide benefits to local communities in terms of health and wellbeing.
- Improvements in local ecological networks will support biodiversity's adaptation to climate change.
- Geodiversity is a key contributor to the area's natural (and built) environment.
- Access to the natural environment should be maintained and supported by the LPR. However, measures will need to be taken to ensure that disturbance impacts within Solent European sites are not exacerbated.

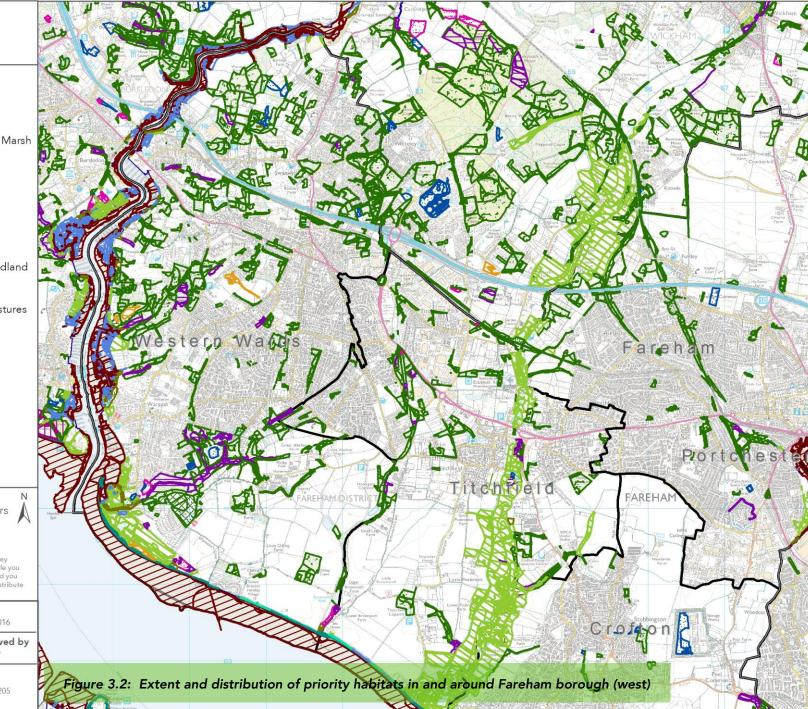


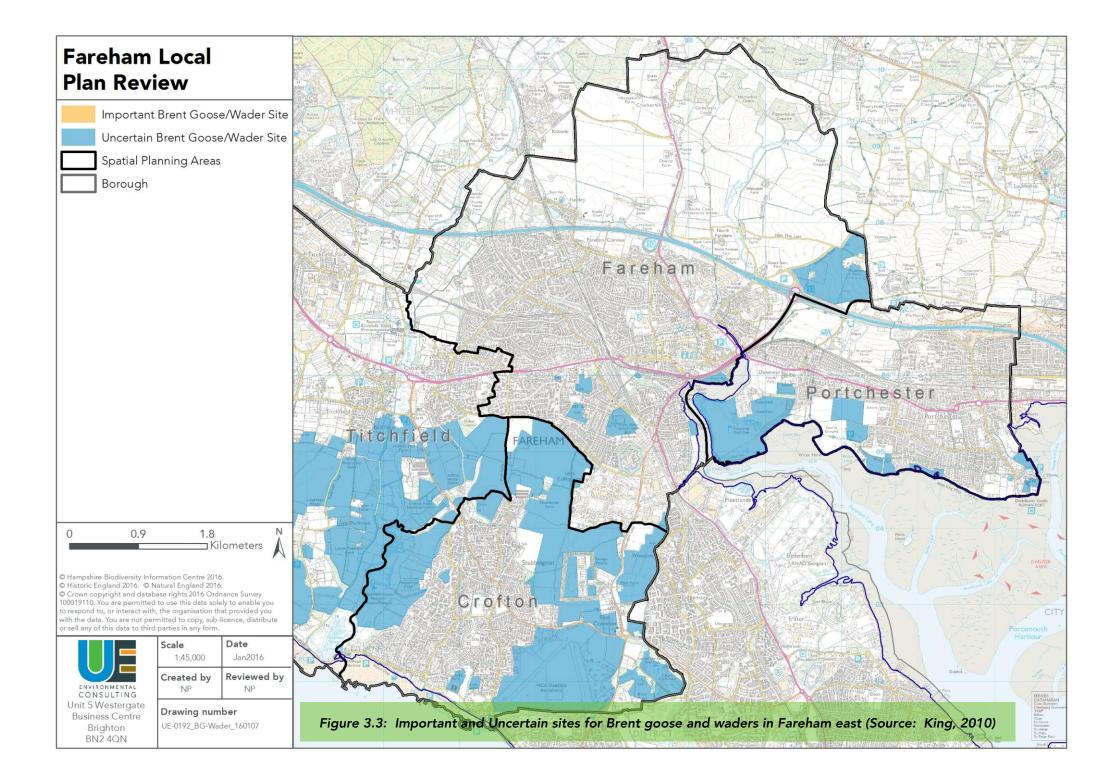


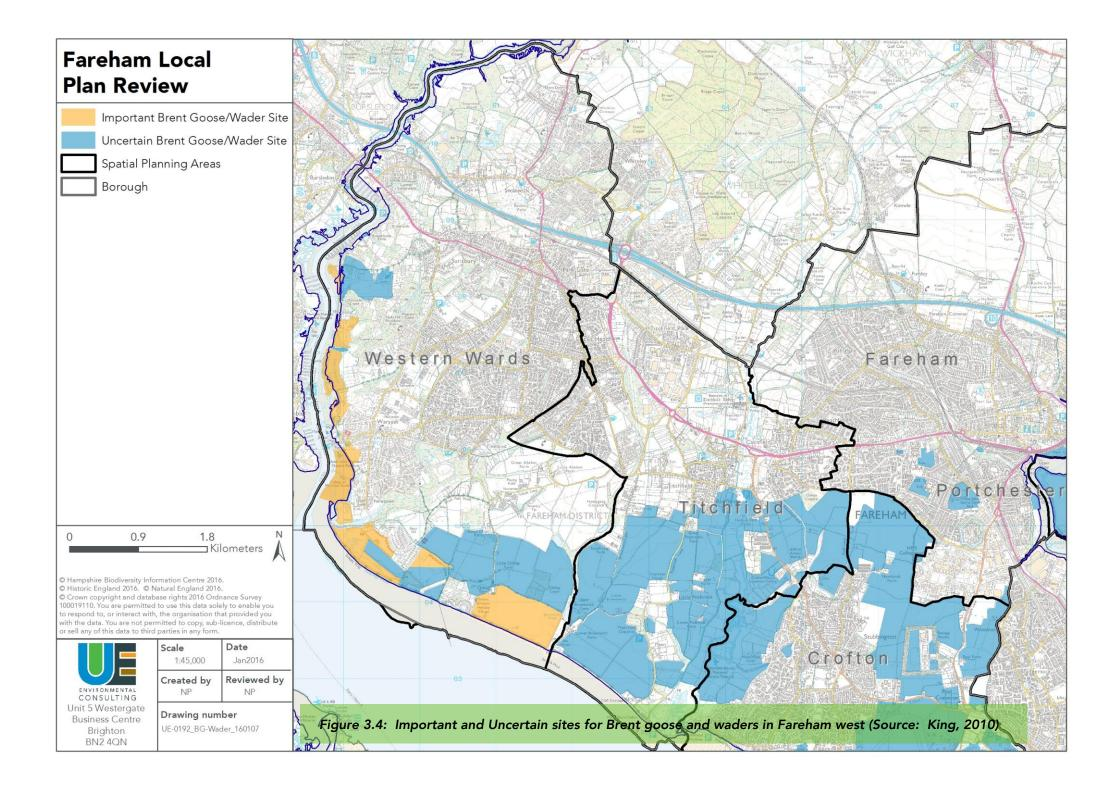
Nerth Car

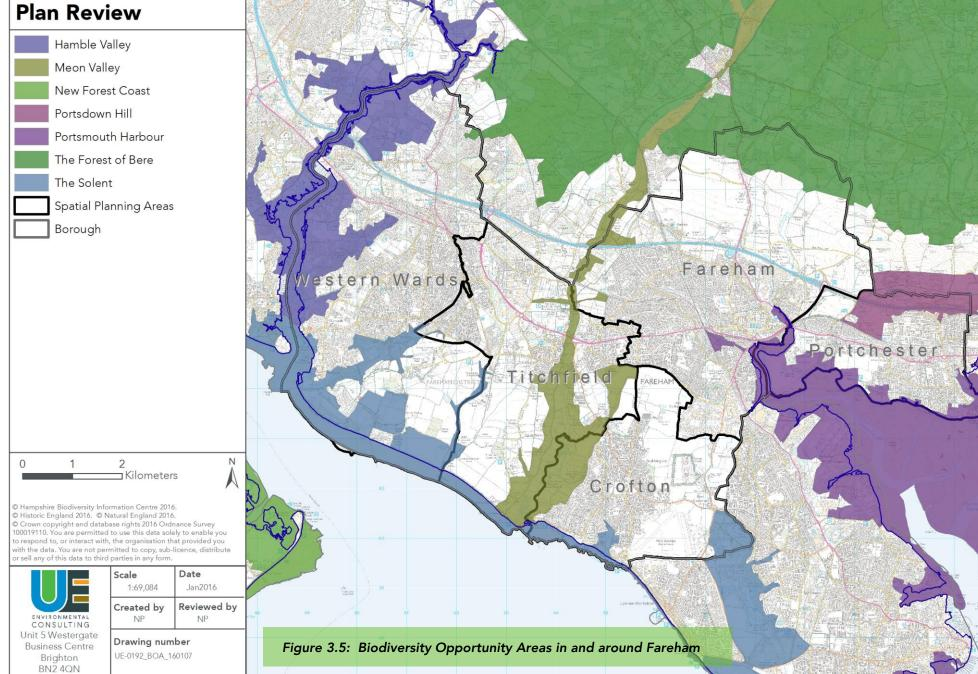


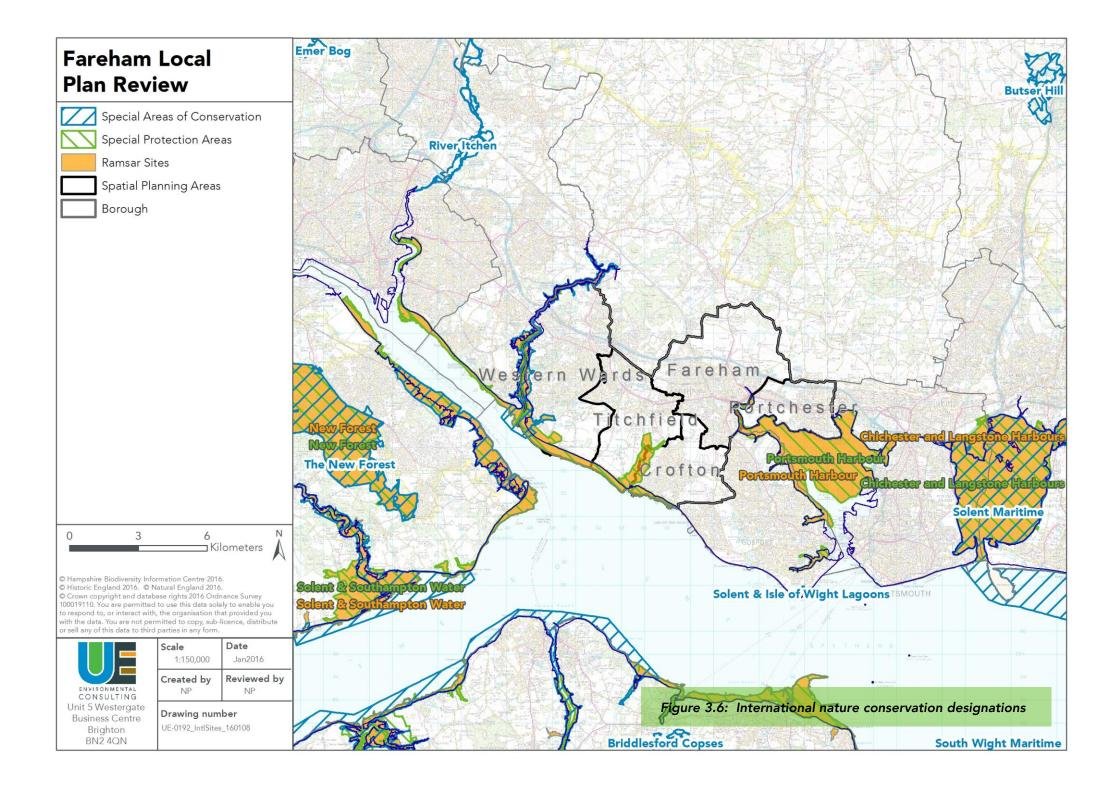


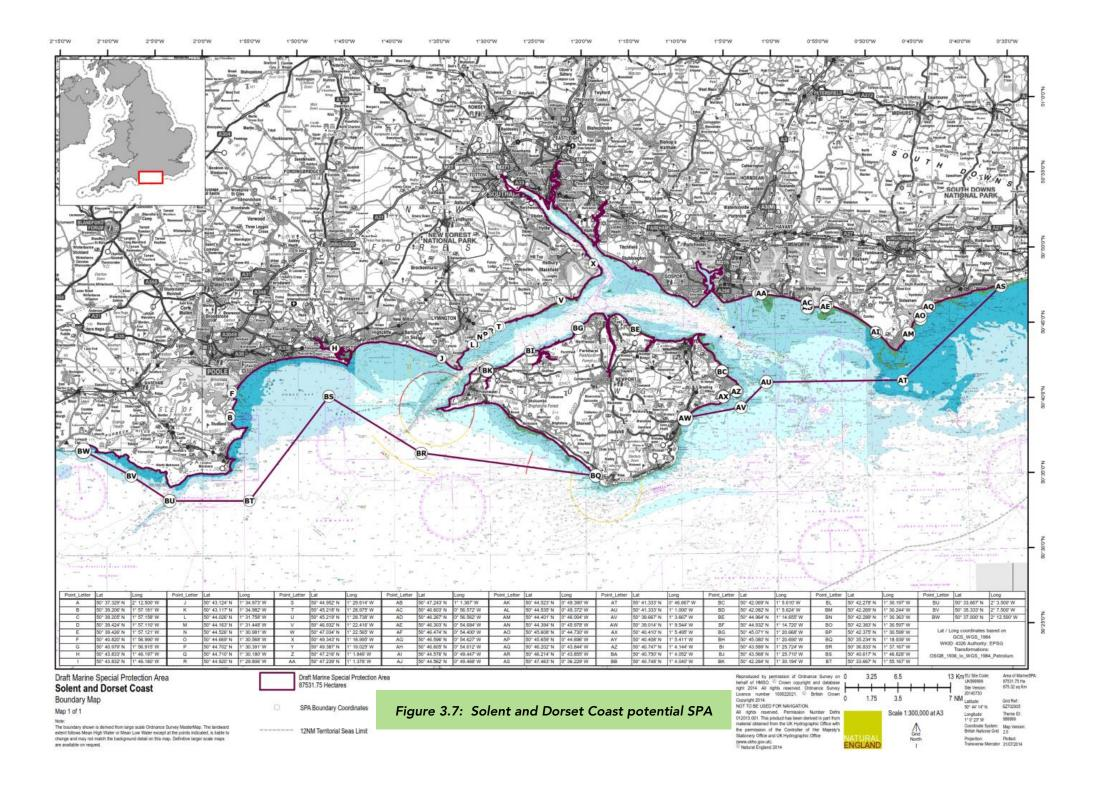


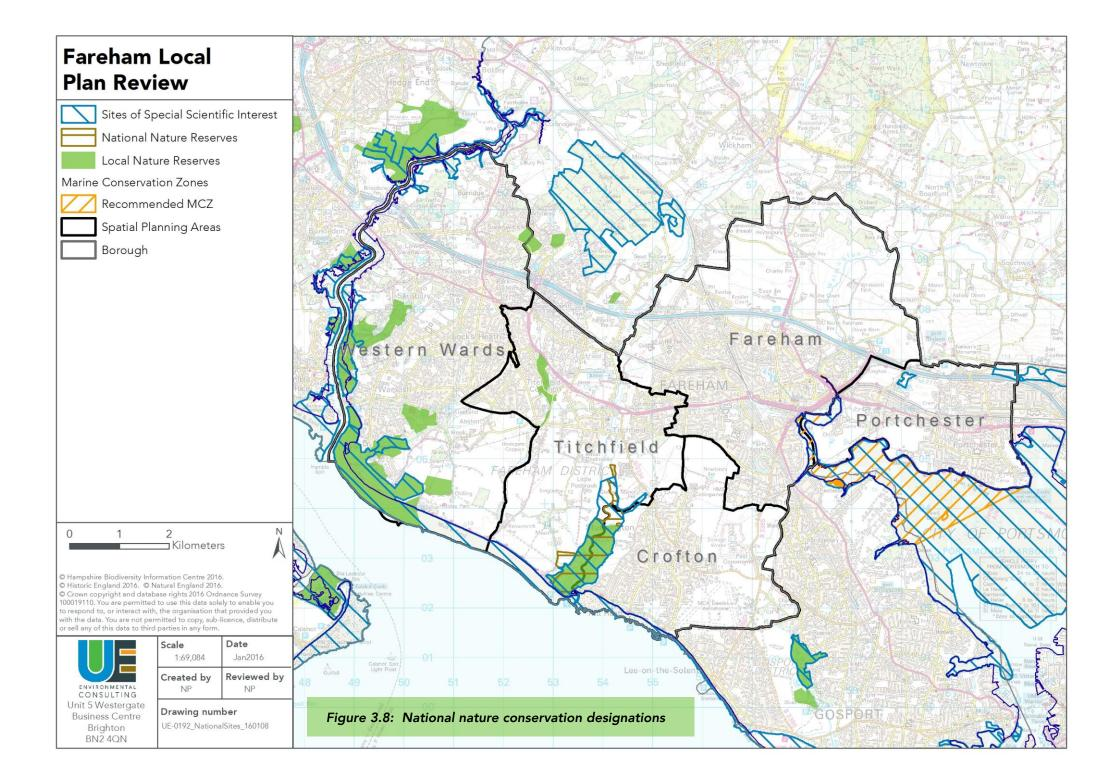


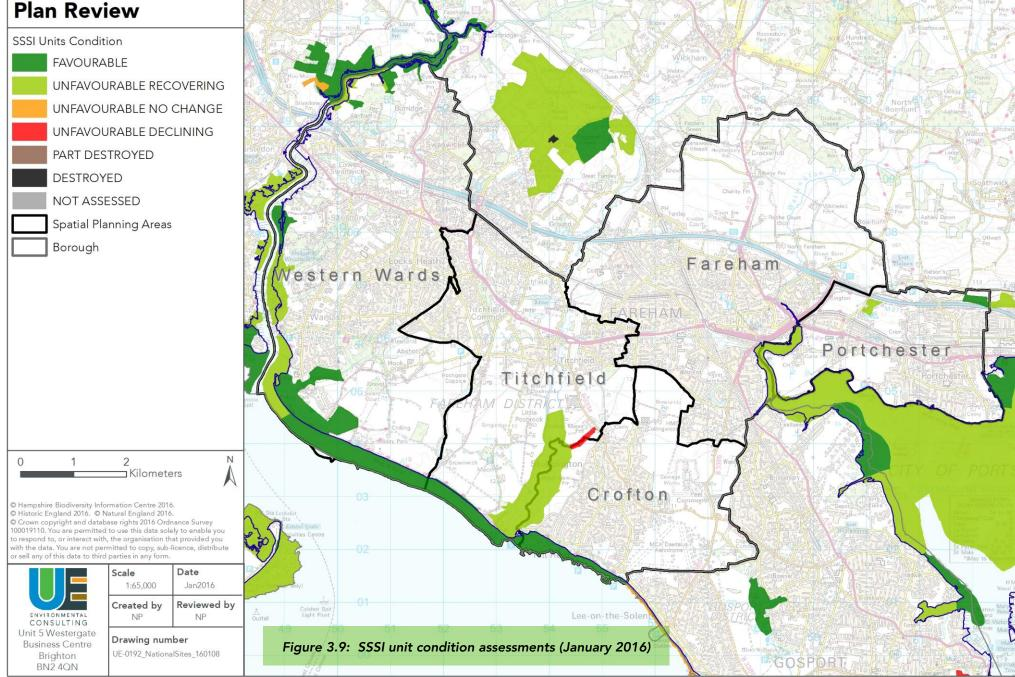


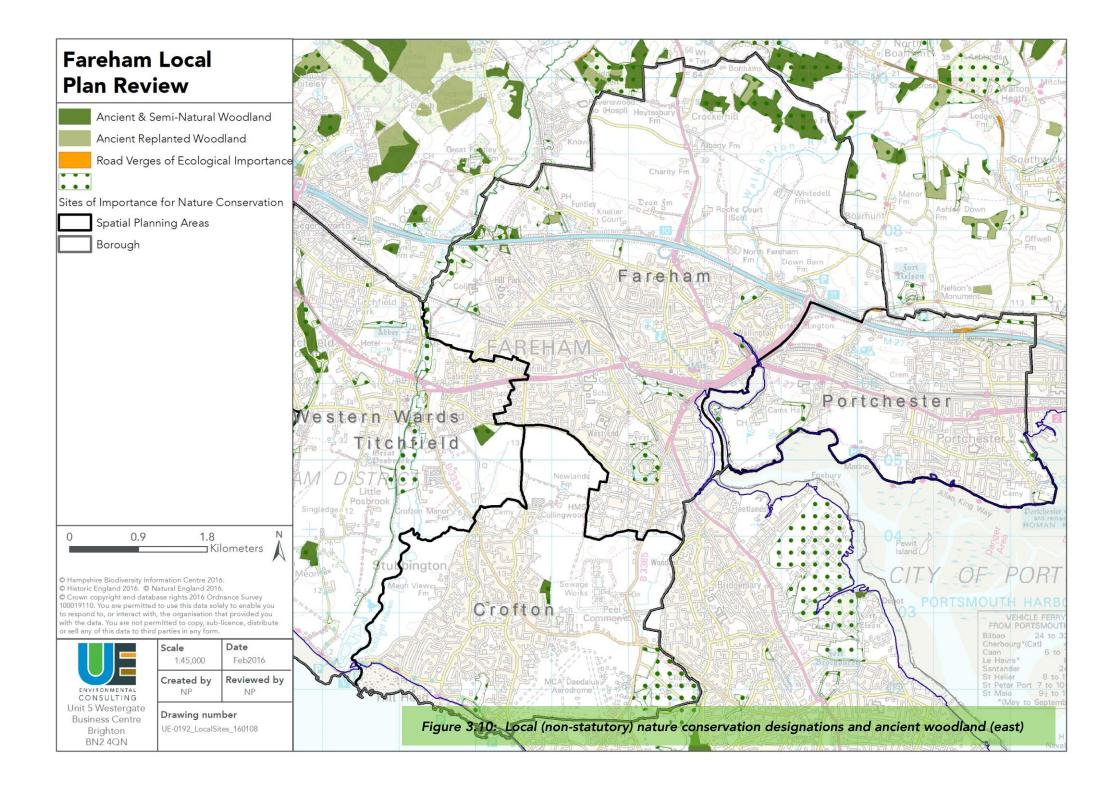


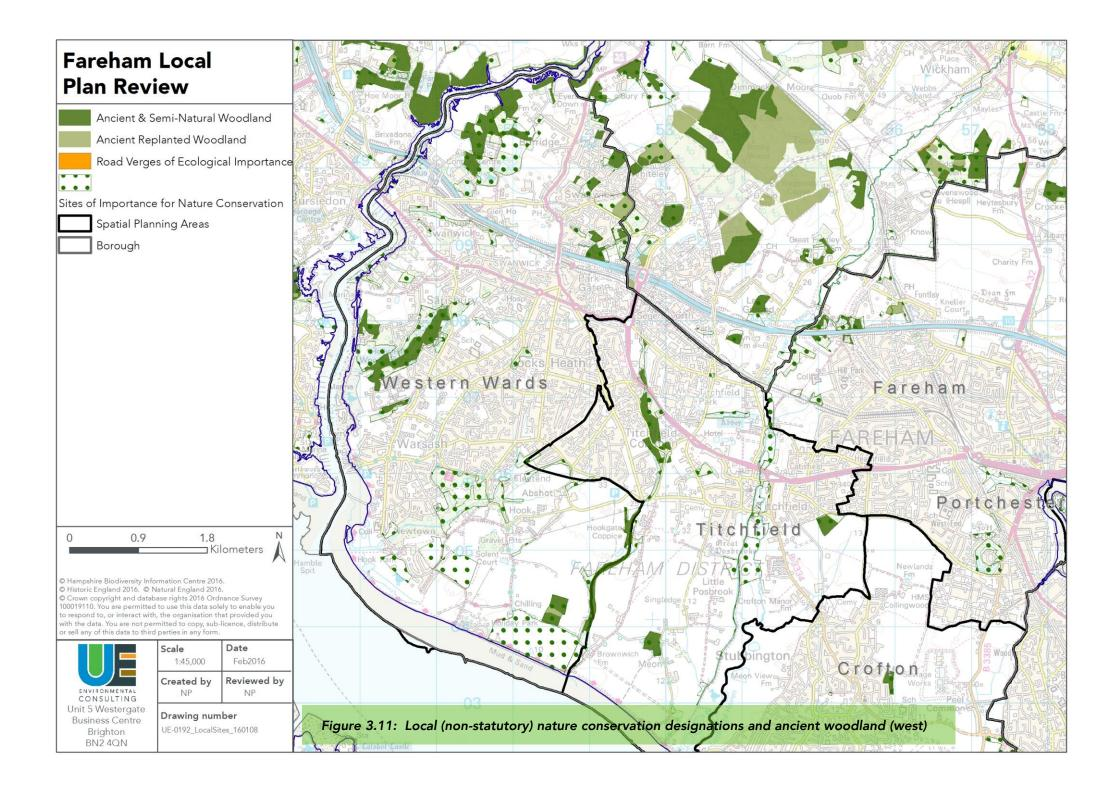


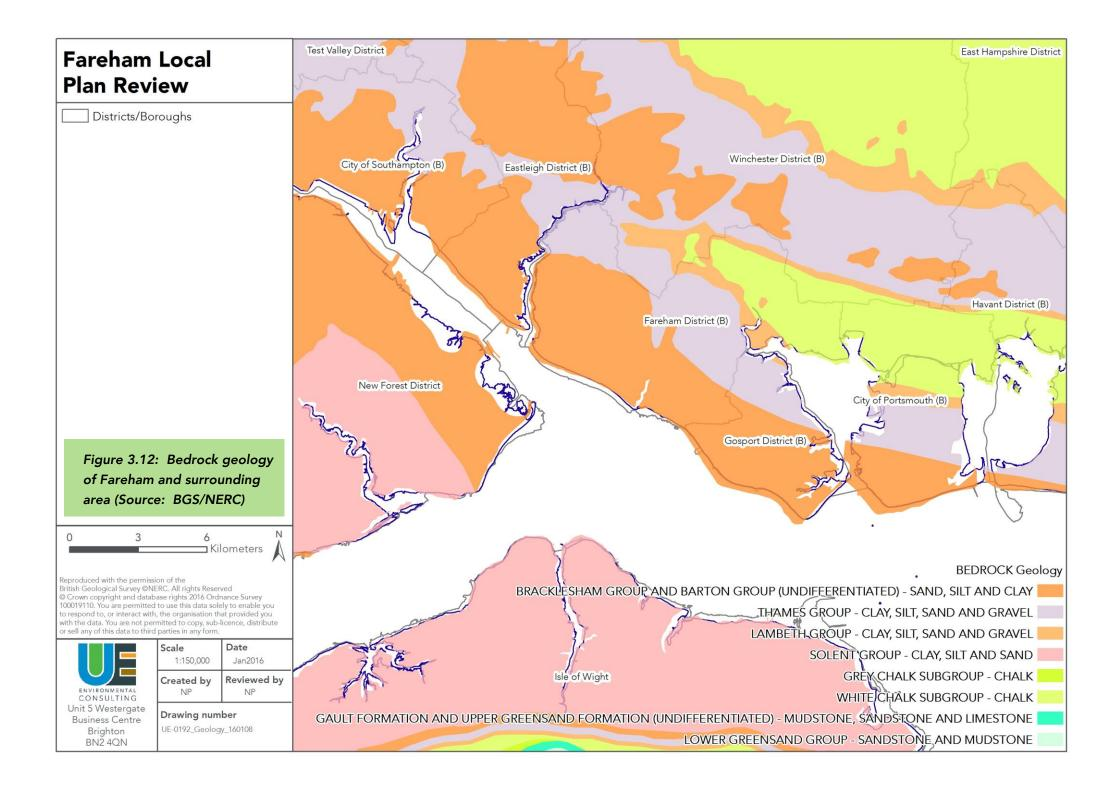












This page is intentionally blank.

4 Climate Change

4.1 Summary of Policy and Plan Review

- 4.1.1 Climate-related PPPs focus on both mitigating the causes of climate change and adapting to the effects of climate change. Commitments to reducing greenhouse gas emissions range from the international level to the sub-regional level. The PPPs address policy development across all sectors and at all levels, combining both demand management (reduced energy consumption and increased efficiency of use) and supply side measures (low carbon options including fuel mix and renewables). A number of the PPPs state specific targets to reduce emissions of greenhouse gases, including the 2015 Paris Agreement which will provide a legally binding framework for keeping the increase in global average temperature well below 2°C, and an aim to limit the increase to 1.5°C. This is led at the national level by the Climate Change Act 2008, which sets a legally binding target of at least a 34% cut in greenhouse gas emissions by 2020 and at least an 80% cut by 2050 against a 1990 baseline.
- 4.1.2 Adaptation measures proposed by the PPPs include a presumption against development in flood risk areas, appropriate design of new development, the promotion of new infrastructure such as sustainable drainage systems and improved maintenance to help address the changes that are likely to occur as a result of climate change. Through this approach the NPPF seeks to ensure that all types of flood risk are taken into account, over the long term, during the planning process to avoid inappropriate development in areas at risk of flooding, and to direct development away from areas of highest risk.
- 4.1.3 Policies and plans on climate change seek to ensure that new development and redevelopment is designed efficiently and in a way that reduces the need to travel and encourages walking, cycling and public transport use, and supports the provision of renewable energy. Green infrastructure and sustainable drainage systems should be provided alongside all development where feasible. Reductions in greenhouse gas emissions are required in order to assist with meeting national targets. This can be achieved by encouraging modal shift, good spatial planning for development, encouraging energy and resource efficiency and supporting renewable energy provision.

4.2 Greenhouse Gas Emissions: Sources & Trends

4.2.1 In 2013 Fareham borough had significantly lower per capita carbon dioxide emissions (5.3 tonnes CO₂) than county (6.6 tonnes) averages¹⁷ (Figure 4.1). Per capita emissions are also lower than the average for the South East (6.3 tonnes) and England (6.7 tonnes). Per capita CO₂ emissions in the borough fell by approximately 16% from 6.8 tonnes in 2005 to 5.8 tonnes in 2009, which was favourable compared to the Hampshire average where emissions fell by

¹⁷ DECC (June 2015): 2005 to 2013 UK local and regional CO₂ emissions: full dataset. Accessed online [7/1/16] at: https://www.gov.uk/government/statistics/uk-local-authority-and-regional-carbon-dioxide-emissions-national-statistics-2005-2013



approximately 13%, and similar to regional and national averages. Since 2009, CO_2 emissions have fluctuated, rising to 6.0 tonnes in 2010 before another fall and then remaining fairly constant thereafter. The figures for 2013 are among the lowest recorded for the period.

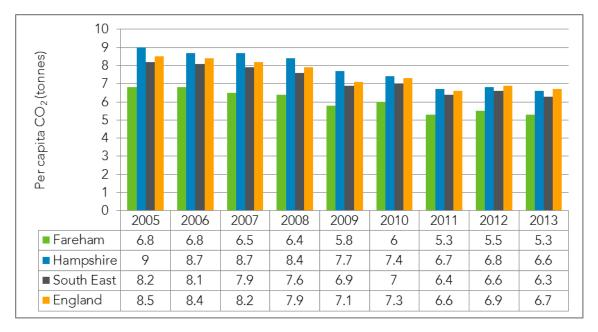


Figure 4.1: Per capita CO₂ emissions in Fareham in comparison to county, regional and England averages 2005-2013 (Source: DECC)

4.2.2 As Figure 4.2 and Figure 4.3 below highlight, in relation to CO₂ emissions by end user, between 2005 and 2013 the proportion of emissions originating from industrial and commercial sources in Fareham fell slightly from 33% to below 30%, with fluctuations in total emissions¹⁸. In the same period the proportion of emissions from domestic sources increased slightly from 35% to 37%. The proportion of emissions originating from road transport remained around 33-34% during the period. Emissions from road transport and household emissions are now the two largest contributors to CO₂ emissions in the borough (which is similar to the rest of the South East, though industry and commercial emissions are highest for all other UK regions). Emissions from land use change and forestry include carbon sequestration; as a result, Fareham's net emissions from this sector are negative for the period, though the figures are negligible.

4.3 Energy Consumption

4.3.1 According to total sub-national final energy consumption data for 2013, the average domestic consumption per household in Fareham borough is 16.5 tonnes of oil equivalent (megawatt hours; MWh)¹⁹. This is similar to the average for Hampshire (16.7 MWh), and slightly less than the averages for the South East (17.8 MWh) and England (17.3 MWh). Fareham derives less of its fuel from bioenergy than Hampshire, the South East and England, however it also consumes

¹⁸ Ibid.

¹⁹ DECC (2015): Sub-national total final energy consumption statistics: 2005-2013. Accessed online [7/1/16] at: https://www.gov.uk/government/uploads/system/uploads/attachment_data/file/481867/NOVEMBER_2015_-_Subnational_total_final_energy_consumption_statistics_FINAL.xlsx

less coal and petroleum products. The breakdown of consumption by fuel type for each of these areas is detailed in Figure 4.4.

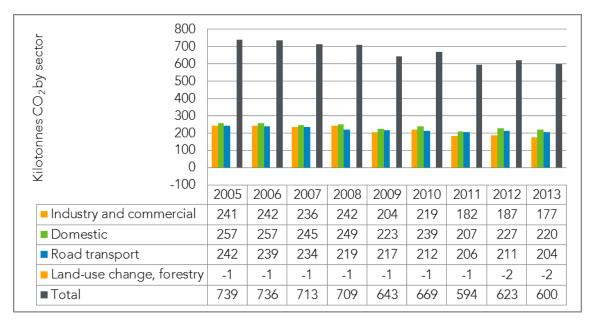


Figure 4.2: Emissions in Fareham by source 2005-2013 (kilotonnes CO2) (Source: DECC)

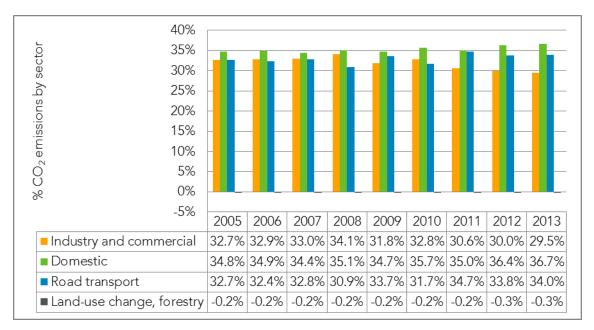


Figure 4.3: Emissions in Fareham by source 2005-2013 (percentage) (Source: DECC)

4.4 Effects of Climate Change

4.4.1 Climate change is likely to result in a range of direct and indirect effects on the natural and built environments, with current projections suggesting that the south east will experience hotter, drier summers and warmer, wetter winters. This could lead to more frequent and severe drought and flood events and may also impact on soil condition and both supply of and demand for water.



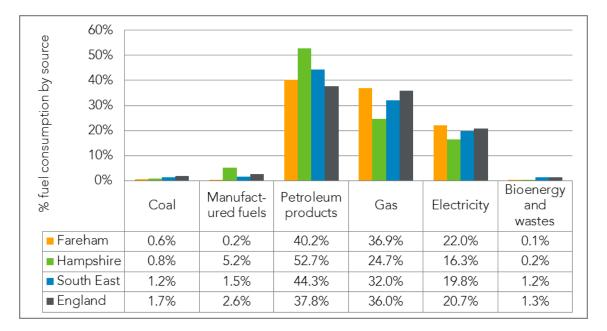


Figure 4.4: Consumption of fuel types in Fareham by proportion, 2013 (Source: DECC)

4.4.2 The outcome of research on the probable effects of climate change in the UK was released by the UK Climate Projections (UKCP09) team in 2009 (Murphy *et al.*, 2009). UKCP09 gives climate information for the UK up to the end of this century and projections of future changes to the climate are provided, based on simulations from climate models. Projections are broken down to a regional level across the UK and are shown in probabilistic form, which illustrate the potential range of changes and the level of confidence in each prediction. Table 4.1 shows central estimates for a medium emissions scenario for the South East River Basin District within which the borough of Fareham lies.

Table 4.1:	Central	Estimates	for	Medium	Emission	Scenarios	for	the	South	East	River
Basin Distric	ct (Sourc	e: DEFRA)									

Potential Change	In the 2020s	In the 2050s
Hotter Summers	+1.6°C	+2.3°C
Drier Summers	-8% change in rainfall	-20% change in rainfall
Warmer Winters	+1.4°C	+2.2°C
Wetter Winters	+1% change in rainfall	-2% change in rainfall

- 4.4.3 As highlighted by the research, the effects of climate change for the South East's climate by 2050 for a medium emissions scenario are likely to be as follows:
 - Under medium emissions, the central estimate of increase in <u>winter mean temperature</u> is 2.2°C; it is very unlikely to be less than 1.1°C and is very unlikely to be more than 3.4°C. A wider range of uncertainty is from 0.9°C to 3.8°C.
 - Under medium emissions, the central estimate of increase in <u>summer mean temperature</u> is 2.7°C; it is very unlikely to be less than 1.3°C and is very unlikely to be more than 4.6°C. A wider range of uncertainty is from 1.1°C to 5.2°C.

- Under medium emissions, the central estimate of increase in <u>summer mean daily</u> <u>maximum temperature</u> is 3.7°C; it is very unlikely to be less than 1.4°C and is very unlikely to be more than 6.5°C. A wider range of uncertainty is from 1.2°C to 7.3°C.
- Under medium emissions, the central estimate of increase in <u>summer mean daily</u> <u>minimum temperature</u> is 2.9°C; it is very unlikely to be less than 1.3°C and is very unlikely to be more than 5.1°C. A wider range of uncertainty is from 1.2°C to 5.7°C.
- Under medium emissions, the central estimate of change in <u>annual mean precipitation</u> is 0%; it is very unlikely to be less than -4% and is very unlikely to be more than 6%. A wider range of uncertainty is from -5% to 6%.
- Under medium emissions, the central estimate of change in <u>winter mean precipitation</u> is 16%; it is very unlikely to be less than 2% and is very unlikely to be more than 36%. A wider range of uncertainty is from 1% to 40%.
- Under medium emissions, the central estimate of change in <u>summer mean precipitation</u> is –18%; it is very unlikely to be less than –40% and is very unlikely to be more than 7%. A wider range of uncertainty is from –42% to 16%.
- 4.4.4 Figure 4.5 to Figure 4.7 present a series of graphs to illustrate UKCP09 information for the South East region over a wider timescale to the end of the century. This is presented in five (10, 33, 50, 67 and 90%) probability levels for each 30-year time period.
- 4.4.5 Resulting from these changes, a variety of risks exist for the South East. The risks relevant to Fareham borough resulting from climate change are listed in Table 4.2. The health impacts of climate change are most likely to affect older people. Fareham borough has an ageing population with 28% aged over 60 years compared to the national average of 23%.

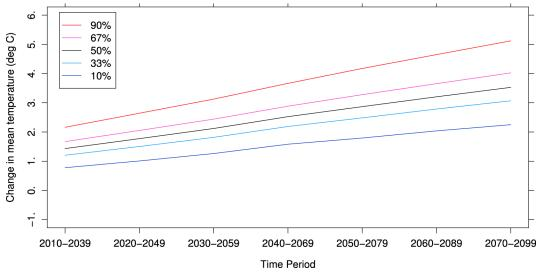


Figure 4.5: Changes in mean temperature in the South East to 2099 as a result of a medium emissions scenario (Source: UK Climate Projections 09)

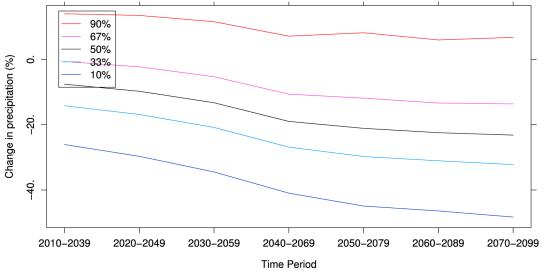


Figure 4.6: Changes in summer mean precipitation in the South East to 2099 as a result of a medium emissions scenario (Source: UK Climate Projections 09)

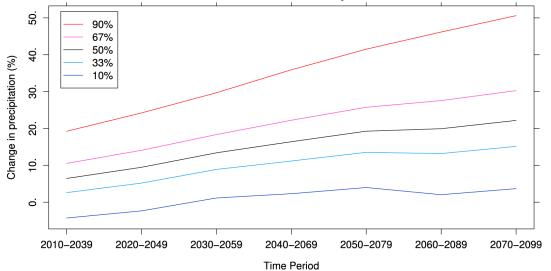


Figure 4.7: Changes in winter mean precipitation in the South East to 2099 as a result of a medium emissions scenario (Source: UK Climate Projections 09)

Environmental effects	Socio-economic effects
 Effects on water resources from climate change Reduction in availability of surface water in reservoirs and rivers for abstraction in summer Adverse effect on water quality from low river levels and turbulent rivers flow after heavy rain and a reduction of water flow Increased risk of flooding, including increased vulnerability to 1:100 year floods 	 Increased incidence of heat related illnesses and deaths during the summer Increase incidence of illnesses and deaths related to exposure to sunlight (e.g. skincancer, cataracts) Increased incidence of pathogen related diseases (e.g. legionella and salmonella) Increase in health problems related to rise in local ozone levels during summer Increased risk of injuries and deaths due to increased number of storm events Deterioration in working conditions due to increased

Environmental effects	Socio-economic effects
 Changes in insurance provisions for flood damage A need to increase the capacity of wastewater treatment plants and sewers A need to upgrade flood defences Increased likelihood of summer droughts and soil and water deficits, 	 temperatures Changes to global supply chain Increased difficulty of food preparation, handling and storage due to higher temperatures An increased move by the insurance industry towards a more risk-based approach to insurance underwriting, leading to higher cost premiums for
leading to demand for increased irrigation Soil erosion due to flash flooding	 business Increased demand for air-conditioning Increased drought and flood related problems such
 Loss of species that are at the edge of their southerly distribution 	as soil shrinkages and subsidence Impacts from an increased number of tourists due to
 Spread of species at the northern edge of their distribution Impact on the amount of grassland from 	 warmer weather Risk of rail tracks buckling and road surfaces melting more frequently due to increased temperature
a reduction in summer rainfall	 Flooding of roads and railways

4.4.6 In November 2006, Hampshire County Council established a Commission of Inquiry on climate change. The Commission revealed that rising sea levels would be a particular problem for Fareham borough, with impacts relating to increased flooding and reduced access to coastal paths (HCC, 2007). At the time of the study, 1,616 dwellings in Fareham borough were located in flood zones 2 and 3, set to rise to 1,963 dwellings by 2060 as a result of predicted sea level rise. Furthermore, the well-used footpath along the east bank of the River Hamble from Swanwick to Warsash (in the Western Wards Spatial Planning Area) lies atop an embankment protected by ad hoc defences. These have been eroded over time and remain in a poor state of repair in some locations, with overtopping of the embankment by the sea already a regular occurrence, and likely to worsen with rising sea levels.

4.5 Climate Changes Adaptation

- 4.5.1 No formal climate change adaptation plan has been implemented by Fareham Borough Council. However, there are provisions in the NPPF for local authorities to identify Coastal Change Management Areas (CCMA) in their Local Plans for areas likely to be affected by coastal change (physical change to the shoreline through erosion, coastal landslip, permanent inundation or coastal accretion; Environment Agency, 2015).
- 4.5.2 Fareham Borough Council designated two CCMAs in its Local Plan Part 2: Development Sites and Policies, adopted in 2015. The CCMA from Hook Spit to Workman's Lane was proposed as a result of likely permanent inundation due to overtopping of the existing seawall, following the establishment of a policy of no active intervention in the Shoreline Management Plan. The second, from Hook Park to Meon Shore, was proposed as a result of erosion risk along a line of cliffs where again there is a policy of no active intervention. CCMAs facilitate the process of change over time while managing their impacts.

4.6 Spatial Context

- 4.6.1 The climate of Fareham borough is expected to change over the next century, with summers becoming hotter and drier, and winters becoming milder and wetter. This could have implications for human health, business continuity, biodiversity and the environment, with more frequent and severe heat waves and storm water flooding likely to occur. The borough's coastal location means it could also be at risk of flooding and coastal erosion from sea level rise and storm surges, particularly in the Western Wards Spatial Planning Area.
- 4.6.2 The impacts of climate change are likely to be felt most in densely urbanised areas (such as Fareham), where temperature extremes and more frequent and intense storm water flood events are most likely to affect people and businesses. Despite these predicted impacts, Fareham Borough Council does not yet have a formal plan for dealing with climate change. The borough does have significantly lower per capita carbon emissions than the average for Hampshire, the South East and England, however, and these have been decreasing most years since 2005.

4.7 Likely Evolution of the Baseline in the absence of the Local Plan Review

- 4.7.1 If the Local Plan Review is not adopted, it is assumed that relevant policies in the current Local Plan and National Planning Policy would apply. Baseline trends relevant to climate change that may continue under such a scenario include:
 - Increases in mean winter and summer temperatures.
 - Increases in mean precipitation during winter and decreases in mean precipitation during summer.
 - Increased frequency of extreme weather events.
 - Increase in risks associated with climate change.
 - > Per capita emissions are likely to continue to decrease.
 - Emissions from road transport and households are likely to continue to be the two largest inputs to greenhouse gas emissions in the borough.
 - Road traffic use in and around the borough may increase as the economic climate improves and South Hampshire's population increases. This could lead to increases in greenhouse gas emissions.
 - New developments may not include the incorporation of features which will maximise the resilience of the borough to the effects of climate change, such as sustainable drainage systems and green and blue infrastructure provision, although these are addressed by the Green Infrastructure Strategy for Fareham Borough (2014b).

4.8 Key Issues

4.8.1 Key issues for climate change relevant to the Local Plan Review are:



- Potential increases in greenhouse gas emissions linked to an increase in the built footprint of the borough. This includes increased car use and travel, housing provision and employment.
- Per capita emissions in the borough are significantly lower than Hampshire averages, and lower than the averages for the South East and England, and per capita emissions have been falling at a faster rate than that seen for Hampshire. The Local Plan Review should therefore seek to support continued and ongoing reductions in per capita emissions in the borough.
- Road transport and domestic emissions are the two largest contributors to carbon dioxide emissions in the borough. The Local Plan Review should seek to limit emissions from these sources through energy efficiency, renewable energy provision, promotion of sustainable transport, and by reducing the need to travel through planning.
- The Local Plan Review should seek to support adaptation to risks linked to climate change through appropriate design and layout, and the incorporation of features which will maximise the resilience of the borough to the effects of climate change, such as sustainable drainage systems and green and blue infrastructure provision.

This page is intentionally blank.

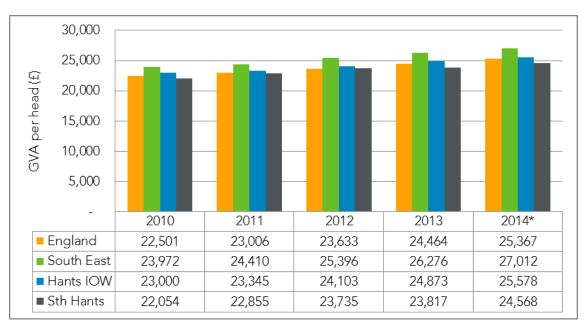
5 Economic Factors

5.1 Summary of Policy and Plan Review

5.1.1 Achieving and maintaining high and stable levels of economic growth and employment are key aims of the strategies at UK and European levels. European strategies aim to make the European Union more dynamic and competitive. Other objectives include improvements to the education system to increase skills levels in both children and adults; and improved productivity and innovation, particularly with regards to technology. At a national level, policies set out to encourage businesses to employ highly-skilled people who have the potential to turn innovation into commercial opportunity. At a regional and local level, emphasis is placed on improvements to the cultural and visitor economy; enterprise and inward investment; and the use of Information and Communications Technology (ICT) to improve efficiency and skills.

5.2 Economic Sectors

5.2.1 Gross Value Added (GVA) per head of population in South Hampshire in 2014 was £24,568, slightly lower than the Hampshire and Isle of Wight and England averages, and further behind the South East England rate²⁰. This pattern has been consistent for at least the last five years, except in 2012 when the South Hampshire figure moved slightly ahead of that for England; see Figure 5.1. Data are not available for Fareham borough.



* Provisional data

Figure 5.1: Gross Value Added (Income Approach) per head of population at current prices (£), 2010-2014 (Source: ONS, 2015)

²⁰ ONS (2015): *Regional Gross Value Added (Income Approach), 1997 o 2014.* Accessed online [19/1/16] at: http://www.ons.gov.uk/ons/datasets-and-tables/index.html



5.2.2 In South Hampshire in 2014, as shown in Table 5.1, the sector of the economy with the highest GVA was distribution, transport, accommodation and food with £2,074million, followed closely by real estate activities (£1,924million) and production (£1,800million)²¹. This trend has been broadly consistent for the last five years. Public administration, education and health, business service activities, and manufacturing are also significant economic sectors in the sub-region. The sector of the economy with the lowest GVA in South Hampshire was agriculture, forestry and fisheries with £23million. Data are not available for Fareham borough.

Sector (South Hampshire)	2010	2011	2012	2013	2014*
Agriculture, forestry and fishing	14	14	16	22	23
Production	1,553	1,585	1,662	1,777	1,800
Manufacturing	1,269	1,371	1,430	1,462	1,472
Construction	661	693	719	721	767
Distribution; transport; accommodation & food	1,872	1,897	2,019	1,964	2,074
Information and communication	498	557	585	661	643
Financial and insurance activities	490	457	481	506	521
Real estate activities	1,535	1,681	1,782	1,832	1,924
Business service activities	1,109	1,284	1,400	1,288	1,450
Public administration; education; health	1,529	1,537	1,499	1,477	1,485
Other services and household activities	399	381	378	383	363
All industries	9,661	10,084	10,541	10,632	11,048

Table 5.1: Gross Value Added (Income Approach) by industry at current prices (£million) in South Hampshire, 2010-2014 (Source: ONS, 2015)

* Provisional data

5.2.3 In Fareham, as can be seen in Table 5.2, the professional, scientific and technical broad industry group had the highest number of business units in 2013 with 710²². This is reflected in Hampshire as well as on a regional level in the South East, and on a national scale in England. Public administration and defence had the lowest number of business units at 20, which is also the same in Hampshire, the South East and England.

Table 5.2: Number of local business units in VAT and/or PAYE based enterprises, by industry in 2013 (Source: ONS, 2013)

Sector	Fareham	Hampshire	South East	England
Agriculture, forestry & fishing	50	1,950	11,740	98,795
Production	310	3,660	20,875	130,935
Construction	655	7,265	44,310	227,875

²¹ Ibid.

²² ONS (2013): UK Business: Activity, Size and Location, 2013. Accessed online [19/1/16] at: <u>http://www.ons.gov.uk/ons/datasets-and-tables/index.html</u>

Sector	Fareham	Hampshire	South East	England
Motor trades	145	1,890	11,780	66,160
Wholesale	220	2,640	18,135	108,505
Retail	400	5,495	38,460	239,340
Transport & storage (inc. postal)	130	1,720	11,770	72,090
Accommodation & food services	215	3,030	22,950	138,820
Information & communication	340	5,320	36,230	159,470
Finance & insurance	120	1,375	9,185	57,240
Property	165	2,095	13,565	82,595
Professional, scientific & technical	710	10,390	69,185	340,970
Business administration & support services	350	4,290	30,305	156,455
Public administration and defence	20	420	2,740	20,530
Education	140	1,615	10,065	56,140
Health	245	2,945	21,125	126,695
Arts, entertainment, recreation & other services	295	4,005	28,245	151,730
TOTAL	4,510	60,105	400,665	2,234,345

5.3 Business Demography

5.3.1 Table 5.3 highlights a fluctuating trend in the number of new births of enterprises between 2009 and 2014²³. Despite this, the overall number of new enterprises has increased on a national, regional, county and local level. Since 2010 there has been an upward trend in new enterprises on a national and regional scale, however this is not mirrored on a county and local level where fluctuation has occurred throughout the six year period and the number of new businesses created fell back in 2014.

Year	Fareham	Hampshire	South East	England
2009	390	5,015	36,320	209,035
2010	425	5,300	36,910	207,520
2011	395	5,640	40,775	232,460
2012	450	5,745	41,245	239,975
2013	585	7,220	50,895	308,770
2014	555	7,135	51,280	313,200

Table 5.3: Number of new births of enterprises 2009-2014 (Source: ONS, 2015)

²³ ONS (2015): *Business Demography, 2014.* Accessed online [19/1/16] at: http://www.ons.gov.uk/ons/datasets-and-tables/index.html

5.3.2 By contrast Table 5.4 shows that the annual rate of business deaths in Fareham has generally fallen over the last six years from 535 in 2009 to 415 in 2013, before rising slightly to 445 in 2014²⁴. This differs slightly from county and regional rates which fell between 2009 and 2011 before rising again in 2012, falling in 2013 and then remaining constant; national rates mirrored this trend between 2009 and 2013 but rose again in 2014.

Year	Fareham	Hampshire	South East	England
2009	535	6,270	42,550	247,150
2010	495	5,705	38,285	219,030
2011	440	5,260	35,855	202,365
2012	425	5,555	39,000	221,780
2013	415	5,230	36,795	209,525
2014	445	5,210	36,765	217,175

Table 5.4: Number of deaths of enterprises 2009-2014 (Source: ONS, 2015)

5.3.3 The total number of VAT and/or PAYE based local business units decreased in Fareham by 350 units from 2009 to 2013; see Table 5.5²⁵. There was a slight increase from 2011 to 2012, however, it decreased again from 2012 to 2013. This trend is consistent with the South East and the England trend.

Table 5.5: Total number of all VAT and/or PAYE based local units 2009-2013 (Source: ONS, 2013)

Year	Fareham	South East	England
2009	4,860	402,895	2,237,555
2010	4,670	394,505	2,183,845
2011	4,515	390,465	2,161,190
2012	4,540	399,755	2,218,205
2013	4,510	400,690	2,234,320

5.3.4 In 2013, as can be seen in Figure 5.2, 44.1% of enterprises were 10 or more years old, which is 1.2% higher than in the South East and 1.3% higher than in England²⁶. The lowest proportion (11.3%) of businesses were between 2 and 3 years old in Fareham. This trend is broadly mirrored in Hampshire, the South East and in England, although Fareham had proportionately fewer businesses in the 2-3 year age class in 2013.

²⁶ Ibid.

²⁴ Ibid.

²⁵ ONS (2013): UK Business: Activity, Size and Location, 2013. Accessed online [19/1/16] at: <u>http://www.ons.gov.uk/ons/datasets-and-tables/index.html</u>

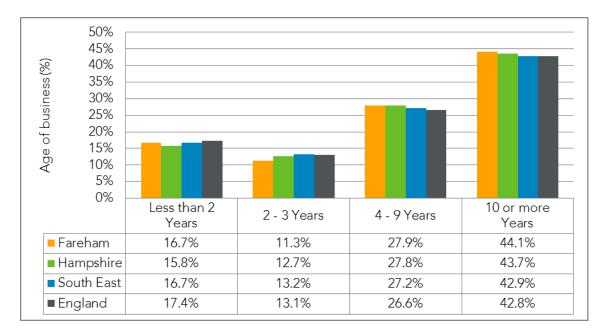


Figure 5.2: Percentage of Businesses by Age in 2013 (Source: ONS, 2013)

5.4 Employment Sectors

5.4.1 In Fareham the broad industrial sector which employed the greatest number of people in 2013 was the retail sector, followed closely by business administration & support services, health, education and manufacturing; see Table 5.6 27. These five sectors were also the top five employers at county and national levels, but on a regional scale professional, scientific and technical jobs edged out manufacturing. The sector with the fewest employees in Fareham was agriculture, forestry & fishing, followed by mining, quarrying & utilities and property.

Table 5.6: Employees by broad industry (100s), June 2015 (Source: ONS, 2016)

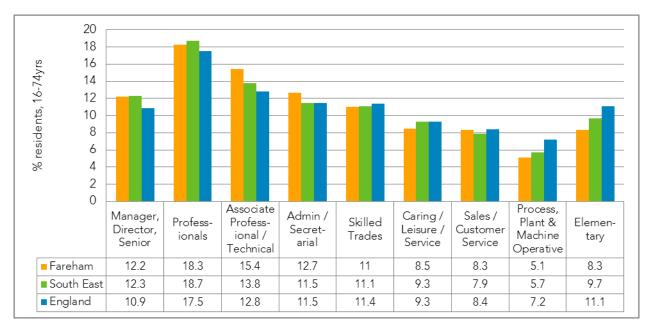
Industry	Fareham	Hants	Sth East	GB
Agriculture, forestry & fishing	0	600	27,900	193,800
Mining, quarrying & utilities	400	5,500	42,800	348,500
Manufacturing	4,600	48,700	243,800	2,298,700
Construction	2,600	31,900	179,200	1,184,700
Motor trades	800	10,500	73,700	474,100
Wholesale	2,200	27,200	179,900	1,094,000
Retail	5,300	60,400	404,500	2,717,800
Transport & storage (inc. postal)	3,100	20,600	156,400	1,203,000
Accommodation & food services	3,200	43,400	278,700	1,897,700
Information & communication	1,800	36,800	238,600	1,087,400

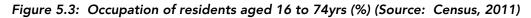
²⁷ ONS (2014): *Business Register and Employment Survey*. Accessed online [20/1/16] at: http://www3.hants.gov.uk/factsandfigures/figures-economics/business-2.htm



Industry	Fareham	Hants	Sth East	GB
Financial & insurance	1,600	19,100	124,800	1,010,000
Property / real estate	500	7,800	52,100	456,100
Professional scientific & technical	2,900	44,500	307,200	2,141,000
Business administration & support services	4,900	46,800	305,700	2,276,400
Public administration & defence	3,200	20,100	138,200	1,313,100
Education	4,700	55,100	402,200	2,578,800
Health	4,800	61,500	471,300	3,672,000
Arts, entertainment, recreation & other services	1,600	28,700	196,500	1,229,500

5.4.2 Figure 5.3 shows that in Fareham the greatest proportion of people (18.3%) were working in professional occupations in 2011. In the South East and in England professional occupations were also the most common occupation. The balance of occupations in Fareham is broadly similar to that of England as a whole, but with a greater proportion of managers, directors and senior officials, and fewer process, plant and machine operatives and people in elementary occupations.





5.4.3 Table 5.7 shows that Fareham's median resident earnings for males, females, all workers and full time workers are all above the UK's median resident earnings²⁸. In 2014 all workers in Fareham were on average paid £61 more per week than the UK average.

http://www3.hants.gov.uk/factsandfigures/keyfactsandfigures/key-facts/kf-fareham.htm#pay



²⁸ Hampshire County Council: Key Fact and Figures. Accessed online [20/1/16] at:

Table 5.7: Median resident weekly earnings in 2014 (Source: Annual Survey of Hours andEarnings 2014, National Statistics)

Average gross weekly (median resident earnings)	Fareham (£)	UK (£)
Males	589	507
Females	355	330
All workers	479	418
Full time workers	554	518

5.5 Land Supply

5.5.1 In April 2015 the available industrial and office land supply²⁹ with permitted/agreed use classes of A2, B1, B2 and B8 was 84,349m²; see Table 5.8. This is around 5.5% of the total available supply for Portsmouth, Southampton and Hampshire³⁰. In addition there were 9,351m² of permitted retail and leisure floorspace³¹ in the borough in 2015³².

Table 5.8: Industrial and office land & floorspace supply (Source: HCC, 2015)

Area	A: Permitted (m ²)	B: Permitted (ha)	C: Not permitted (ha)	Total B+C (ha)
Fareham	84,349	50.55	5.97	56.52
Cities+Hampshire	1,538,664	593.10	189.13	782.23

Table 5.9: Retail & leisure floorspace supply (Source: HCC, 2015)

Area	A1 Retail (m²)	A3/4/5 Retail (m²)	D2 Leisure (m ²)	C1 Bedrooms
Fareham	3,704	883	4,764	27
Cities+Hampshire	207,422	17,984	88,936	2,201

5.6 Education and Skills

5.6.1 Table 5.10 indicates an overall increasing trend in the number of 16-18 year olds entered for Level 3 Qualifications from September 2005 to August 2014³³. On a regional level, in the South

http://www.neighbourhood.statistics.gov.uk/dissemination/LeadKeyFigures.do?a=7&b=6275101&c=fareham&d=13&e=5&g=64297 75&i=1001x1003x1004&o=362&m=0&r=1&s=1453987118332&enc=1



²⁹ Includes sites with planning permission, sites permitted subject to legal agreement, and commitments in local plans, local development frameworks, and policy statements, with a floorspace greater than 200m².

³⁰ Hampshire County Council: Industrial Land & Office Floorspace Supply. Accessed online [20/1/16] at:

http://www3.hants.gov.uk/factsandfigures/land-supply/industrial_land___office_floorspace_supply.htm

³¹ Includes sites with planning permission, sites permitted subject to legal agreement, and commitments in local plans and adopted policy statements, with a floorpssace greater than 200m² or more than 10 hotel bedrooms.

³² Hampshire County Council: Industrial Land & Office Floorspace Supply. Accessed online [20/1/16] at:

http://www3.hants.gov.uk/factsandfigures/land-supply/retail_and_leisure_floorspace.htm

³³ Neighbourhood Statistics: Key Figures for Education, Skills and Training, 2011. Accessed online [20/1/16] at :

East there is also an upward trend, with fluctuations within the time period. However on a local scale in Fareham there has been significant fluctuations between 2005 and 2014, resulting in an overall decrease in the total number of students entered for a level 3 Qualification.

Table 5.10:16-18 year old students entered for Level 3 Qualifications (total persons)(Source: Census, 2011)

Period	Fareham	South East	England
Sep 2013 to Aug 2014	827	60,097	362,952
Sep 2012 to Aug 2013	818	57,780	358,474
Sep 2011 to Aug 2012	873	57,934	346,833
Sep 2010 to Aug 2011	852	54,713	335,681
Sep 2009 to Aug 2010	878	55,134	341,563
Sep 2008 to Aug 2009	766	50,739	315,080
Sep 2007 to Aug 2008	792	48,054	294,816
Sep 2006 to Aug 2007	760	47,592	282,120
Sep 2005 to Aug 2006	834	45,548	276,424

5.6.2 In England, Figure 5.4 shows an overall increasing trend in the number of pupils at the end of Key Stage 4 achieving 5+ A*-C grades³⁴. This is reflected at a regional and local scale but Fareham has a higher percentage of pupils achieving 5+ A*-C grades than both regional and national levels. However, between September 2012 and August 2014 there was a significant decrease at all three scales as a result of changes to the way in which papers are graded, although this is less pronounced in Fareham.

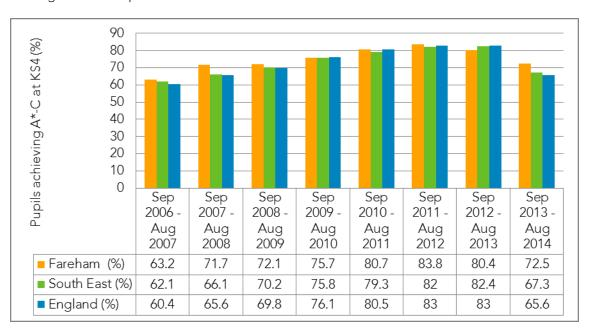


Figure 5.4: All pupils at the end of KS4 achieving 5+ A*-C (%) (Source: Census, 2011)

³⁴ Ibid.

5.6.3 Figure 5.5 shows that most people in Fareham had Level 4 Qualifications and above in 2011³⁵, and this trend can also be seen at the South East and national scales. Fareham has a greater proportion of people in apprenticeships than the regional or national averages, and a smaller proportion of people without any qualifications.

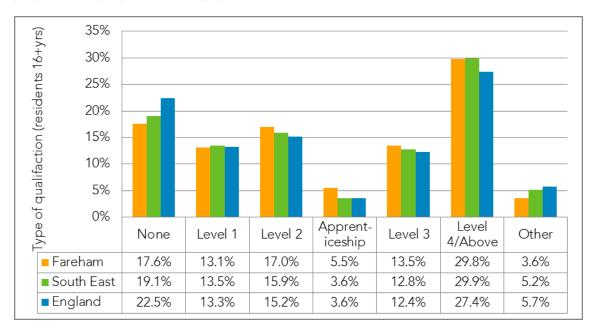


Figure 5.5: Working age population by type of qualification (%) (Source: Census, 2011)

5.7 Schools Capacity

5.7.1 The Hampshire School Place Planning Framework 2013-2018 (HCC, 2013) presents currently available data on schools capacity and projected shortfalls for Fareham borough. The borough is sub-divided into four primary school planning areas and two secondary school planning areas. Table 5.11 and Table 5.12 set out the current and projected capacity figures for 2013 and 2018 in each of these areas. The data show that, in 2013, there was expected to be sufficient secondary school capacity to meet population growth, but there are significant and widespread capacity constraints in primary school provision which is most acute in Crofton and Portchester. However, much of this shortfall is derived from out-of-borough recruitment from Gosport and Portsmouth.

Table 5.11: Projected primary school capacity in Fareham planning areas (HCC, 2013)	Table 5.11:	Projected primar	y school capacity in Fa	Fareham planning areas (HCC, 2013)	
---	-------------	------------------	-------------------------	------------------------------------	--

Variable	October 2013	Forecast 2018	
Fareham Central / East			
Number of Infant/Primary/Junior Schools:	11	11	
Total Planning Area Primary Age Capacity:	2,946	2,946	
Total Planning Area Primary Age Number on Roll:	2,745	2,957	
% Surplus Capacity	7%	0%	



Variable	October 2013	Forecast 2018
Crofton		
Number of Infant/Primary/Junior Schools:	4	4
Total Planning Area Primary Age Capacity:	1,043	1,043
Total Planning Area Primary Age Number on Roll:	1,053	1,160
% Surplus Capacity	-1%*	-10%*
Portchester		
Number of Infant/Primary/Junior Schools:	5	5
Total Planning Area Primary Age Capacity:	1,401	1,401
Total Planning Area Primary Age Number on Roll:	1,318	1,593
% Surplus Capacity	6%	-12%*
Fareham West / North / Whiteley		
Number of Infant/Primary/Junior Schools:	11	11
Total Planning Area Primary Age Capacity:	3,821	4,136
Total Planning Area Primary Age Number on Roll:	3,684	3,892
% Surplus Capacity	4%	6%

Table 5.12: Projected secondary school capacity in Fareham planning areas (HCC, 2013)

Variable	October 2013	Forecast 2018	
Fareham Central / East			
Number of Secondary Schools:	4	4	
Total Planning Area School Capacity:	3,947	3,947	
Total Planning Area Number on Roll:	3,524	3,561	
% Surplus Capacity	11%	10%	
Fareham West / North / Whiteley			
Number of Secondary Schools:	2	2	
Total Planning Area School Capacity:	2,807	2,852	
Total Planning Area Number on Roll:	2,518	2,502	
% Surplus Capacity	10%	12%	

5.8 Spatial Context

5.8.1 Indices of Deprivation (DCLG, 2015) for Employment, Income, and Education, skills and training are mapped spatially for Fareham borough on Figure 5.6, Figure 5.7 and Figure 5.8. These figures show that, in general, the Western Wards and Crofton Spatial Planning Areas are among the least deprived communities in the country. The same can be said for north Titchfield but the rural areas are less advantaged. Fareham and Portchester have pockets of more deprived areas, with communities in west and south Fareham most affected by deprivation.

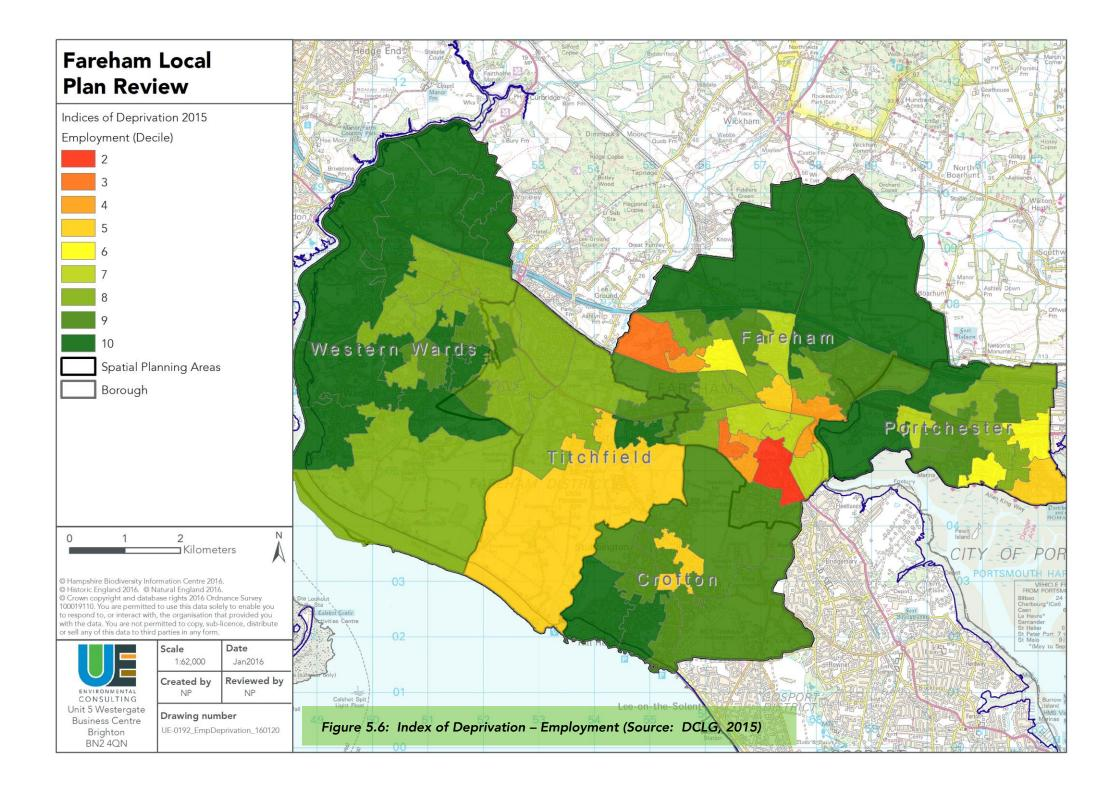


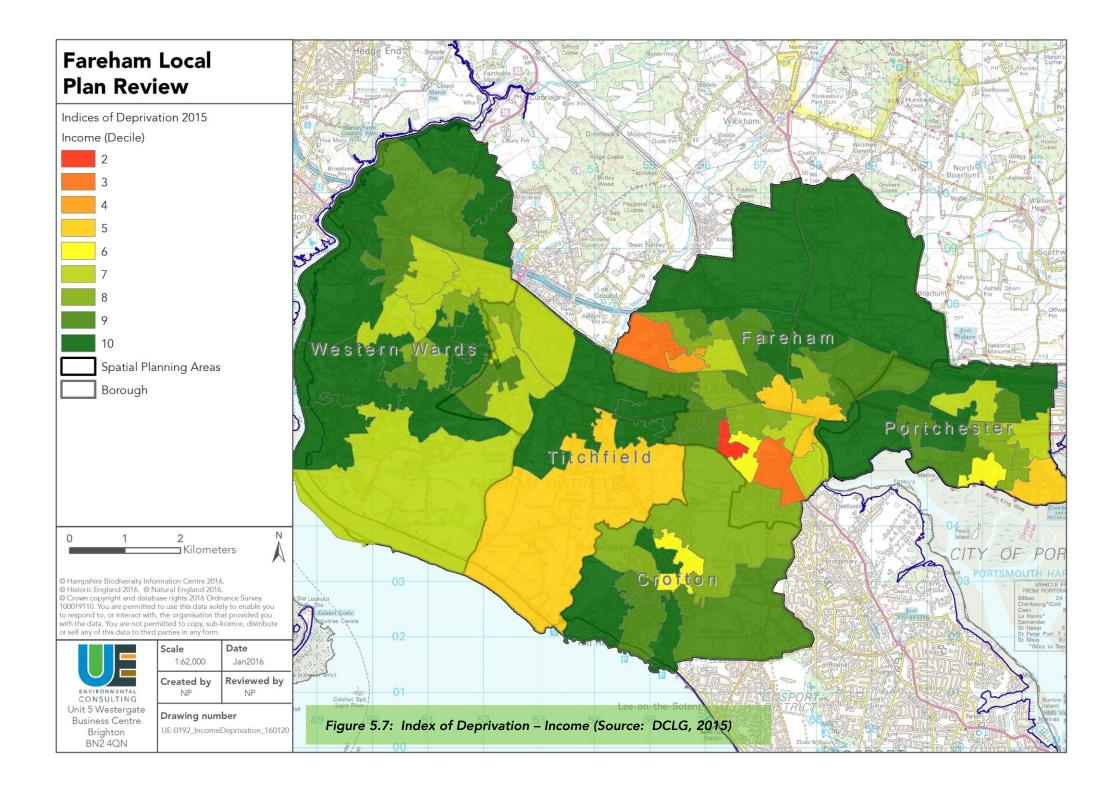
5.9 Likely Evolution of the Baseline in the absence of the Local Plan Review

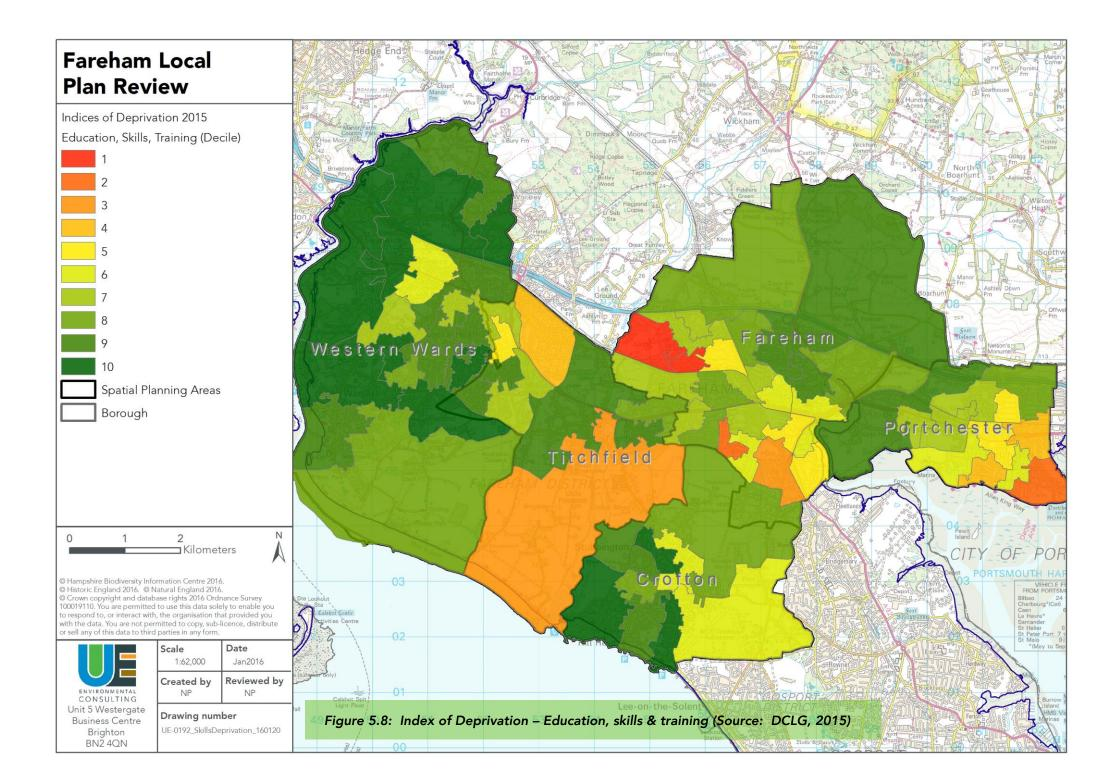
- 5.9.1 If the Local Plan Review is not adopted, it is assumed that relevant policies in the current Local Plan and National Planning Policy would apply. Baseline trends relevant to economic performance that may continue under such a scenario include:
 - Improvements to the economic climate are likely to increase economic opportunities in the wider south Hampshire area.
 - Significant new employment development can be expected to come forward within the plan area, particularly at Welborne.
 - Increases in south Hampshire's population are likely to increase the demand for jobs in the area.
 - A high rate of out-commuting from the borough is likely to continue due in part to a disparity between housing and employment provision.
 - Major development at Welborne of up to 6,000 homes will require three new primary schools and a new secondary school, and provision is made for these through the Welborne Plan.
 - A temporary 1 form of entry (FE) primary school has been established at Whiteley in addition to the permanent primary school at Gull Coppice. In the longer term, additional facilities provided as part of the North Whiteley urban extension will include two 3FE primary schools and a 9FE secondary school.

5.10 Key Issues

- 5.10.1 Key economic issues relevant to the Local Plan Review are:
 - The growth of jobs and employment across a range of sectors should be supported, where necessary by identifying sufficient land supply to accommodate growth.
 - New educational and learning facilities should be provided to improve skills and increase opportunities and address any projected shortfalls in schools capacity.
 - Sustainable economic development which supports environmental improvements, improves community cohesion and enhances vitality and vibrancy of urban and rural areas is a central aim.
 - There is potential to attract new companies and higher skilled people by supporting the vitality and vibrancy of the wider area and facilitating a high quality local environment through appropriate land use, design and layout.
 - The borough has higher than average skills levels and a strong employment base in sectors including business services, transport and distribution, retail and manufacturing. These offer scope for economic growth alongside the strengths of the sub-regional economy such as real estate and marine, aviation and defence technologies.
 - Economic development and growth should be encouraged through the expansion of high speed ICT networks.
 - > The most common use of floor space in Fareham is for retail purposes.







6 Green Infrastructure & Ecosystems Services

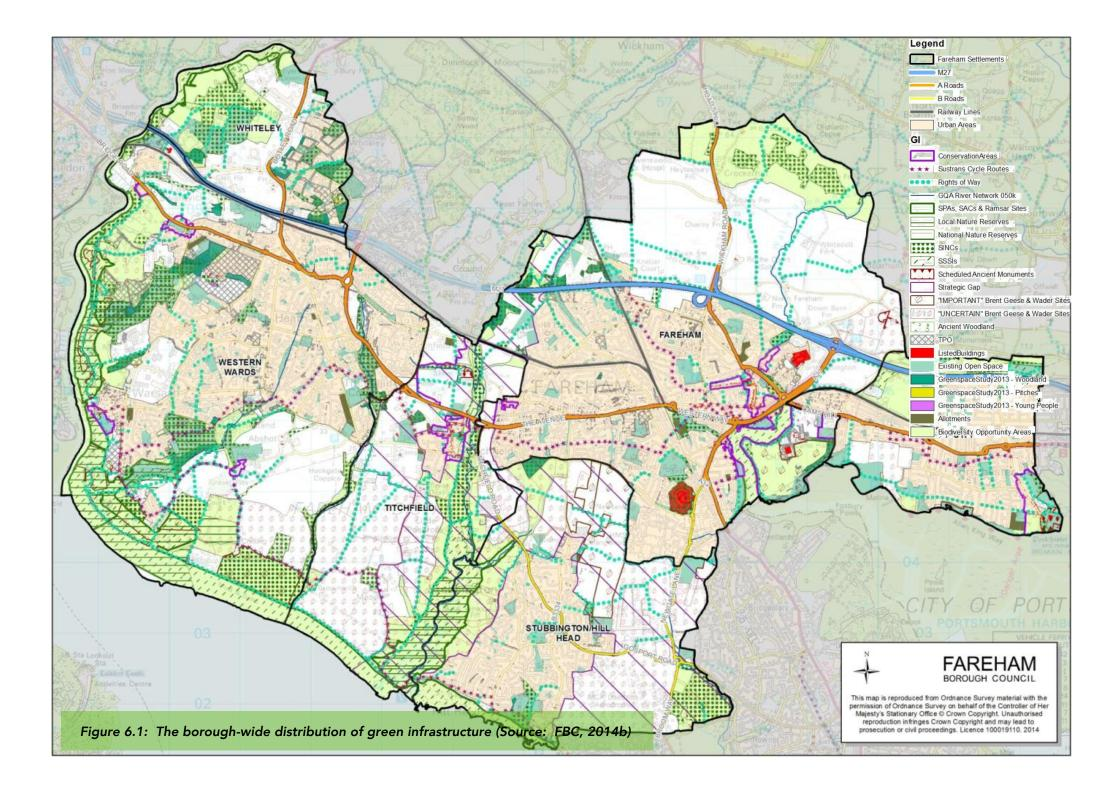
6.1 Summary of Policy and Plan Review

6.1.1 European, national and local initiatives on green infrastructure and ecosystems services aim to: halt the loss of biodiversity and restore ecosystem health; incorporate valuation of ecosystems services and natural capital into policy making; improve resilience through connectivity; and identify opportunities for addressing multifunctional green infrastructure (GI) needs through local and sub-regional spatial planning.

6.2 Green Infrastructure & Ecosystems Services

- 6.2.1 This section examines the inter-relationship between all other environmental and socioeconomic receptors through the lens of green infrastructure, blue corridors and ecosystem services which are cross-cutting topics of increasing importance (both concepts are defined below). The purpose of this section is to link environmental, social and economic issues in a more integrated way, and emphasise that a good quality environment is essential to continuing social and economic prosperity.
- 6.2.2 Green infrastructure is a network of multi-functional green spaces, green links and other green areas (for example gardens, allotments, street trees, parks and waterways) which link urban areas with the wider countryside. Blue corridors are where urban development is set back from watercourses, overland flow paths and ponding areas to create a mosaic of urban corridors designed to facilitate natural hydrological processes whilst minimising urban flooding, enhancing biodiversity and improving access to recreation. The underlying principle of green/blue infrastructure is that the same area of land can frequently offer multiple economic, social, and environmental benefits to people if its ecosystems are in a healthy state. These benefits arise through the provision of ecosystem services, which are categorised as follows:
 - Provisioning services the products obtained from ecosystems, such as food and water;
 - Regulating services the benefits obtained from the regulation of ecosystem processes, such as flood control and amelioration of extreme heat events;
 - Cultural services the non-material benefits people obtain from ecosystems, such as spiritual, recreational and aesthetic benefits; and
 - Supporting services necessary for the production of all other ecosystem services, these intermediate services include nutrient cycling (performed by soils) and habitat provision.
- 6.2.3 Ecosystem services make economic sense as they provide direct or strategic support of all human activities. The Council's Green Infrastructure Strategy (2014b) sets out a number of baseline characteristics affecting, or affected by, green infrastructure (and thus its provision of ecosystem services). These are detailed and expanded upon below, whilst Figure 6.1 provides a spatial representation of the borough's green infrastructure assets.





6.3 Access and Recreation

- 6.3.1 The borough has a number of long distance walking routes and cycling routes as well as good quality, large open spaces for recreation and leisure. Warsash Common, Holly Hill Country Park and Titchfield Haven are particular assets, containing a wide variety of habitats and opportunities for recreation and associated cultural benefits. However, there are certain areas of the borough which experience qualitative and quantitative deficiencies in accessible green space.
- 6.3.2 The Fareham Borough Greenspace Study (FBC, 2007) reveals that all 17 of the settlement areas assessed fell short of the Quality Standard (a score of 70%) for both natural greenspace, and parks and amenity open space. The average score was 60% for the former, and 56% for the latter. For children's play areas and youth facilities, quality of provision is reported as being much more varied across settlements. The settlements of Hill Head and Stubbington met the quality standards for children's play areas, whereas Warsash and Hill Park (Fareham) both scored below 50%. Similarly, for youth facilities, the settlements of Park Gate and Catisfield & Heathfield (Fareham) met the quality standards, whereas Titchfield Common and Cams Alders (Fareham) both scored below 50%.
- 6.3.3 Table 6.1 shows the quantitative surplus/deficit analysis by ward for both natural greenspace, where there is a requirement for 2.1ha per 1,000 population, and parks and amenity open space for which the requirement is 1.5ha per 1,000 population (FBC, 2014c). Across the borough as a whole, based on Census 2011 population figures, there was a surplus of both natural greenspace and parks and amenity open space of 84.54ha and 22.22ha respectively in 2014.

6.4 Biodiversity

6.4.1 Fareham borough is an important area for biodiversity, especially along the Solent coastlines. Green infrastructure not only supports and enhances biodiversity assets by providing connecting corridors across the urban landscape, but it also provides people with access to nature, potentially encouraging an affinity with wildlife. The development proposed in the borough and other parts of South Hampshire could potentially have a significant effect on sites designated for their European nature conservation importance, for example through disturbance, erosion and pollution, so the provision of good quality, accessible green space close to new development is important for minimising such impacts.

6.5 Health and Wellbeing

6.5.1 Fareham borough has an ageing population (it is expected that by 2026 over a quarter of residents will be over 65); increasing occurrences of obesity (around 17% of year 6 children were classified as obese in 2011); and pockets of health deprivation in and around Fareham town, and also in Fareham North West. This is putting increasing pressure on health services. However, the health benefits of green infrastructure in encouraging more active lifestyles and improving wellbeing is well documented. Safe, accessible green space and walking/cycling routes provide people with the opportunity and the incentive to take physical exercise (which



also benefits mental health), whilst views of attractive green space is reported to improve recovery from illness, as well as employee productivity.

Ward	Natural Greenspace Surplus/Deficit (ha)	Parks & Amenity Surplus/Deficit (ha)	Total Provision (ha)		
Fareham East	1.86	3.17	5.03		
Fareham North	6.90	-0.87	6.03		
Fareham North-West	-0.60	-0.73	-1.33		
Fareham South	1.01	5.86	6.87		
Fareham West	-12.88	-4.46	-17.34		
Hill Head	-10.11	6.14	-3.97		
Locks Heath	-7.62	-1.82	-9.44		
Park Gate	-6.29	-3.70	-9.99		
Portchester East	8.58	5.82	14.40		
Portchester West	1.54	0.84	2.38		
Sarisbury	86.96	1.09	88.05		
Stubbington	-11.32	2.47	-8.85		
Titchfield	-12.41	-1.97	-14.38		
Titchfield Common	2.79	3.79	6.58		
Warsash	36.13	6.59	42.72		
TOTAL	84.54	22.22	106.76		

Table 6.1: Overview of Surplus and Deficit in Provision (Source: FBC, 2014c)

6.6 Climate Change Adaptation and Mitigation

6.6.1 Climate change is a significant challenge facing Fareham borough, with hotter summers, wetter winters and increased coastal flooding expected in future. Green infrastructure not only provides wildlife with the opportunity to move and migrate in response to climate change, but, crucially, it can also help society to adapt to the predicted effects of climate change. Green space, particularly trees, reduce warming through provision of shade and associated processes of reflection and evapotranspiration; and reduce flooding through intercepting rainfall, improving infiltration of water into the soil, and binding the soil thus preventing erosion during runoff. Plants also capture carbon from the atmosphere, storing it within their biomass, thus helping to mitigate against climate change. The greatest carbon store is actually the soil, and particularly wetland soil - the degradation of soils from development and unsustainable agriculture releases a substantial amount of carbon into the atmosphere.

6.7 Air and Water Quality

6.7.1 Whilst air quality is generally good in the borough, areas prone to high volumes of traffic are experiencing inflated levels of nitrogen dioxide, for example within Fareham town centre.



Opportunities exist for greater tree planting along roads, where safety is not compromised, to help improve air quality, as certain tree species are known to intercept and/or absorb gaseous pollutants and particulate matter. The borough's key rivers, the Meon, Wallington and Hamble, generally show relatively high levels of nitrates and phosphates. This can lead to eutrophication and excessive growth of algae which affect water quality. The main sources are drainage from farmland (fertilisers and runoff from manure) and sewage effluent (which contains dishwasher detergents, food and drink additives). The use of green infrastructure assets such as trees, green spaces and sustainable drainage systems not only help alleviate surface water flooding, but also help to remove pollutants from water systems.

6.8 Economic Success

6.8.1 Green infrastructure has the potential to support economic growth, for example through attracting a skilled workforce and new businesses to the area; by reducing the frequency and severity of flood events that can cause financial setbacks to property and businesses; or indirectly through improving the physical and mental health of the workforce, reducing the number of sick days and boosting productivity. The borough's Tree Strategy (FBC, 2012) states that Fareham's Urban Forest contributes significantly to Fareham's reputation as being an attractive place to live, work in and visit.

6.9 Heritage and Landscape

6.9.1 Green infrastructure plays an important role in enhancing sense of place and identity, recreation and heritage management. Due to its location, the borough has the potential to provide a 'gateway' for tourists and visitors to enter the South Downs National Park and the coastal area; green corridors provide important links between residential areas or transport connections with these key landscape assets. However, residential growth can have significant effects on landscape quality, including through impacts on noise pollution, light pollution and broader effects on people's perceptions of tranquillity (see also section 10.6).

6.10 Spatial Context

- 6.10.1 The Green Infrastructure Strategy for PUSH (UE Associates, 2010) showed that some urban parts of Havant, Gosport, Fareham (Stubbington), Eastleigh, Southampton and the New Forest (Totton) have no access to natural greenspace sites over 20ha in size within 2km (as recommended by Natural England's Accessible Natural Greenspace Standard). However the south of Winchester District has a number of large natural greenspaces, with Eastleigh and southern parts of Test Valley also having sites over 20ha. In terms of sub-regional scale green corridors, the Pilgrim's Trail and the Monarch's Way are both key routes, the former linking Winchester with Portsmouth, and the latter passing through Hampshire from north-east of Salisbury to Rowlands Castle on the Sussex border. Long distance routes are also present along much of the Hampshire coast.
- 6.10.2 All five of the Spatial Planning Areas in Fareham borough have good provision of rights of way and cycle routes, both within urban areas, and linking to the countryside or coastal areas.



Titchfield in particular benefits from the accessible riparian corridor along the River Meon, which links the village with Titchfield Haven and beyond to the coastal path. Similarly, the River Hamble provides a recreation and wildlife corridor along the south and west of the Western Wards. The latter Spatial Planning Area also benefits from a good number of small areas of amenity open space dotted across the urban area, improving accessibility and visual amenity for residents and workers, as well as patches of woodland in the more peri-urban areas. Overall the Western Wards has a large surplus of both natural greenspace and amenity open space, though there is under-provision of both in the ward of Park Gate (FBC, 2014b). Crofton, Fareham and Portchester have proportionally fewer yet generally larger areas of amenity open space, however Titchfield has a deficit of both open spaces and natural areas. The adjacent ward of Fareham West has a particular deficit of natural and amenity spaces.

6.11 Likely Evolution of the Baseline in the absence of the Local Plan Review

6.11.1 If the Local Plan Review is not adopted, it is assumed that relevant policies in the current Local Plan and National Planning Policy would apply. The Green Infrastructure Strategy for Fareham would help to ensure that the needs and requirements for the borough's green infrastructure network are successfully being met, focussing on protection, enhancement, restoration and creation. However, without the Local Plan Review, housing development could put increased pressure on Fareham's green spaces, with a risk of degradation from increased use if no additional spaces are created, or even the possible loss of some green areas to development.

6.12 Key Issues

- 6.12.1 Key issues for GI and ecosystems services relevant to the Local Plan Review are:
 - There are significant opportunities to improve linkages between areas of open space, parks and the open countryside.
 - Establishing blue corridors would help relieve the pressure of flooding on upstream and downstream communities and make flood protection options within the urban area more resilient and flexible.
 - Certain areas of the borough experience qualitative and quantitative deficiencies in accessible green space. The wards of Fareham West, Titchfield and Park Gate in particular lack access to both natural greenspace and amenity open space.
 - Fragmentation of cycle routes in some locations does not help would-be cyclists to move to this mode of transport.
 - The borough has an ageing population, worsening obesity levels, and pockets of health deprivation in and around Fareham town and Fareham North West.
 - Opportunities exist for greater tree planting along roads, where safety is not compromised, to help improve air quality and provide shading.
 - The urban areas of Fareham and Portchester are considered to be the least tranquil parts of the borough due to their highly urbanised nature.

7 Health

7.1 Summary of Policy and Plan Review

7.1.1 National and regional health related PPPs focus on improving rates of infant mortality and life expectancy; reducing work related illness and accidents; significantly improving levels of sport and physical activity, particularly among disadvantaged groups; promoting healthier modes of travel; supporting the public to make healthier and more informed choices in regards to their health; improving accessibility to healthcare and leisure/recreational facilities; and reducing health inequalities, particularly for children and older people. New health, sporting, leisure and recreational facilities should be provided and should encourage walking, cycling and a more active lifestyle. Well located and affordable housing should be provided of high quality for all local residents' needs.

7.2 Health Indicators

As Figure 7.1 shows the percentage of people in very good health in Fareham borough was 48.5% which is slightly lower than the figure for South East (49.0%) and slightly higher than for England (47.2%)³⁶. Additionally the percentage of people in good health in Fareham is quite high (35.2%) which is higher than the South East and England where the percentage of people in good health are 34.6% and 34.2% respectively. There is a low percentage of people in very bad health in Fareham, making up just 0.9% of the population.

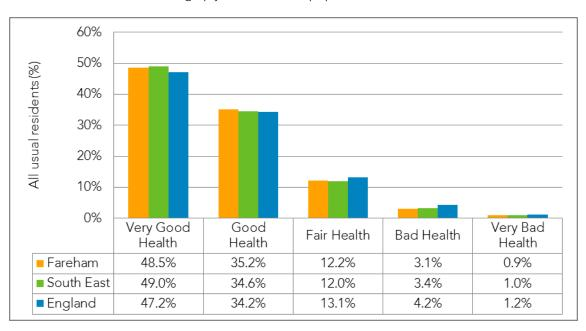


Figure 7.1: General level of health (all residents) (Source: Census, 2011)

³⁶ Neighbourhood Statistics: <u>General Health, 2011 (QS302EW)</u>. Accessed online [21/1/16].



7.2.1 Public Health England's summary for the borough is presented in Figure 7.2 and shows that, for most indicators, Fareham borough residents report average or above average health when compared to regional and national averages³⁷. Notable exceptions are for smoking status at birth, incidence of malignant melanoma, hospital stays for self-harm, numbers killed or seriously injured on roads, adult obesity, and hip fractures in people aged 65 and over.

Health summary for Fareham

The chart below shows how the health of people in this area compares with the rest of England. This area's result for each indicator is shown as a circle. The average rate for England is shown by the black line, which is always at the centre of the chart. The range of results for all local areas in England is shown as a grey bar. A red circle means that this area is significantly worse than England for that indicator; however, a green circle may still indicate an important public health problem.

Signifi	icantly worse than England average				Regional av	/erage^	England Average	
) Not sig	gnificantly different from England average			England Worst	•			Englan Best
) Signifi	icantly better than England average				_	25th Percentile	75th Percentile	
Domain	Indicator	Local No Per Year	Local value	Eng value	Eng worst		England Range	Eng best
	1 Deprivation	0	0.0	20.4	83.8			0.0
communities	2 Children in poverty (under 16s)	1,545	8.3	19.2	37.9			5.8
	3 Statutory homelessness	44	0.9	2.3	12.5			0.0
	4 GCSE achieved (5A*-C inc. Eng & Maths)†	777	59.4	56.8	35.4			79.9
Our	5 Violent crime (violence offences)	704	6.2	11.1	27.8			2.8
-	6 Long term unemployment	98	1.4	7.1	23.5			0.9
	7 Smoking status at time of delivery	156	14.8	12.0	27.5			1.9
Children's and young people's health	8 Breastfeeding initiation	834	75.8	73.9				
dren's ng peop health	9 Obese children (Year 6)	163	14.7	19.1	27.1			9.4
ibilu, Guno	10 Alcohol-specific hospital stays (under 18)†	6.7	32.9	40.1	105.8			11.2
	11 Under 18 conceptions	35	18.1	24.3	44.0			7.6
÷ n	12 Smoking prevalence	n/a	10.6	18.4	30.0			9.0
style	13 Percentage of physically active adults	302	60.7	56.0	43.5			69.7
Adults' health and lifestyle	14 Obese adults	n/a	26.1	23.0	35.2			11.2
	15 Excess weight in adults	184	64.8	63.8	75.9			45.9
	16 Incidence of malignant melanoma†	33.3	31.4	18.4	38.0	•	•	4.8
물	17 Hospital stays for self-harm	251	236.0	203.2	682.7			60.9
poor health	18 Hospital stays for alcohol related harm†	460	400	645	1231			366
lood	19 Prevalence of opiate and/or crack use	319	4.5	8.4	25.0			1.4
Disease and	20 Recorded diabetes	5,490	5.7	6.2	9.0			3.4
ease	21 Incidence of TB†	5.7	5.0	14.8	113.7			0.0
Dise	22 New STI (exc Chlamydia aged under 25)	324	459	832	3269			172
-	23 Hip fractures in people aged 65 and over	168	627	580	838		•	354
£	24 Excess winter deaths (three year)	37.3	10.3	17.4	34.3			3.9
dea	25 Life expectancy at birth (Male)	n/a	80.7	79.4	74.3			83.0
es of	26 Life expectancy at birth (Female)	n/a	83.9	83.1	80.0			86.4
ause	27 Infant mortality	4	3.4	4.0	7.6			1.1
and o	28 Smoking related deaths	176	237.7	288.7	471.6			167.4
ucy :	29 Suicide rate	10	9.3	8.8				
ecta	30 Under 75 mortality rate: cardiovascular	57	52.9	78.2	137.0			37.1
Life expectancy and causes of death	31 Under 75 mortality rate: cancer	147	137.2	144.4	202.9			104.0
Life								

Figure 7.2: Health summary for Fareham borough (Source: Public Health England, 2015)

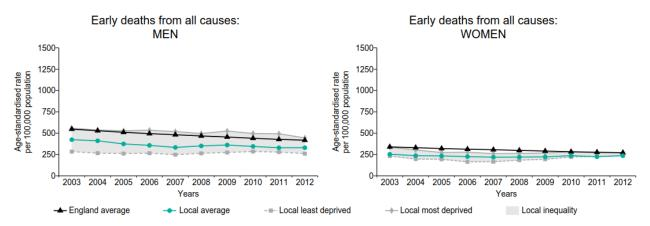
³⁷ Public Health England (2015): *Fareham District Health Profile 2015*. Accessed online [21/1/16] at : http://www.apho.org.uk/resource/view.aspx?RID=50215&SEARCH=fareham&SPEAR=

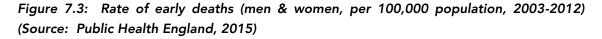


- 7.2.2 In 2015 the average life expectancy in Fareham for males (at birth) was 80.7, which is higher than the England average of 79.4³⁸. For women (at birth) in Fareham average life expectancy was higher at 83.9 years of age, which is also slightly higher than the average life expectancy in England at 83.1. The infant mortality rate in Fareham in 2015 was 3.4 per 1,000 live births, which is better than the England rate at 4.0³⁹.
- 7.2.3 Obesity is an increasing national issue, and one that will contribute to significant health impacts in individuals, including increasing the risk of a range of diseases such as heart disease, diabetes and some forms cancer. In Fareham the percentage of Year 6 children classified as obese has decreased from 15.7% in 2011 (Census, 2011) to 14.7% in 2013/14 (Public Health England, 2015). However, the number of obese adults has increased from 24.7% to 26.1% in the same time period. Alongside this, an ageing population has the potential to have implications for services in the borough. This stems from the impact of the growth of the older population on the provision of health and social care services, and an ageing population will increase the dependency ratio in the borough.

7.3 Health Inequalities

7.3.1 Although Fareham residents enjoy relatively good health there are disparities both within the borough and between the borough and national rates. For men, as Figure 7.3 shows, significantly fewer of the least deprived men suffer early death (under 75yrs) than the English rate, however, for the most deprived men the rate has increase from parity with the English rate between 2006 and 2011 before coming back in line with the national rate. This pattern is not apparent for women where the rate has been consistently lower than the England average, although this gap is closing.





7.3.2 Health disparities by ethnicity can be seen in Figure 7.4. This chart shows the percentage of hospital admissions for each ethnic group that were emergencies, rather than planned. A higher percentage of emergency admissions may be caused by higher levels of urgent need for

³⁸ Ibid.

³⁹ Ibid.

hospital services or lower use of services in the community. Emergency admissions in Fareham are generally in line with rates in England, however, a significantly greater proportion of people of Mixed (52.6%) or Chinese (53.1%) origin were admitted as an emergency than is the national average for these groups.

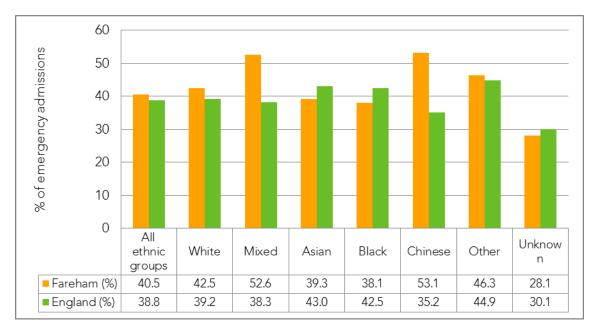


Figure 7.4: Percentage of hospital admissions that were emergencies, by ethnic group, 2013 (Source: Public Health England, 2015)

7.4 Participation in Sports and Fitness Activities

- 7.4.1.1 In 2014, 60.4% of adults in Fareham were active, which is 1.4% higher than in the South East and 3.4% higher than in England; see Figure 7.5⁴⁰. However, Fareham also has the highest percentage of inactive adults at 28.2%, compared to the South East (25.4%) and England (27.7%).
- 7.4.1.2 The trend for weekly adult participation in sport in Fareham, as highlighted by Figure 7.6, has fluctuated from 2005 to 2015⁴¹. In 2005/06 Fareham had a higher percentage of participation (40.7%) than the South East (37.1%) and England (34.6%). Participation in sport in Fareham increased annually to 2008/09 where it peaked at 45.9%. In 2014/15, 36.2% of adults participated in sports once a week in Fareham, which is similar to the South East value (36.8%) and England (35.5%).

http://activepeople.sportengland.org/Result#ViewStateId=185&OutputType=2



⁴⁰ Public Health England: Public Health Outcomes Framework – Health Improvement. Accessed online [31/1/16] at:

http://www.phoutcomes.info/public-health-outcomes-framework#page/1/gid/1000042/pat/6/par/E12000008/ati/101/are/E07000087

⁴¹ Sport England: Active People Survey, 2015. Accessed online [21/1/16] at:

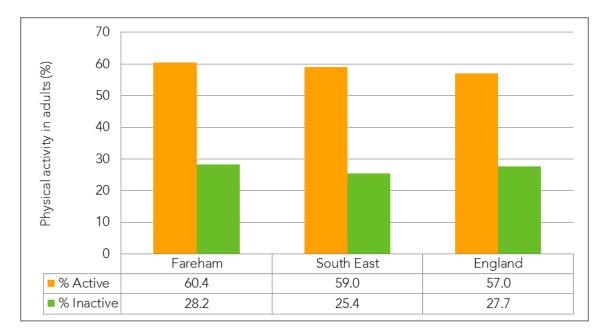


Figure 7.5: Percentage of physically active/inactive adults, 2014 (Source: Public Health England, 2015)

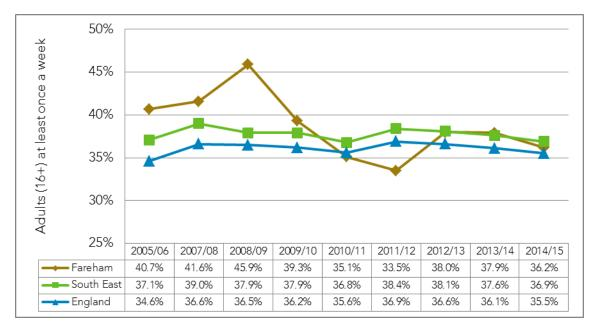


Figure 7.6: Adult (16+) participation in sport at least once a week (Source: Sport England, 2015)

7.5 Spatial Context

7.5.1 Figure 7.7 maps the Index of Health Deprivation (DCLG, 2015) for Fareham borough, and shows that, as with other indices, the Western Wards and Crofton Spatial Planning Areas are among the least deprived communities in the country, together with urban parts of Titchfield and Portchester. Fareham has pockets of more deprived areas, with communities in west and south Fareham most affected by health deprivation.



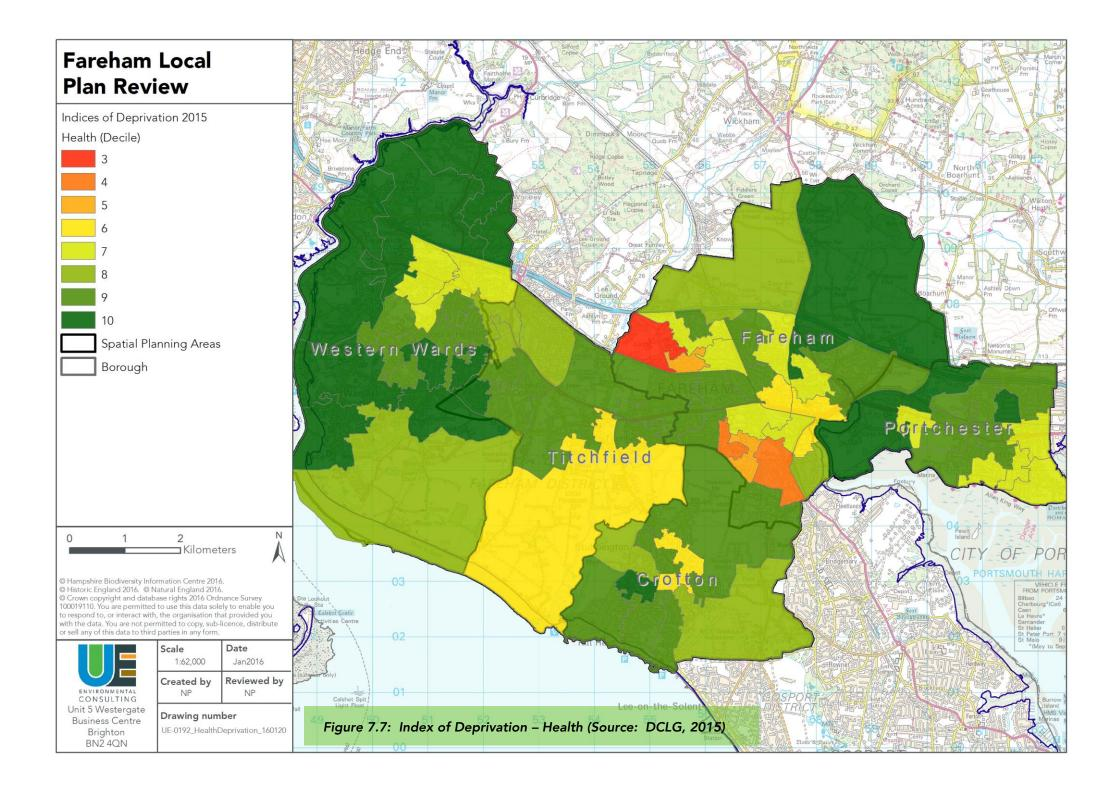
7.6 Likely Evolution of the Baseline in the absence of the Local Plan Review

- 7.6.1 If the Local Plan Review is not adopted, it is assumed that relevant policies in the current Local Plan and National Planning Policy would apply. Baseline trends relevant to health that may continue under such a scenario include:
 - Fareham, in common with many other areas, is experiencing an ageing population. This will have implications for health service provision and accessibility to other services, facilities and amenities.
 - Obesity is seen as an increasing issue by health professionals, and one that will contribute to significant health impacts on individuals, including increasing the risk of a range of diseases, including heart disease, diabetes and some forms of cancer.
 - Medical advances, including linked to improved diagnosis, pharmaceutical innovations and technological enhancements have the potential to lead to improvements in the prediction, prevention and treatment of illnesses.
 - Changes in the extent of noise pollution alongside road traffic growth.
 - Efforts to meet the borough's housing needs over and above the current Local Plan's provision would not benefit from strategic planning to help ensure that new homes are readily accessible to health and fitness resources, or co-located with a range of service to encourage travel by healthy modes (walking and cycling).

7.7 Key Issues

- 7.7.1 Key health issues relevant to the Local Plan Review are:
 - New health, sporting, leisure and recreational facilities should be provided and should encourage walking, cycling and more active lifestyles.
 - The development of a high quality multifunctional green infrastructure network should be promoted.
 - The development of safe and accessible cycle networks to facilitate cyclist-friendly development, and enable intermodality with other modes of transport.
 - The provision of high quality, well located and affordable housing appropriate for local residents' needs should be provided.
 - Fareham has a good level of health, but disparities are present especially between males in the borough and between ethnicities.
 - Health inequalities exist between the most and least deprived areas of the borough.
 - > Difficulties in meeting the needs of an ageing population.
 - Adult participation in sport has decreased in Fareham in recent years.
 - The priorities for action identified for Fareham by Public Health England include alcohol and related disease, cancer, healthy ageing, improving provision and delivery of local mental health services and influencing health systems to improve primary care access and secondary care use.





This page is intentionally blank.

8 Historic Environment

8.1 Summary of Policy and Plan Review

- 8.1.1 Historic environment priorities from international to local level include protecting designated resources and their settings (such as listed buildings, conservation areas, scheduled monuments, and registered parks and gardens); recognising the cultural aspects of landscape and establishing mechanisms for their protection against inappropriate development; recognising the potential value of unknown and undesignated resources; and preserving/enhancing sites and landscapes of archaeological and historic interest so that they may be enjoyed by both present and future generations.
- 8.1.2 The protection and enhancement of cultural heritage assets and their settings should be evaluated and considered throughout the forward planning and development management processes. There is a need to support high quality design and appropriate layout of new development to preserve or enhance features of historical interest, including archaeological assets, both potential and realised. Development which protects, and where possible improves landscape and townscape character should be encouraged.

8.2 Historic Development of the Borough

- 8.2.1 The historic environment of the area, which influences its sense of place and identity, is defined both by its individual heritage assets, designated and non-designated, and the setting of these assets through historic landscapes and townscapes. The historic development of the area has been influenced by a wide variety of factors. These include:
 - The Roman occupation of the area from AD43, culminating in the building of Portchester Castle in the late 3rd century;
 - Saxon and Norman settlement;
 - The development of Fareham as a market town from the 12th Century and subsequent expansion of naval and seaport activities;
 - > The development of the shipbuilding industry in the 17th/18th Centuries;
 - Growth of Fareham in the Georgian and early Victorian era, linked with the proximity of the Royal Navy and naval dockyards;
 - The arrival of the railway in 1841;
 - Expansion of small scale industry from Victorian times, including the production of chimney-pots, leather-tanning, brewing, flour, woollen goods, sacking, timber, pottery, and clay-pipes; and
 - Rapid expansion of the borough's population from the 1950s.

8.2.2 The historic development of the area is reflected by the area's diverse cultural heritage resource, and whilst this resource includes better known assets such as Portchester Castle, Fort Fareham, Forts Nelson and Southwick (just outside the borough), Titchfield Abbey and the Georgian architecture of Fareham, the historic environment in the borough is broad ranging, and incorporates a wide variety of features, sites and areas.

8.3 Designated and Non-designated Sites and Areas

- 8.3.1 A number of features and areas for the historic environment are recognised through historic environment designations. These include listed buildings and Scheduled Ancient Monuments, which are nationally designated, and conservation areas, which are usually designated at the local level. Historic England is the statutory consultee for certain categories of listed building consent and all applications for scheduled monument consent. The historic environment is protected through the planning system, via conditions imposed on developers and other mechanisms, and information can be found on the Historic Environment Record⁴².
- 8.3.2 Scheduled monuments are sites of national importance and protected by the Ancient Monuments and Archaeological Areas Act 1979. There are five scheduled monuments located in the borough:
 - Fort Fareham;
 - Portchester Castle;
 - Titchfield Abbey and fishponds;
 - Stony Bridge, Titchfield; and
 - World War II Heavy Anti-aircraft gunsite at Monument Farm,
- 8.3.3 In addition, Fort Nelson and Fort Southwick scheduled monuments are located just outside the borough north of Portchester, and St Andrew's Castle (with Iron Age linear earthwork and additional remains) is on the other side of the Hamble at Hamble Common.
- 8.3.4 Listed buildings are those which have been placed on the Statutory List of Buildings of Special Architectural or Historic Interest. There are 432 nationally listed buildings and structures within Fareham borough, as follows:
 - ▶ 4 Grade I listed buildings (Monastic Barn of Titchfield Abbey at Fern Hill Farm, Portchester Castle, Church of St Mary, and Parish Church of St Peter);
 - 408 Grade II listed buildings; and
 - > 20 Grade II* listed buildings.
- 8.3.5 The site of the Grace Dieu in the Upper Hamble estuary is nationally designated under the Protection of Wrecks Act 1973; a Statutory Instrument identifies the location of the site and the extent of the restricted area to ensure it is protected. The site harbours the remains of an

⁴² Heritage Gateway: Hampshire Archaeology and Historic Building Record. Accessed online [22/1/16] at: <u>http://www.heritagegateway.org.uk/Gateway/CHR/herdetail.aspx?crit=&ctid=97&id=4774</u>



English carrack which burnt in the River Hamble in 1439 after being struck by lightning. At 1,400 tons, the vessel was the largest of Henry V's 'great ships' and probably one of the largest clinker vessels ever built. Built in 1418, part of her crew mutinied on her one known cruise, and she never went to sea again, being laid up in Southampton Water for several years. She was then towed upstream to her final mud berth on the River Hamble. Following the lightning strike she was then partially broken up for salvage.

- 8.3.6 Conservation Areas are areas of special architectural or historic interest, the character or appearance of which it is desirable to preserve or enhance. This is judged by local authorities against local and regional criteria, rather than national importance as is the case with listing. Conservation Area designation increases the local planning authority's control over demolition of buildings and over certain alterations to residential properties which would normally be classed as 'permitted development' and not require planning permission. There are 13 Conservation Areas in the borough of Fareham, each of which is supported by a character assessment and management strategy⁴³:
 - Cams Hall, Castle Street (Portchester), Catisfield, Fareham High Street, Hook, Osborn Road, Sarisbury Green, Swanwick Shore, Titchfield, Titchfield Abbey, Town Quay (Fareham), Wallington, and Warsash.
- 8.3.7 Hampshire County Council maintains the Archaeology and Historic Buildings Record (AHBR) for the county and together with GIS datasets for red, orange, yellow and green archaeological ALERT areas. This represents the most important and sensitive archaeological sites in the county; those sites which most clearly might impact the implementation of policy (both as positive opportunities and as potential constraints). The data is created by reviewing the whole of the raw AHBR data and is periodically updated. It comprises Red areas, which are nationally important and designated archaeological sites (i.e. scheduled monuments); Orange areas which are in HCC's opinion of national importance, are not designated but within planning would have equivalent weight to scheduled monuments; Yellow areas, which are archaeological sites of known complexity, importance and extent; and Green points, which are archaeological sites of known complexity but for which there is not yet a known extent.
- 8.3.8 The locations of scheduled monuments, listed buildings, conservation areas, protected wrecks and archaeological ALERT areas in Fareham borough are shown on Figure 8.1 and Figure 8.2.

8.4 Archaeological Assets

8.4.1 It should be noted that not all of the area's historic environment resource is subject to statutory designations, and non-designated features comprise a large part of what people have contact with as part of daily life – whether at home, work or leisure. For example, although not listed, many buildings and areas are of historic interest, and which are seen as important by local communities. Examples of these are likely to include parks (although there are no register parks and gardens within the borough) and the wider historic landscape. Undesignated actual or potential archaeological finds in the area are also of significance; for example, sites of

⁴³ Fareham Borough Council: Historic Environment webpages. Accessed online [24/10/2016] at: http://www.fareham.gov.uk/planning/conservation/



archaeological interest exist in the River Wallington area which suggests the likelihood of further archaeological finds of local and potentially regional significance.

8.4.2 The Hampshire Archaeology and Historic Building Record lists 41 monuments identified through cropmark data⁴⁴. These range from post Roman field systems, and medieval / post medieval enclosures water meadows and quarries, to First and Second World War trenching, armaments and bomb sites, in addition to the Bronze Age Neolithic Long barrow in the centre of the Welborne site.

8.5 Heritage at Risk

- 8.5.1 Since 2008, Historic England has released an annual Heritage at Risk Register. The Heritage at Risk Register highlights the Grade I and Grade II* listed buildings, and scheduled monuments, conservation areas, wreck sites and registered parks and gardens in England deemed to be 'at risk'. The latest Heritage at Risk Register for Fareham includes four listed buildings deemed to be at risk in Fareham borough⁴⁵:
 - Church of the Holy Trinity, West Street, Fareham (Listed Place of Worship grade II*); The church is at risk due to deterioration of remains of the base of the former spire including the roof covering, the slate louvres, timber structure and the stone and brickwork.
 - Parish Church of St Peter, Church Place, Titchfield (Listed Place of Worship grade I); The church is at risk due to defects to the north aisle and the tiling to the south slope of the chancel.
 - Fort Fareham, Newgate Lane, Fareham (Scheduled Monument); The site is at risk because unoccupied parts, including ramparts, are suffering from decay and vandalism. The exterior of the fort is owned by the Local Authority and the interior is owned by various private companies, functioning as a business/industrial estate.
 - Titchfield Abbey and fishponds "stables", Mill Street, Titchfield (Scheduled Monument); Part of the monument are overgrown with vegetation and have some structural problems. Geophysical surveys have not revealed more information. Investigations leading to a project for the conservation, explanation and maintenance of the ruins are now required.

8.6 Spatial Context

8.6.1 The Western Wards Spatial Planning Area has the site of the Grace Dieu, four conservation areas and a scattering of listed buildings. Titchfield has two scheduled monuments, three conservation areas and a concentration of listed buildings in Titchfield itself. Portchester has one scheduled monument, three conservation areas and groups of listed buildings at Cams Hall and around Portchester Castle. Fareham has three scheduled monuments, five conservation areas and a concentration of listed buildings around the town centre.

⁴⁵ Historic England: Heritage at Risk Register. Accessed online [22/1/16] at: <u>http://www.historicengland.org.uk/advice/heritage-at-</u> risk/search-register/results/?as=1&Lpa=Fareham



⁴⁴ Ibid.

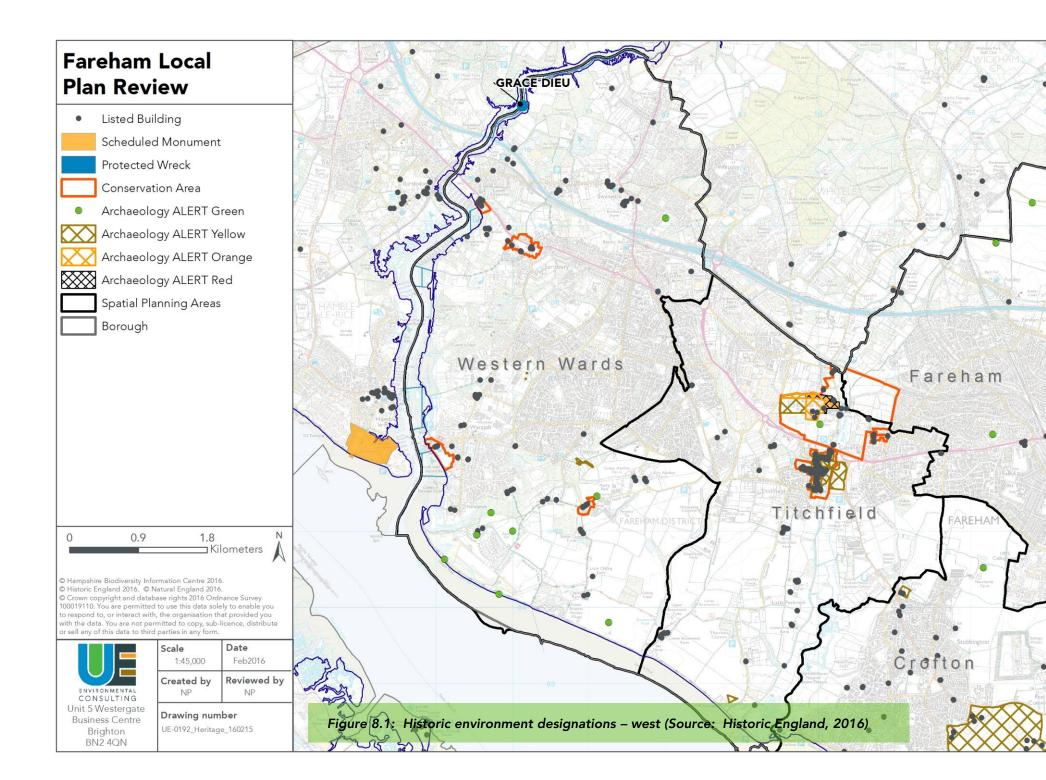
8.7 Likely Evolution of the Baseline in the absence of the Local Plan Review

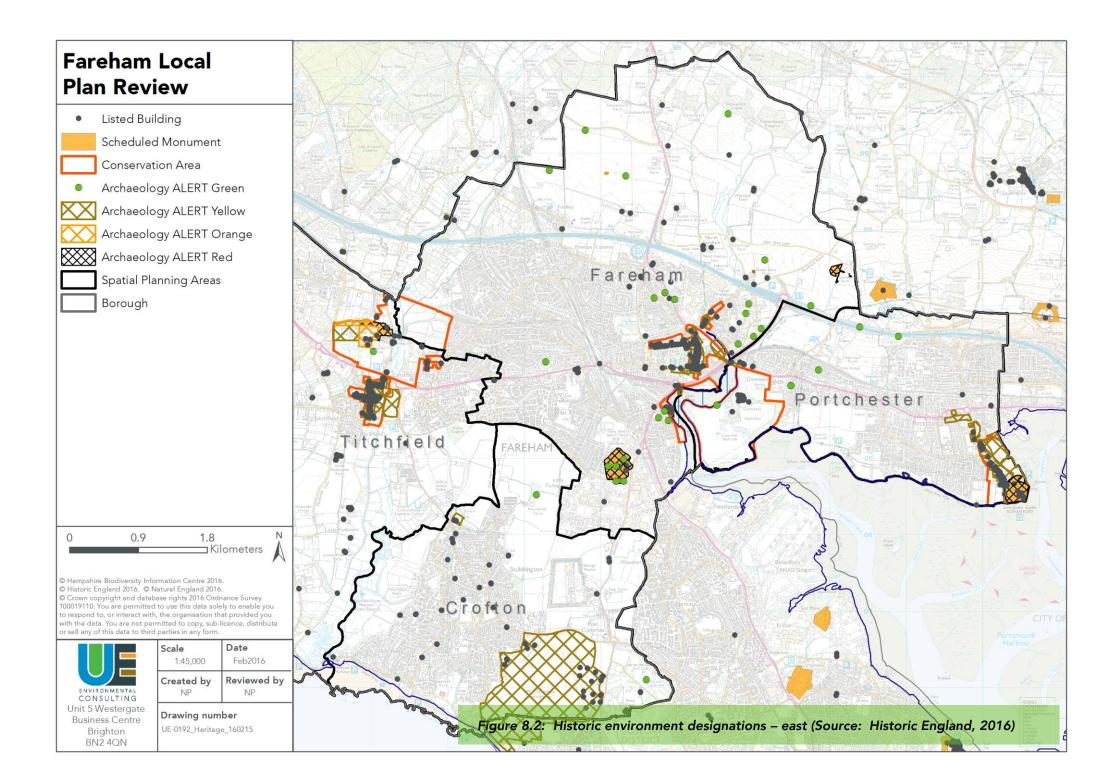
8.7.1 If the Local Plan Review is not adopted, it is assumed that relevant policies in the current Local Plan and National Planning Policy would apply. Existing Policy DSP5 provides for protection and enhancement of the historic environment and sets out how development proposals should take heritage features into account. However, the setting of cultural heritage assets within the borough may continue to be affected, both positively and negatively, by development coming forward under the plan.

8.8 Key Issues

- 8.8.1 Key heritage issues relevant to the Local Plan Review are:
 - Potential direct effects on both designated and undesignated features, and the wider historic environment resulting from inappropriate development or poor design and layout of housing, employment, community and retail provision.
 - Changes to the setting of historic features and historic landscapes as a result of development throughout the borough, including at Welborne, could lead to direct or indirect effects on their significance.
 - Traffic growth stimulated could lead to effects on the historic environment over a wider area. This includes effects on the historic environment in surrounding settlements such as Wickham.
 - Archaeological remains, both seen and unseen, may be negatively affected by new development areas.
 - Development provides an opportunity for the discovery, recording and preservation of currently unknown archaeological remains and could provide funding for the conservation of the fabric of heritage assets within the plan area.
 - Ideally, there would be opportunities arising from proposed development to enhance or better reveal the significance of heritage assets, to preserve them in situ, and to provide information about them to the public to promote their enjoyment.
 - Development may provide an opportunity to secure the removal of a heritage asset from the Heritage at Risk Register for positive reasons.







This page is intentionally blank.

9 Housing

9.1 Summary of Policy and Plan Review

- 9.1.1 National and sub-regional objectives for housing include improvements in longer term housing affordability through increasing supply; high quality housing design and streetscapes; a more stable housing market; improved choice; location of housing supply which supports accessibility and patterns of economic development; and an adequate supply of publicly-funded housing for those who need it. In addition, new homes should meet the revised Buildings Regulations standards for water and energy efficiency.
- 9.1.2 Local plans and strategies focus on increasing housing supply to improve affordability, rural housing, the quality of housing, access to services, and meeting the housing needs of vulnerable people. The housing needs of elderly people, disabled people, gypsies, homeless people and travellers are also addressed by national, regional and local policies.

9.2 Housing Stock: Type, Tenures and Completions

- 9.2.1 In March 2011 the housing stock in Fareham was 46,579 dwellings⁴⁶. Of this, 87.4% were whole houses or bungalows, 12.3% were flats, apartments or maisonettes, and 0.3% were caravans or temporary structures; see Figure 9.1. Significantly more people in Fareham live in whole houses/bungalows than regional or national averages. As shown in Figure 9.2, 91.9% of dwellings by household were owner occupier or private rented, 4.9% were Local Authority (LA) stock, and 3.1% were Registered Social Landlord (RSL) stock.⁴⁷ The proportion of privately owned stock to social (LA/RSL) housing stock is much greater in Fareham than in the south east or England.
- 9.2.2 Home-ownership is also notably higher in Fareham (80.4%) in comparison to the regional (67.6%) and national (63.3%) averages⁴⁸, with far fewer homes in the (private or social) rented sector (18.1% in Fareham, 30.0% in south-east, 34.5% in England); see Figure 9.3.
- 9.2.3 In terms of house building, Figure 9.4 shows that from 2014 to 2015 there were 287 housing completions in Fareham⁴⁹, almost doubling the previous year's rate of 154. The number of housing completions over the last twelve years peaked in 2006/07 when it reached 581, after which it slumped to 188 in 2009/10 and has fluctuated thereafter.

http://www3.hants.gov.uk/factsandfigures/keyfactsandfigures/key-facts/kf-fareham.htm#housingcompletionsfare



⁴⁶ Neighbourhood Statistics: <u>Accommodation Type - Households (QS402EW)</u>. Accessed online [22/1/16].

⁴⁷ Neighbourhood Statistics: <u>Dwelling Stock by Tenure and Condition</u>. Accessed online [22/1/16].

⁴⁸ Neighbourhood Statistics: <u>Tenure - Households (QS405EW)</u>. Accessed online [22/1/16].

⁴⁹ Hampshire County Council (2016): Key Facts & Figures: Fareham. Accessed online [22/1/16]:

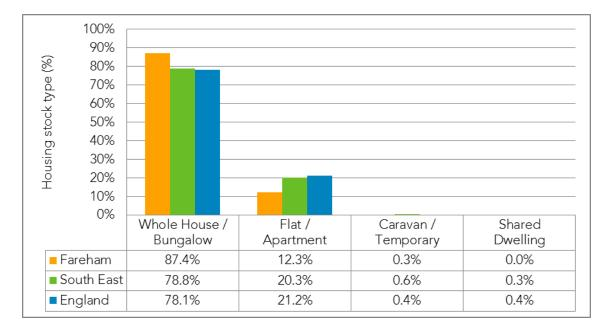


Figure 9.1: Housing stock by type (%) (Source: Census, 2011)

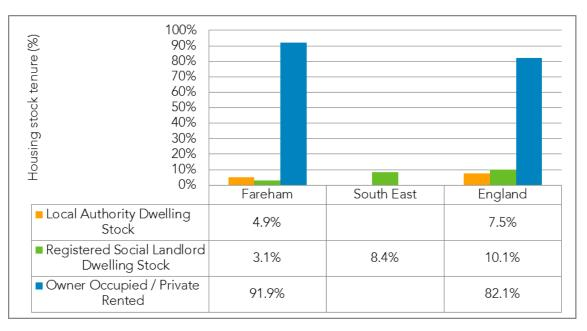


Figure 9.2: Housing stock by tenure (%) (Source: Census, 2011)

9.3 House Prices and Affordability

9.3.1 Figure 9.5 shows that in 2013 the median house price in Fareham was £212,500⁵⁰. From 2007 to the end of 2009 the average house price fell by £15,000. Since 2009 prices have been increasing on the whole, however for 2012 and 2013 the average house price remained constant. Looking to county and regional comparators⁵¹, in 2013 the median house in Fareham was slightly less than in Hampshire and the south east; see Figure 9.6. However, detached

⁵¹ HM Land Registry: <u>House Price Index</u>. Accessed online [22/1/16].



⁵⁰ Neighbourhood Statistics: <u>House Price Statistics for Small Areas</u>. Accessed online [22/1/16].

houses were significantly cheaper in Fareham than in Hampshire and the south east, whereas terraced houses were slightly more expensive.

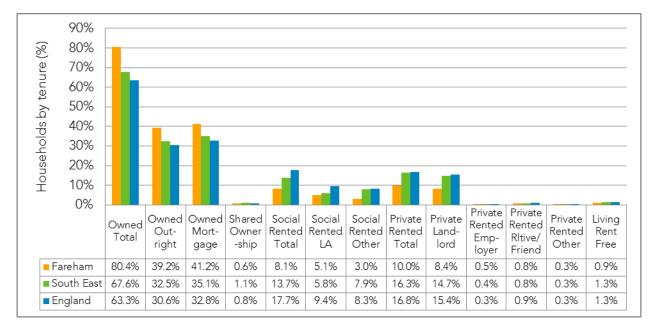


Figure 9.3: Households by tenure (%) (Source: Census, 2011)

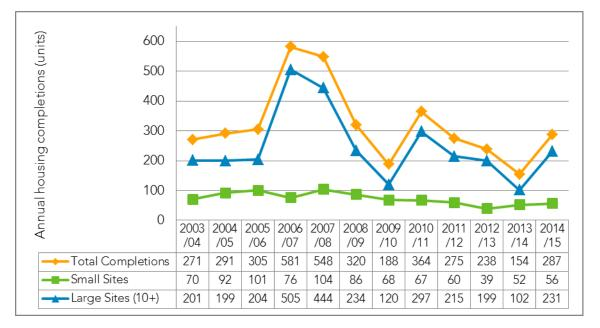


Figure 9.4: Annual housing completions in Fareham (dwellings) (Source: HCC, 2016)

9.3.2 The house prices to earnings ratio is published by HM Land Registry and calculates the ratio of median house prices to median earnings in an area, as well as lower quartile prices to lower quartile earnings. The results are shown in Table 9.1 and indicate that, for median income earners, houses are more affordable than in Hampshire but more expensive when compared to the national figure⁵². For lower quartile earners, houses in Fareham are less affordable than for similar income households in both Hampshire and England.

⁵² Hampshire County Council (2016): Key Facts & Figures: Fareham. Accessed online [22/1/16]:





Figure 9.5: Median house prices in Fareham, 2006-13 (Source: Neighbourhood Statistics)



Figure 9.6: Median house price by type, 2013 (Source: Neighbourhood Statistics and HM Land Registry)

Area	Median prices to earnings	Lower quartile prices to earnings
Fareham	7.58	8.54
Hampshire	8.04	8.50
England	6.72	6.45

9.3.3 The Core Strategy contains a target for affordable housing provision whereby sites yielding between 5 and 14 dwellings should provide 30% affordable units, and sites of 15 or more dwellings should provide 40% affordable units, which translates to 83 units per year between 2011/12 and 2017/18. The Council's latest monitoring report (FBC, 2016) sets out the latest affordable housing trajectory for the borough (excluding Welborne) as shown in Table 9.2.

	Factor	06-15	15/16	16/17	17/18	18/19	19/20	20/26
А	Past/projected delivery	954	79	46	21	130	3	67
В	Total cumulative delivery	954	1033	1079	1100	1230	1233	1300
С	Housing Strategy target	836	84	80	-	-	-	-
D	Cumulative target	836	920	1000	-	-	-	-
Е	No. units above/below year target (A–C)	+118	-5	-34	-	-	-	-
F	No. units above/below cumulative target	118	113	79		_	_	_

Table 9.2: Affordable housing trajectory (excluding Welborne) (Source: FBC, 2016)

9.4 Housing Market Areas

9.4.1 The South Hampshire Strategic Housing Market Assessment (GL Hearn, 2014) found that there is a high level of self-containment in the sub-region and considered that there are two clear overlapping housing markets, based on Portsmouth and Southampton. The commuting and migration analysis in particular continues to highlight a distinction between Southampton and Portsmouth focused markets. Based on analysis of household migration, contextual data (e.g. travel to work / commuting) and housing dynamics, it found that Fareham borough straddles these two Housing Market Areas (HMA) as shown in Table 9.3.

 Table 9.3: Fareham's place in the South Hampshire Housing Market Areas

Southampton HMA	Portsmouth HMA
Test Valley (Part)	Portsmouth
Southampton	Gosport
Eastleigh	Havant
New Forest (Part)	East Hampshire (Part)
Winchester (Part) (Western Wards)	Winchester (Part) (Eastern Wards)
Fareham (Western Wards)	Fareham (Eastern Wards)

9.5 Vacancy Rates

9.5.1 From 2004 to 2008 the number of vacant dwellings in the UK in increased⁵³, as seen in Table 9.4, before decreasing annually from 2008 to 2014, and there was a similar pattern at county level.

⁵³ DCLG (2015): <u>Housing Statistics</u>: 23/4/15. Accessed online [22/1/16].



In Fareham, between 2004 and 2014 the number of vacant dwellings fluctuated frequently; the total number of vacant dwellings was 1,075 in Fareham in 2014, 12% higher than in 2004.

Year	Fareham	Hampshire	England
2004	941	10,814	710,935
2005	1,088	12,877	723,509
2006	1,137	13,277	744,931
2007	983	12,727	763,319
2008	1,058	13,402	783,119
2009	990	13,212	770,496
2010	947	13,018	737,147
2011	1,030	13,391	719,352
2012	983	13,191	704,357
2013	974	12,146	635,127
2014	1,075	11,642	610,123

Table 9.4: Number of vacant dwellings, 2004-2014 (Source: DCLG, 2015)

9.6 Homelessness

9.6.1 The number of households on the Local Authority Housing Register (Fareham's register of applications for social rented housing) in 2014 was 1,225⁵⁴, which is a significant decrease from 2013 (2,450 households) and counters a nearly ten year upward trend; see Figure 9.7.

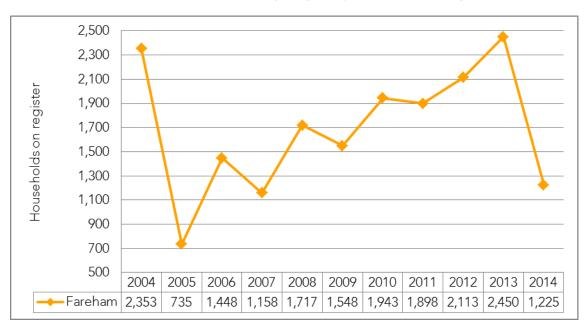


Figure 9.7: Number of households housing register, 2004-14 (Source: Shelter, 2015)

⁵⁴ Shelter (2015): Housing Databank. Accessed online [22/1/16].



9.6.2 The number of households accepted as homeless in the borough was 24 in Quarter 1 2015, an increase of 15 from the previous year and the second highest level (at Q1) since 2005⁵⁵; see Figure 9.8. Of these 24 households in 2015, 16 were families with children. The number of households in 2015 which, although they were homeless, had not had a duty to re-house accepted by the local authority because they did not fall into a 'priority need' category, was 13 which was also a relatively high figure in comparison to the previous ten years.

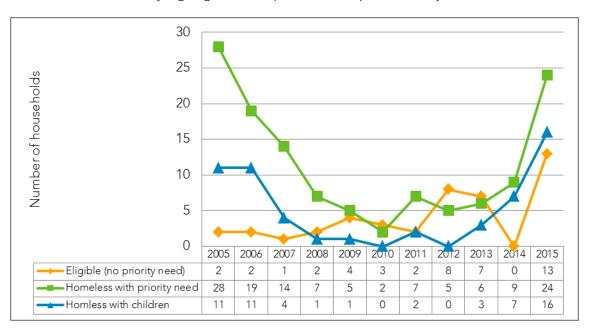


Figure 9.8: Households in Fareham which are homeless, homeless with children or eligible homeless but without priority needs, 2005 – 2015 (Source: Shelter, 2015)

9.7 Spatial Context

9.7.1 Figure 9.9 maps the Index of Housing Deprivation (DCLG, 2015) for Fareham borough, and shows that five of the 73 lower super output areas (LSOA) within the borough are among the 20% most deprived communities in the country in relation to barriers to housing and services, 21 LSOAs are among the 50% most deprived. The barriers to housing and services index measures the physical and financial accessibility of housing and local services, including overcrowding, homelessness and affordability. In contrast to the other deprivation indices it tends to be the more rural areas of the borough which are faces greater barriers to housing, and the urban areas which are faring better. The least affected of the five Spatial Planning Areas are Fareham and Crofton.

9.8 Likely Evolution of the Baseline in the absence of the Local Plan Review

9.8.1 If the Local Plan Review is not adopted, it is assumed that relevant policies in the current Local Plan and National Planning Policy would apply. Baseline trends relevant to housing that may continue under such a scenario include:

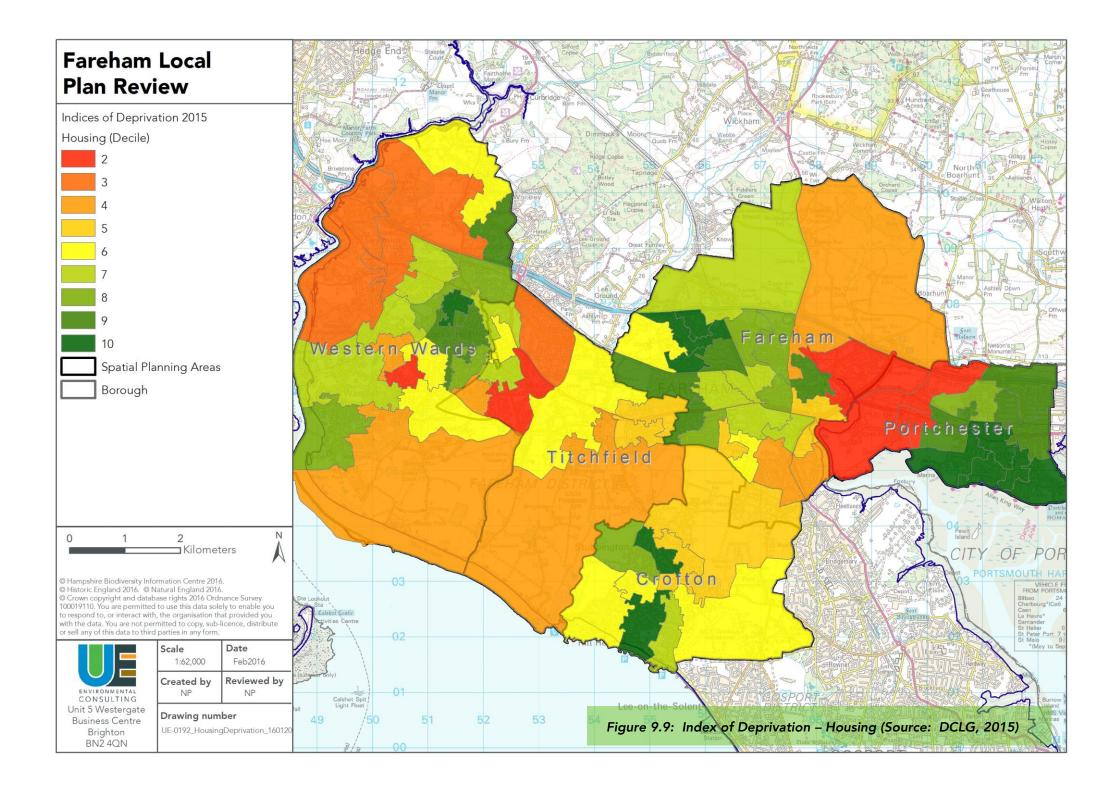
⁵⁵ Ibid.

- Steady increases in the borough's housing stock (including affordable housing) as developments come forward under the existing Local Plan.
- Significant increase in the number of new homes being delivered towards the end of the plan period as Welborne is built out.
- > Population increases as new dwellings become occupied.
- Continued high ratio between earnings and house prices in the borough and demand for affordable housing.
- A supply of housing not sufficient to meet identified needs.

9.9 Key Issues

- 9.9.1 Key housing issues relevant to the Local Plan Review are:
 - House prices in Fareham, whilst lower than Hampshire and South East averages, are higher than other authorities (e.g. Havant and Gosport) in south east Hampshire.
 - Affordability of housing is a key issue for Fareham; the ratio between median earnings and house prices in the borough remains in excess of 7.5 times earnings.
 - Annual housing completions in the borough have fallen since the highs of 2006-07 and 2007-08, but have recovered to more than 250 per year over the last five years.
 - An ageing population in the borough will increase demand for certain types of housing.





This page is intentionally blank.

10 Landscape

10.1 Summary of Policy and Plan Review

- 10.1.1 At the EU, national, regional and local level, emphasis is placed on the protection of landscape as an essential component of people's surroundings and sense of place. The PPPs seek to increase recognition of the linkages and interplay between the different aspects and roles of landscape, including: local distinctiveness; the historic environment; natural resources; farming, forestry and food; educational, leisure and recreation opportunities; transport and infrastructure; settlements and nature conservation. Changes to the character of the wider landscape, not just designated areas, can compromise the quality of the environment. Development should respond positively to local landscape and townscape character and the effects of change should be measured through the effects on the key characteristics.
- 10.1.2 The link between landscapes and multifunctional green infrastructure is recognised, with policies advocating the provision of open space, green networks and woodland as opportunities for sport and recreation, creating healthier communities, supporting and enhancing biodiversity, reducing temperatures in built up areas during summer, reducing the impact of noise and air pollution, and limiting the risk of flooding.

10.2 Landscape and Townscape Character

- 10.2.1 The existing landscape character of the borough reflects both natural factors, including geology, landform and ecology, and human influences. Due to this interaction between natural and human influences, the historic environment and landscape character are closely linked. Urban growth and landscape change has created a landscape of mixed character consisting essentially of rural areas of unspoilt countryside and, through transitional landscapes, to urban landscapes (townscapes) of the borough's towns and settlements.
- 10.2.2 Fareham borough is approximately 60% rural and 40% urban. The borough contains attractive areas of countryside and coastal areas, some of its boundaries being defined by the river Hamble, the Solent and Portsmouth Harbour. Due to its location it has a rich variety of natural coastal and riparian landscapes including coastal saltmarsh, mudflats and wetlands, though some of these areas are subject to periodic tidal flooding.
- 10.2.3 Fareham borough straddles two National Character Areas⁵⁶ (NCA), the South Coast Plain NCA which covers the majority of the borough, and the South Hampshire Lowlands NCA which covers the area north of the M27.

⁵⁶ Natural England (2014): <u>National Character Area Profiles</u>. Accessed online [24/10/16].



10.3 Hampshire Integrated Character Assessment 2011

- 10.3.1 The Hampshire Integrated Character Assessment (HCC, 2011) sets out a county-wide landscape typology (see Figure 10.1) and identifies a range of Landscape Character Areas, along with identified forces for change, as outlined in Table 10.1 below.
- 10.3.2 Situated in Urban South Hampshire, townscape character is also important for Fareham borough. The Hampshire County Integrated Character Assessment included townscape assessments for 23 of the larger settlements in Hampshire. Each Townscape Assessment is made up of Townscape Character Areas and Townscape Types. Townscape Character Areas are geographically unique areas of a town, and Townscape Types are generic and can occur in different parts of the town. Townscape Character Areas are likely to reflect a high degree of consistency of factors such as layout, vegetation and building type, but be unique in terms of their location. It can also be the case that a Townscape Character Area strong sense of place. Table 10.2 describes the Townscape Character Areas for the four settlements in Fareham borough that underwent Townscape Assessments.

10.4 Fareham Landscape Assessment 2017

- 10.4.1 A new Landscape Assessment for Fareham Borough was undertaken to inform preparation of the Local Plan Review (LDA Design, 2017). For its relatively small size, Fareham Borough retains a rich and varied pattern of landscape character that has evolved as a result of the interaction of the physical and human influences of the past. However, open countryside is a diminishing resource and the outward spread and coalescence of settlements and urban infrastructure across the Borough has already begun to mask some natural features (e.g. minor river valleys) and erode the legibility of the underlying landscape structure and the distinctive character of surrounding landscapes. A key priority is to ensure that the essential character and local identity of the Borough's diverse landscape and settlements is protected and reinforced, so that it remains legible and distinct at both the large-scale and more complex, local levels.
- 10.4.2 At the large-scale, the basic structure of Fareham's remaining countryside can be distilled down to a few key components: the open, rolling chalk downland of Portsdown Hill and heavily wooded farmland of the Forest of Bere to the north; the flat, coastal plain framed by estuarine/marine landscapes to the south; and the Hamble and Meon Valleys, and other river valleys that cut through the Borough from north to south, connecting the rural hinterland with the coast. This basic landscape structure represents the 'essence' of Fareham's landscape and provides a framework for the Borough's settlements, shaping their form and their character.

SA/SEA for the Fareham Local Plan Review: Scoping Report UE-0192 SEA- Baseline Update_5_170606 June 2017

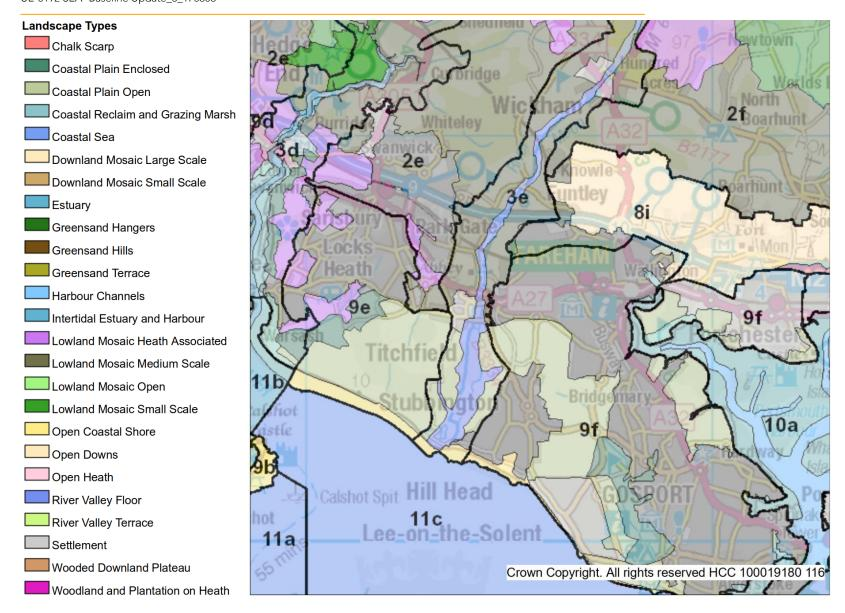


Figure 10.1: Hampshire County Integrated Landscape Character Assessment – landscape types (Source: HCC, 2011)



LCA	Forces for change
Gosport and Fareham Coastal Plain	New development. MOD Land Release. Pressure from urban fringe use related activities. Recreation pressures. Climate change and coastal processes in particular sea level rise and increase in frequency of storms.
Portsdown Hill Open Downs	Development creeping up slope sides, especially pressure for large MDA style developments. Mineral extraction. Climate change; storm frequency and intensity, changes in precipitation and temperature extremes. Crop type and pattern changes and take up of agri-environment schemes. Urban fringe related activities, traffic from new major developments, fly-tipping, tall structure development such as telecommunication masts.
Meon Valley	 New housing development mainly small scale and the cumulative impact of small infill sites to settlement morphology. Farmstead conversion to other uses. Pressure from urban fringe use related activities. Recreation pressures and increase visitor draw because of National Park. Climate change in particular sea level rise and increase in frequency of storms.
Chilling Brownwich and Locks Heath Coastal Plain	New development – possibly small scale urban infill and extensions. Mineral Extraction Pressure from urban fringe use related activities. Recreation pressures. Climate change and coastal processes in particular sea level rise and increase in frequency of storms.
Forest of Bere West	New large scale urban extensions. Farm conversion to residential and loss of traditional land management practices. Pressure for urban fringe use related activities. Enabling greater access opportunities for local people. Climate change impacts on semi natural habitats. Forestry and woodland management change.

Tabla 10 1.	Landscape Charact	or Aroas in Faroha	m haraugh (Source:	HCC 2011)
	Lanuscape Charact	ei Aleas III I aleila	in borougn (Source.	1100, 2011)

Table 10.2: Townscape Character Areas by settlement (Source: HCC, 2011)

Settlement	Overview	тса
Locks	The Sarisbury, Locks Heath and Warsash	1. Sarisbury
Heath,	suburban area lies in the wider conurbation of	2. Warsash Waterfront
Sarisbury	south Hampshire on a relatively flat area of land	3. Park Gate District Centre
and	off the coastal plain between the valleys of the	4. Locks Heath District Centre
	River Hamble to the west and the River Meon to	5. Coldeast Hospital



Settlement	Overview	TCA
Warsash	the east. In the first half of the twentieth century Park Gate, Locks Heath and Titchfield Common continued to grow, generally along the existing road network. Warsash expanded to the east between the wars and the area of Titchfield Park was first developed at this time.	 Industrial Estates (Titchfield Park) Residential suburbs
Swanwick and Whiteley	Swanwick lies in south Hampshire between Fareham and Southampton close to the edge of the lowland mosaic of south Hampshire where it meets the coastal plain. Swanwick is a hamlet of medieval origins, which, up to the late twentieth century, remained a small collection of farmsteads loosely clustered along Botley Road near its junction with Swanwick Lane; whilst Whiteley was no more than two isolated farms which bore the name. In the late- twentieth- and early-twenty-first century there was a large-scale programme of development for both housing and business use.	 Swanwick and Whiteley residential suburbs – west Swanwick and Whiteley residential suburbs – north Whiteley Shopping Village Solent Business Park Whiteley residential suburbs – south Segensworth North Industrial Estate
Fareham	Fareham is a market town which lies on the northern edge of the coastal plain of south Hampshire, and extends northwards into the clay lowlands. The historic core of the town lies on the west bank of the Wallington River which flows through a tidal creek into Portsmouth Harbour. Fareham was recorded in the tenth century when it was granted to the Bishop of Winchester. The town's prosperity increased from the eighteenth century onwards when it became a popular retirement place for naval officers and older buildings were typically re- fronted in local brick. The twentieth century saw a gradual expansion of the town, particularly in the areas of Heathfield, Catisfield and Fort Fareham.	 High Street – historic and commercial core East Street environs West Street and station environs Town Quay and Lower Quay Victorian suburbs Wallington Village and environs Southern suburbs inter-war and post-war Military establishments, former military defences and industrial areas South-west 1970s urban extensions The Avenue and environs Catisfield and Ranvilles Lane environs Northern suburbs inter-war and post-war
Hill Head and Stubbington	'Hill Head and Stubbington' is a small conurbation coast to the west of Gosport and south of Fareha lies on the low-lying, flat coastal plain with the Meon to the west. It was not until the later twent bulk of the residential development was can conurbation becoming a dormitory settlement areas of Fareham and Gosport. The Hill Head se local visitor attraction, with one of the only Portsmouth and Southampton.	am. The built-up areaDistricte valley of the RiverCentretieth century that the2. Hill Headrried out, with theandto the larger urbanStubbingtonseafront is a popularresidential

- 10.4.3 Features of the landscape such as the coast, river valleys, extensive woodland, poorly drained soils or highly productive land have provided 'natural limits' to the growth of settlements that can still be discerned in parts of the Borough today. So, for example, the southern edge of Fareham coincides with the geological boundary between a band of heavy London Clay to the north (which underlies most of the built area of modern day Fareham) and the tertiary sands and clays of the intensively farmed coastal plain, forming the 'natural edge' of the latter. Similarly, the Meon, Brownwich and Hook valleys form the natural edge to settlement on the western edge of Fareham and the eastern and southern edges of the Western Wards and Warsash. These 'natural boundaries' are critical in maintaining a clear distinction between 'town and country' across the Borough and the separate, distinctive identity of individual settlements.
- 10.4.4 The processes of urban growth and landscape change described above have produced a landscape of very mixed character that embraces the broad spectrum of essentially rural areas of unspoilt countryside, through transitional landscapes on the fringes of built-up areas and along roads, to the true urban landscapes, or townscapes, of the Borough's towns and settlements. This transition means that the boundaries between types are not always clear and that the urban/rural boundary is blurred by the fringe landscapes. The overall distribution of the landscape types across the Borough is shown in Figure 10.2.
- 10.4.5 Landscape Character Areas (LCA) in Fareham borough are listed in Table 10.3. Each was assigned development potential category of A, B or C to reflect high, moderate or low sensitivity to landscape change, respectively. Table 10.3 and Figure 10.4 illustrate the distribution of landscape sensitivity within each LCA.

LCA	Name
1	Upper Hamble Valley
2	Lower Hamble Valley
3	Hook Valley
4	Chilling - Brownwich Coastal Plain
5	Titchfield Corridor
6	Meon Valley
7	Fareham - Stubbington Gap
8	Woodcot - Alver Valley
9	North Fareham Downs
10	Forest Of Bere
11	Portsdown
12	Cams - Wicor Coastal Plain
13	Burridge - Swanwick - Whiteley
14	North Sarisbury

Table 10.3: Landscape Character Areas (LDA Design, 2017)



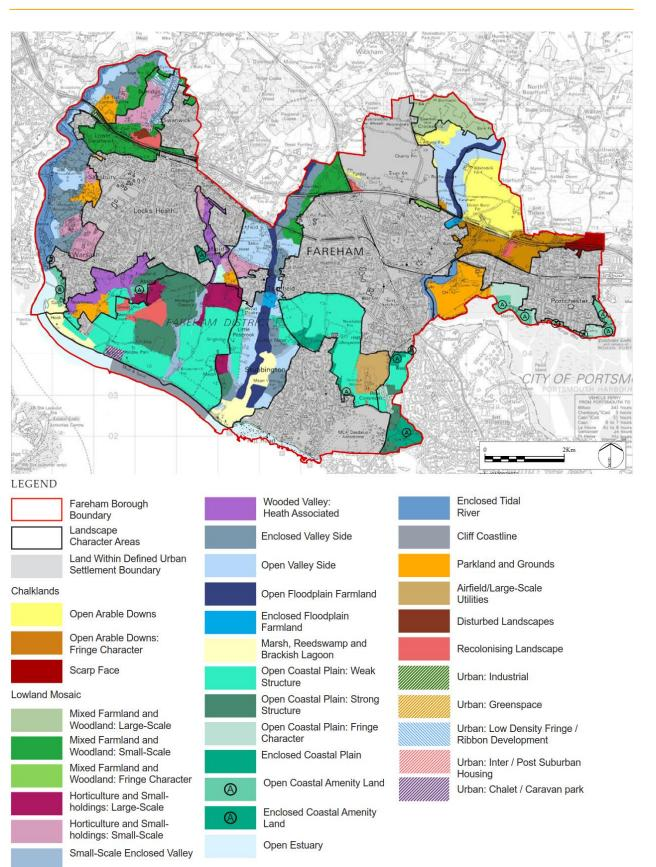


Figure 10.2: Landscape types in Fareham borough (LDA Design, 2017)

113

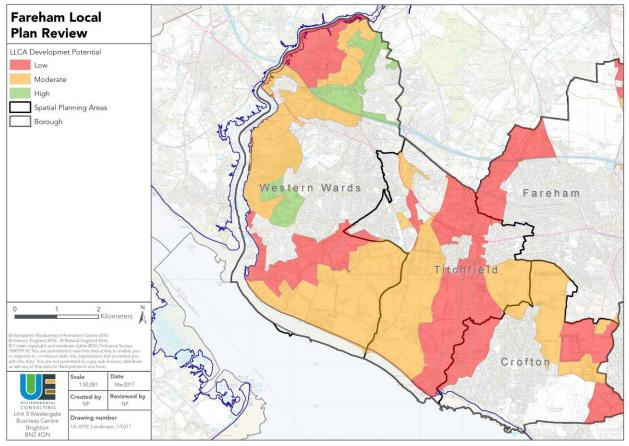


Figure 10.3: Landscape Character Areas and sensitivity to development (west)

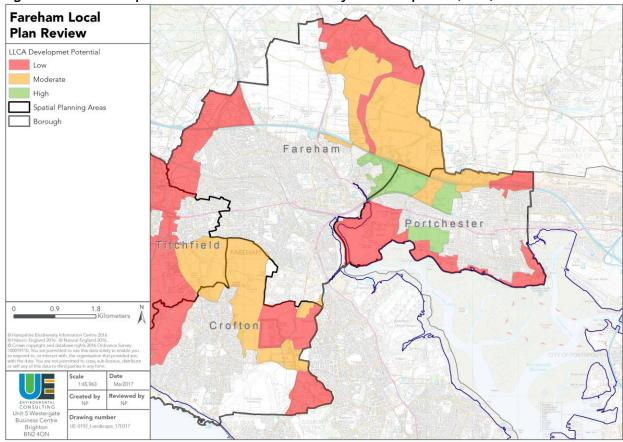


Figure 10.4: Landscape Character Areas and sensitivity to development (east)



10.5 The South Downs National Park

- 10.5.1 National Parks are designated under the provisions of the National Parks and Access to the Countryside Act 1949 to protect high quality landscapes and to secure their permanent protection against development that would damage their special qualities. The Environment Act 1995 revised the original legislation and set out two statutory purposes for National Parks in England and Wales:
 - Conserve and enhance the natural beauty, wildlife and cultural heritage; and
 - Promote opportunities for the understanding and enjoyment of the special qualities of National Parks by the Public.
- 10.5.2 When National Parks carry out these purposes they also have the duty to:
 - Seek to foster the economic and social well being of local communities within the National Parks.
- 10.5.3 The designation order for the South Downs National Park was given in November 2009; the National Park came into being on the 1st April 2010 and was operational from the 31st March 2011. The South Downs National Park replaces the East Hampshire and Sussex Downs Areas of Outstanding Natural Beauty which were designated in 1962 and 1966 respectively.
- 10.5.4 Part of National Park is located adjacent to the north east of Wickham, approximately 1.5km from the northern boundary of the plan area. The landscape of the part of the National Park nearest the borough comprises rolling chalk downland characterised by dry valleys and dotted woodland. Any development within visible range of the National Park (including Welborne) will need to consider both views to the South Downs, and views of the development from within the National Park.

10.6 Tranquillity and Wellbeing

- 10.6.1 Landscape is not just about physical attributes and biological processes, and it does not only represent the countryside; it is also about people and their experience of both urban and rural areas (HCC, 2011). The quality of landscapes and townscapes can affect people's well-being in a number of ways; these are discussed in section 6 on Green Infrastructure / Ecosystem Services.
- 10.6.2 In 2004 the Campaign to Protect Rural England undertook a study of tranquillity, which examined a range of factors including topography, light pollution, noise pollution, the location of man-made features, people's perceptions of tranquillity and other influences. Based on these factors an appraisal of tranquillity was carried out for the whole of England, which mapped the country in 500m by 500m quadrants⁵⁷. Figure 10.5 presents the findings of the CPRE assessment of tranquillity in Fareham⁵⁸.

⁵⁸ CPRE Tranquillity Mapping. Accessed online [13/1/16] at: <u>http://maps.cpre.org.uk/tranquillity_map.html?lon=-</u> 1.17931&lat=50.85390&zoom=12&gclid=CjwKEAiAw4e1BRDfi7vghaWU9jESJACzo9juRLml4yL5HYjv9Gs3CjqdjylwUwhqWrBCMqa1 <u>B1jcbRoCDd_w_wcB</u>



⁵⁷ A more detailed description of the methodology used can be found at [accessed 13/1/16]: <u>http://www.cpre.org.uk/what-we-do/countryside/tranquil-places/in-depth/item/1688-how-we-mapped-tranquillity</u>

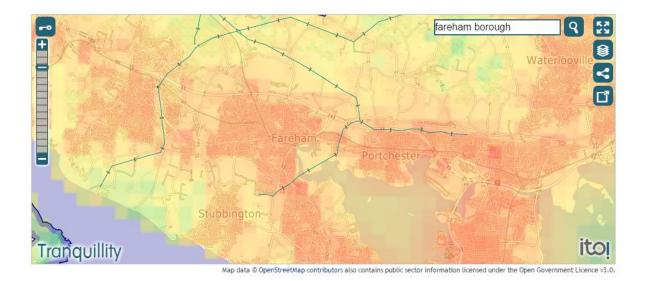


Figure 10.5: Tranquillity in Fareham (source: CPRE)

10.7 Spatial Context

- 10.7.1 Hampshire is a predominantly rural county, comprising arable, grassland and woodland habitats, with just 15% of wards classified as urban (HCC, 2011). Fareham borough lies within the urbanised coastal area known as 'Urban South Hampshire'. To the north of this urbanised area lies a large expanse of downland, encompassing much of the local authority areas of Test Valley, Winchester, Basingstoke & Deane, and East Hampshire. These areas are dominated by arable farming. The county is also characterised by smaller areas of lowland, woodland and heathland, for example in the New Forest, southern parts of Winchester district, eastern parts of East Hampshire, and northern parts of Hart and Basingstoke & Deane boroughs. Where farmland occurs in these areas it is dominated by grasslands for livestock or dairy farming (HCC, 2011).
- 10.7.2 Within Fareham, more rural areas can be found in the Western Wards and Crofton Spatial Planning Areas, as well as in the south of Titchfield and the northern part of Fareham Spatial Planning Areas. It is this northern part of the borough where chalkland landscapes can be found, as well as in the north and west of the Portchester Spatial Planning Area. The western side of the borough has more agricultural and coastal landscape types, as well as wooded valleys.

10.8 Likely Evolution of the Baseline in the absence of the Local Plan Review

10.8.1 If the Local Plan Review is not adopted, it is assumed that relevant policies in the current Local Plan and National Planning Policy would apply. The Local Plan Part 2: Development Sites and Policies Plan should reduce the risk of coalescence of settlements in areas of high development demand through unmanaged development in the countryside. However, without the Local Plan Review, the higher identified need for housing provision could put increased pressure on Fareham's countryside and special landscapes.



June 2017

10.9 Key Issues

- 10.9.1 Key issues for landscape relevant to the Local Plan Review are:
 - Effects on landscape quality from residential growth (and to a lesser extent, employment and retail growth) linked to the Local Plan Review.
 - Further loss of tranquillity from increasing traffic flows and new transport infrastructure, noise and light pollution.
 - Effects on historic landscapes and cultural heritage assets and their settings.
 - Potential effects on landscape quality from poor design and layout of new development areas.
 - Pressures on non-designated sites and landscapes: loss of key landscape features such as woodland or hedgerows.
 - Potential effects on the special qualities (e.g. tranquil; and unspoilt places) of the South Downs National Park, including through impacts on its landscape character and on views from the surrounding area.



This page is intentionally blank.

11 Material Assets

11.1 Summary of Policy and Plan Review

- 11.1.1 The material assets sustainability theme covers a range of policy areas, including waste management, minerals, energy production and previously developed land. National level PPPs seek to protect minerals resources and promote restoration for when minerals workings cease. PPPs at all levels seek to promote the 'waste hierarchy'. This seeks to prioritise waste management in the following order: reduction; reuse; recycling and composting; energy recovery; and disposal. National and regional PPPs also support the use of previously developed land. At the county level, the Hampshire Minerals and Waste Plan (2013) sets out the strategic approach to minerals and waste issues.
- 11.1.2 An expansion of renewable energy production is strongly promoted by European and national PPPs. Under the EU Renewable Energy Directives, the UK is required produce sufficient renewable energy to meet 15% of energy consumption by 2020, and there is an EU-wide target 27% of energy consumption to come from renewable sources by 2030.

11.2 Minerals

11.2.1 The Hampshire Minerals and Waste Local Plan 2013 includes eight Safeguarded Sites for minerals and waste infrastructure within Fareham borough, as listed in Table 11.1 and shown on Figure 11.1⁵⁹, as well as widely distributed deposits of minerals resources including sand, gravel and clay. The plan requires that Hampshire County Council must be consulted on planning decisions which could affect any of these safeguarded sites and resources.

Code	Name	Detail
FA032	Rookery Farm Swanwick, Fareham	Aggregates Recycling
FA069	Barnes Wallis Rd Segensworth (HWRC)	Household Waste & Recycling Centre
FA074	Peel Common WTW Newgate Lane, Stubbington	Wastewater Treatment Works
FA048	Fareham Rail Aggregates Depot Fareham	Aggregates Rail Depot
FA054	Upper Quay Aggregates Wharf, Fareham	Aggregates Wharf
FA070	Broadcut	Waste Transfer Station
FA064	Wallington Depot Fareham	Waste Processing, Aggregates Recycling
FA025	Warren Farm & Down End Quarry, Fareham	Aggregates Rec, Landfill (I), Chalk, Waste Transfer & Processing

Table 11.1: Minerals and Waste Safeguarded Sites (HCC, 2015)

⁵⁹ HCC (2015): Hampshire Minerals and Waste Local Plan Policies Map. Accessed online [25/1/16] at: http://localviewmaps.hants.gov.uk/LocalViewmaps/Sites/MCA/



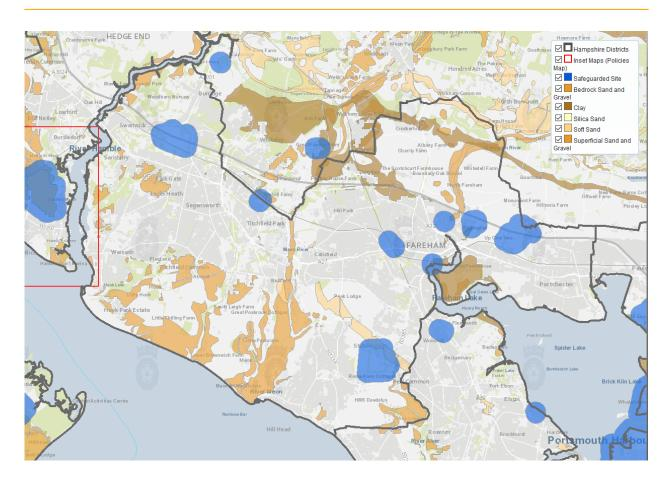


Figure 11.1: Minerals Consultation Area Policies Map for Fareham borough (HCC, 2015)

- 11.2.2 In addition there are 20 currently permitted minerals and waste sites in the borough:
 - Hook Lane Landfill, Warsash, Fareham (completed and restored landfill);
 - Warren Farm and Down End Quarry, Fareham (active; aggregates recycling, landfill, chalk extraction, waste transfer and processing);
 - Rookery Farm, Swanick, Fareham (active; aggregates recycling);
 - Portchester Chalk Pit, Fareham (closed/dormant; chalk extraction);
 - Fareham Rail Aggregates Depot, Fareham (active);
 - Upper Quay Aggregates Wharf, Fareham (active);
 - Wallington Depot, Fareham (active; aggregates recycling, waste processing);
 - Eastern Distributor Road, Segensworth (completed and restored landfill);
 - Unit 6 Crompton Way, Segensworth (active; waste processing);
 - Barnes Wallis Road, Segensworth (active; household waste and recycling centre);
 - Broadcut (active; waste transfer station);
 - Wood Farm, Funtley (completed and restored landfill);
 - Wallington Hill, Fareham (active; combined sewer overflow);
 - Land within Allotment Gardens, The Gillies (active; waste water treatment works);



- Peel Common WTW, Newgate Lane, Stubbington (active; waste water treatment works);
- Wickham Road WTW, Fareham (active; waste water treatment works);
- Hook Park WTW, Workman's Lane, Hook, Warsash (active; waste water treatment works);
- Charity Farm, 127 Wickham Road, Fareham (inactive; waste recycling);
- Unit 1 Pinks Sawmill, Wickham Road, Fareham (active; waste transfer station); and
- Down Barn Farm, Boarhunt Road, Fareham (active; waste recycling).

11.3 Waste and Recycling

11.3.1 Over the last eight years, the amount of household waste generated in England and the South East has gradually declined while the proportion that is recycled has increased, although these trends have plateaued somewhat in the last four years⁶⁰; see Figure 11.2. In Fareham the trend appears to be reversed, with recycling rates above the regional and national rate at 42.1% at the beginning of the period before falling back to 34.4% in 2014/15.

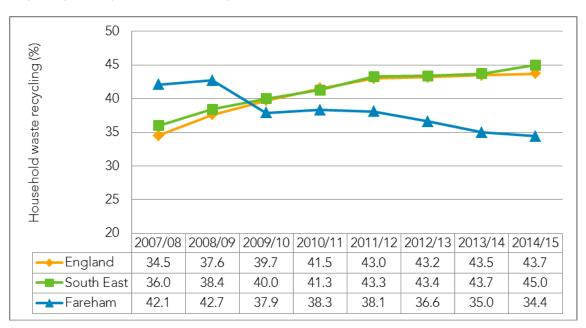


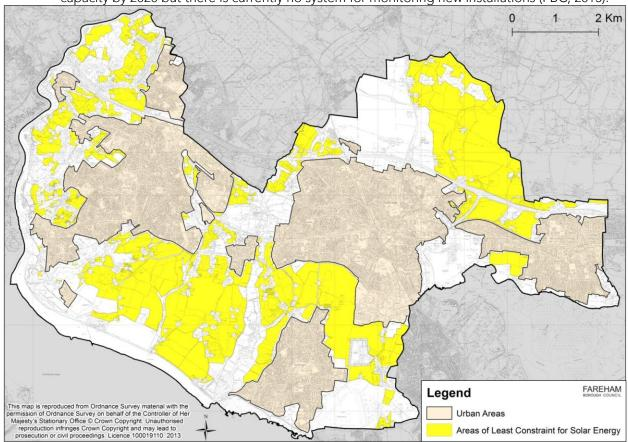
Figure 11.2: Proportion of household waste sent for recycling/composting (Defra, 2015)

11.4 Renewable Energy

11.4.1 The Renewable and Low Carbon Energy Capacity Study for the borough (Parsons Brinckerhoff, 2013) made a conservative estimate that there were approximately 3.8MW_e and 2.3MW_{th} of installed capacity in 2013. However, the available renewable energy resource is better than the average for the UK, with good opportunities available in wind, small-scale hydropower, biomass and particularly solar. The report estimates a maximum theoretical solar PV capacity of 1,664MW (ground-mounted) and 72.3MW of wind capacity (based on 300m property buffer and ecological designations), and presents maps of the least constrained areas of the borough

⁶⁰ Defra (2015): ENV18 - Local authority collected waste: annual results tables. Accessed online [25/1/16] at: https://www.gov.uk/government/statistical-data-sets/env18-local-authority-collected-waste-annual-results-tables





(Figure 11.3 and Figure 11.4). The borough has a renewable energy target of 12MW installed capacity by 2020 but there is currently no system for monitoring new installations (FBC, 2015).

Figure 11.3: Areas of least constraint for solar energy (Source: FBC)



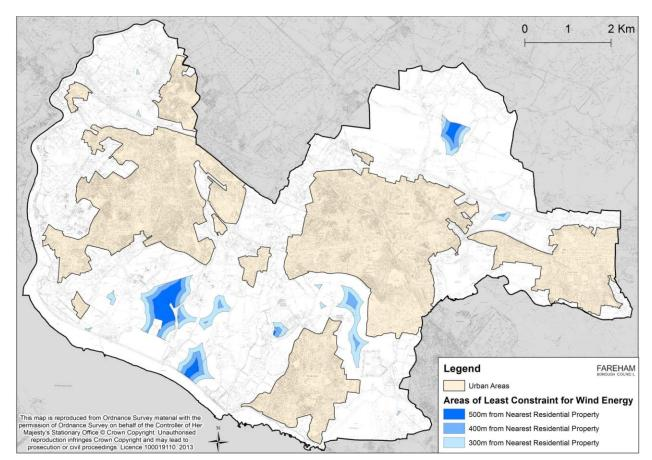


Figure 11.4: Areas of least constraint for wind energy (Source: FBC)

11.5 Infrastructure Delivery

- 11.5.1 The development of Welborne will require substantial infrastructure investment through a combination of developer funding and public sector support, including (FBC, 2014d):
 - Affordable housing;
 - Transport infrastructure (highways and public transport);
 - Water supply and waste water treatment infrastructure
 - Health and care facilities;
 - Green and environmental infrastructure;
 - Telecoms infrastructure;

- Education & pre-school facilities;
- Energy supply infrastructure including potential renewable heat generation;
- Workspace and business support facilities;
- Waste management infrastructure;
- Sports and leisure facilities;
- Community facilities; and
- Public realm investment.
- 11.5.2 The wider infrastructure needs of the borough are identified in the borough Infrastructure Delivery Plan (excluding Welborne; FBC 2014e) and are funded through a combination of Community Infrastructure Levy funds, developer contributions from planning obligations and public sector support.

11.6 Previously Developed Land

11.6.1 The borough has a target for >60% of all new homes to be built on previously developed land, which was being significantly exceeded between 2007/08 and 2009/10 but has not been met for the past four monitoring periods⁶¹; see Table 11.2. This is because the definition of previously developed land changed to exclude residential garden sites.

Year	Dwellings on previously developed land (%)
2013/14	30.2%
2012/13	26.9%
2011/12	54.7%
2010/11	35.7%
2009/10	93.3%
2008/09	85.9%
2007/08	81.7%

Table 11.2: Residential completions on previously developed land (Source: FBC)

- 11.6.2 The National Land Use Database of Previously Developed Land, published by the Homes & Communities Agency, is intended to present a record of all previously developed land and buildings in England that may be available for development, whether vacant, derelict, or still in productive use. The latest statistical release (2012⁶²) included a low rate of return from local authorities and was collated with no validation. Data for 2013 or later years have not been commissioned.
- 11.6.3 The data for Fareham included 22 sites and a total area of 79.3ha. However, one site (HMS Daedalus) was 69.8ha, with the remaining 21 sites all measuring under 1ha each. The latest Register of Public Sector Land (December 2015⁶³), which lists government-owned sites that may yield surplus land for development, did not include any sites in Fareham borough.

11.7 Spatial Context

- 11.7.1 All five Spatial Planning Areas have at least one safeguarded site from the Minerals and Waste Local Plan. Large parts of rural Titchfield and the Western Wards harbour deposits of gravel, sand and clay, together with smaller sections of Crofton, Fareham and Portchester.
- 11.7.2 Large parts of rural Titchfield, the Western Wards and Crofton are mapped as least constrained regarding solar energy generation, with smaller areas of potential in Fareham and Portchester.

^{22/12/15.} Accessed online [28/1/16] at: https://data.gov.uk/dataset/epims/resource/59eac8c7-7008-45b9-ab7a-a9a6d66cb117



⁶¹ Fareham LDF Annual Monitoring Reports 2009 to 2015, the latest of which is available online [25/1/16] at: http://www.fareham.gov.uk/PDF/planning/amr2015.pdf

 ⁶² Homes & Communities Agency (2014): National Land Use Database of Previously Developed Land 2012. Accessed online
 [28/1/16] at: https://www.gov.uk/government/statistics/national-land-use-database-of-previously-developed-land-2012-nlud-pdl
 ⁶³ Cabinet Office (2015): Central Government Property and Land including Welsh Ministers estate: Register of Public Sector Land

Least constrained land for wind energy generation is far less prevalent and focused on Chilling (Western Wards), Brownwich (Titchfield) and north of Fareham.

11.8 Likely Evolution of the Baseline in the absence of the Local Plan Review

- 11.8.1 If the Local Plan Review is not adopted, it is assumed that relevant policies in the current Local Plan and National Planning Policy would apply. Baseline trends relevant to material assets that may continue under such a scenario include:
 - Increased overall production of waste and, possibly, increasing rates of recycling and composting as newer homes are designed to be more waste efficient and access to recycling facilities is improved.
 - Increased renewable energy generation as progress is made towards the target of 12MW installed capacity by 2020 set out in Core Strategy Policy CS16.
 - High proportion of housing completions on greenfield land (including Welborne) despite the Core Strategy's focus on previously developed land within the most sustainable and accessible settlements.

11.9 Key Issues

- 11.9.1 Key issues for material assets relevant to the Local Plan Review are:
 - There is a need to protected safeguarded minerals and waste sites and minerals deposits from negative effects of development, including sterilisation.
 - Household recycling rates are unfavourable compared to national and regional averages and require improvement to accommodate growth. New local recycling centres will be required to serve new development allocations.
 - There is significant potential to utilise recycled and reused materials through development in the borough.
 - Meeting targets for the use of previously developed land will be challenging given the past change in definition of residential garden land and quantum of new development planned for Welborne.
 - There are widespread opportunities to increase the capacity of the borough's renewable energy generation, particularly for solar PV, although the national policy context for such development is becoming less favourable.

This page is intentionally blank.

12 Population and Quality of Life

12.1 Summary of Policy and Plan Review

- 12.1.1 PPPs on population include a range of different objectives, including tackling social exclusion, improving human rights and public participation, improving health, and ensuring every child has the chance to fulfil their potential by reducing levels of education failure, ill health, substance misuse, crime and anti-social behaviour. At the regional and local levels, support for cultural diversity and young people are key aims. The Equality Act 2010 is the law intended to achieve equal opportunities in the workplace and in wider society. The act protects everyone against unfair treatment, on the basis of protected characteristics: age, disability, gender reassignment, marriage and civil partnership, pregnancy and maternity, race, religion or belief, sex, and sexual orientation.
- 12.1.2 Community cohesion can be supported through new education, health, leisure and recreational facilities. Deprivation should be limited by: promoting development location which improves accessibility to services, facilities and amenities; enhancing the local environment through appropriate land use, design and layout and incorporation of green infrastructure; facilitating the provision of new educational and learning facilities to help improve skills and increase opportunities; and supporting social inclusion.

12.2 Population Size, Structure, Density and Growth

- 12.2.1 In June 2014 the population of Fareham was 114,300 people, with 49% male and 51% female⁶⁴.
 In 2011 the population density was high, at 15 persons per hectare in comparison to the South East (4.5) and England where density was 4.1 persons per hectare, and there were an average of 2.39 people per household⁶⁵.
- 12.2.2 Population growth in Fareham has recently progressed at a slower rate than that experienced regionally and nationally⁶⁶, as shown in Table 12.1. From 2008 to 2014 the population of the borough has grown from 110,200 to 114,300, an overall increase of 3.7%. This is a slightly lower rate of increase than the figures for the South East and England during the same period, which were 5.3% and 4.8% respectively.
- 12.2.3 It is also predicted that the borough's population will grow at a relatively steady pace in the next few decades, as suggested in Figure 12.1, from 115,800 in 2016 (start of the LPR period) to 123,400 in 2026 to 129,800 in 2036 (end of the LPR period), or a 12.1% increase over the plan

 ⁶⁵ Based on a 2011 population of 111,581 within 46,579 households over 7,423ha in the borough. Neighbourhood Statistics:
 <u>Population Density, 2011 (QS102EW)</u> and <u>Accommodation Type - Households, 2011 (QS402EW)</u>. Accessed online [25/1/16].
 ⁶⁶ Neighbourhood Statistics: <u>Resident Population Estimates, All Persons</u>. Accessed online [25/1/16].



⁶⁴ Neighbourhood Statistics: Key Figures for People and Society: Population and Migration. Accessed online [6/1/16].

period⁶⁷. This is lower than the 14.1% expected for the South East and 12.5% expected for England. The age group with the greatest projected percentage change in population is 65+ years at 50.9% over the plan period.

Year	Fareham	South East	England
2008	110.2	8,426.4	51,815.9
2009	110.8	8,490.9	52,196.4
2010	111.4	8,577.8	52,642.5
2011	111.9	8,652.8	53,107.2
2012	112.8	8,724.7	53,493.7
2013	113.6	8,792.8	53,865.8
2014	114.3	8,873.8	54,316.6

Table 12.1: Mid-Year Population Change 2008-2014 (thousands) (Source: ONS)

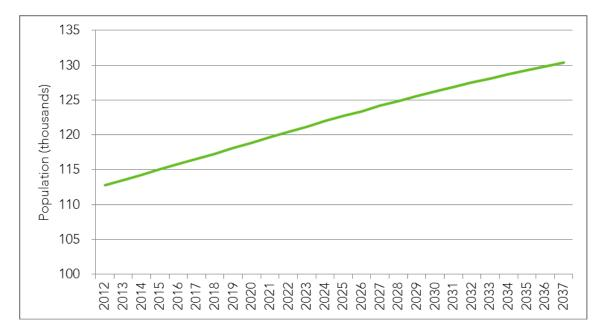


Figure 12.1: Population projection (thousands) (Source: ONS, 2014)

12.3 Age and Ethnicity

12.3.1 Table 12.2 shows that the highest percentage of people living in Fareham were aged 25-49 in 2011⁶⁸. This is also the largest age range in the South East and in England. The lowest proportion of people were aged 16-24 in Fareham where they accounted for 9.8% of the total population. Again this is mirrored on a regional and national level.

⁶⁸ Neighbourhood Statistics: Key Figures for People and Society: Population and Migration. Accessed online [25/1/16].

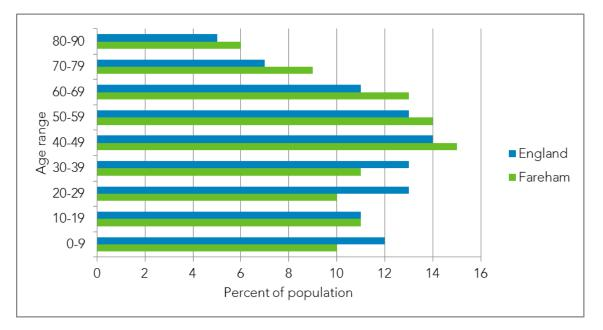


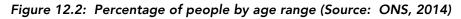
⁶⁷ ONS (2014): <u>Subnational Population Projections</u>, 2012-based projections. Accessed online [25/1/16].

Age range	Fareham	South East	England
0-15yrs	17.0	19.0	19.0
16-24yrs	9.8	11.0	11.4
25-49yrs	30.6	32.9	34.0
50-64yrs (Males), 50-59yrs (Females)	17.1	15.7	15.3
65yrs+ (Males), 60yrs+ (Females)	25.4	21.4	20.3

Table 12.2: Percentage of people by age range (2011) (Source: ONS, 2011)

12.3.2 Using a decadal approach to age, Figure 12.2 shows that in 2014 the largest group in Fareham and England was those aged 40-49yrs⁶⁹. However, in Fareham the next largest groups go up the scale to 50-59yrs and 60-69yrs, whereas in England the next largest groups go down the scale to 30-39yrs and 20-29yrs, again illustrating the trend towards an ageing population in Fareham.





12.3.3 In Fareham in 2011, as can be seen in Figure 12.3, the majority of people identified their ethnicity as being White British, and this proportion was much higher than for the regional and national averages⁷⁰. Similarly, far fewer people in Fareham identified themselves as White Other, Mixed, Asian, Black or Other ethnicity when compared to the figures for the South East and England.

⁷⁰ Neighbourhood Statistics: <u>Ethnic Group, 2011 (QS201EW)</u>. Accessed online [25/1/16].



⁶⁹ ONS (2014): <u>Subnational Population Projections, 2012-based projections</u>. Accessed online [25/1/16].

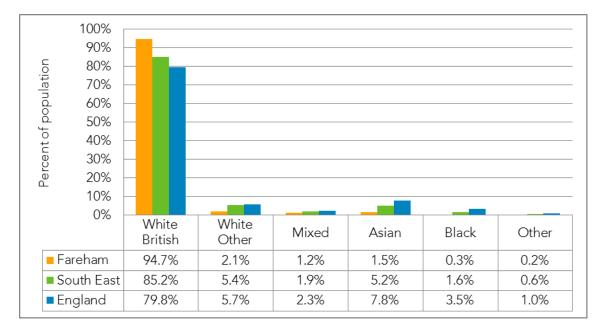
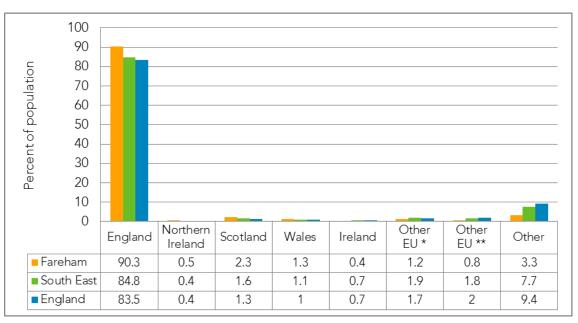


Figure 12.3: Percent of population by ethnicity (2011) (Source: ONS, 2011)

12.4 Migration and Community Patterns

12.4.1 Fareham, as can be seen in Figure 12.4, has a higher percentage of people born in England (90.3%) than the South East and England (84.% and. 83.5% respectively)⁷¹. The South East and England have a higher percentage of people from outside of the UK and Ireland. In comparison to Fareham, in the South East there are 6.4% more people born outside of the UK and in England there are 8.1% more.



* Member Countries in March 2001; ** Accession Countries April 2001 to March 2011

Figure 12.4: Percent of people by place of birth (2011) (Source: ONS, 2011)

⁷¹ Neighbourhood Statistics: <u>Country of Birth, 2011 (KS204EW)</u>. Accessed online [25/1/16].



12.4.2 Fareham also has a much lower percentage of people who have been resident in the UK for between 0 and 10 years at 1.8% (see Figure 12.5) which compares to 6.0% in the South East and in 6.8% England⁷².

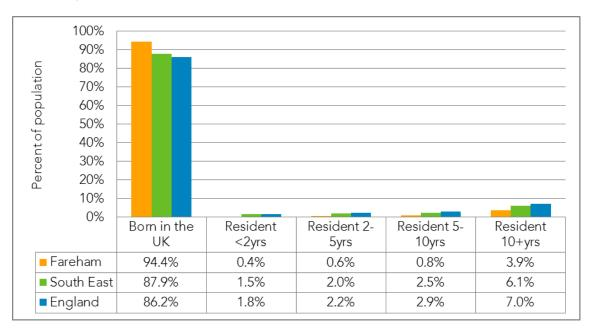


Figure 12.5: Percentage of people by time spent living in the UK (2011) (ONS, 2011)

12.5 Indices of Multiple Deprivation

12.5.1 In general, deprivation in Fareham is low. Based on the Indices of Multiple Deprivation 2015 (DCLG, 2015), the borough is ranked the 14th least deprived In England at 312 out of 326. Hampshire was ranked the 12th least deprived upper tier authority in England. In Fareham there are no lower super output areas (LSOA) in the 10% most deprived communities of England and no LSOAs in the 11%-20% most deprived communities; of the 73 LSOAs in Fareham, just seven are among the 50% most deprived communities of England. As can be seen at Figure 12.7 these tend to be concentrated around central, south and west Fareham, and rural Titchfield.

12.6 Unemployment

12.6.1 Figure 12.6 shows that in Fareham between March 2006 and March 2013 (the latest available data) the unemployment rate has fluctuated but has remained between 3% and 5%⁷³. Overall it has increased by 1.0% in this time frame, significantly less than in the South East and England unemployment where rates have increased by 2.1% and 2.8% respectively. Fareham's unemployment rate has been consistently lower than that of the regional and national scales.

⁷³ Neighbourhood Statistics: <u>Worklessness: Economic Activity</u>. Accessed online [25/1/16].



⁷² Neighbourhood Statistics: Length of Residence in the UK, 2011 (QS803EW). Accessed online [25/1/16].

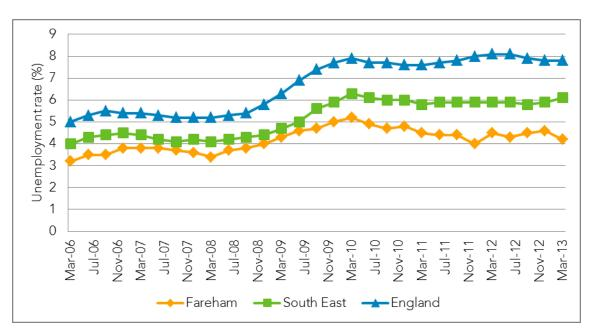


Figure 12.6: Unemployment rate 2006-2013 (Source: ONS, 2013)

12.7 Crime

12.7.1 Fareham has generally low levels of crime. In 2009, the borough had a crime rate of 34 offences per 1,000 population, compared to a crime rate of 49 offences per 1,000 population in the Hampshire force area and 50 offences per 1,000 population in England and Wales⁷⁴. As shown by Table 12.3, crime rates for most types of offences in the borough have fallen over the last two reporting periods⁷⁵, with the exception of a slight increase in the rates of robbery, drug and sexual offences. Data prior to 2011 are not directly comparable.

Variable	2011-12	2012-13
Violence with Injury	447	404
Violence without Injury	391	356
Robbery	11	16
Theft from the Person	65	39
Criminal Damage and Arson	955	765
Domestic Burglary	175	141
Non Domestic Burglary	262	261
Vehicle Offences (Includes Theft of and from Vehicles)	410	325
Drug Offences	244	253
Sexual Offences	80	88

Table 12.3:

⁷⁵ Neighbourhood Statistics: <u>Notifiable Offences Recorded by the Police</u>. Accessed online [25/1/16].



⁷⁴ Home Office (2010): Local Authorities: Recorded crime for seven key offences and BCS comparator 2007/08 to 2008/09. Accessed online [25/1/16] at: <u>http://data.gov.uk/dataset/local-authority-recorded-crime-key-offences-2007-2009</u>

12.8 Spatial Context

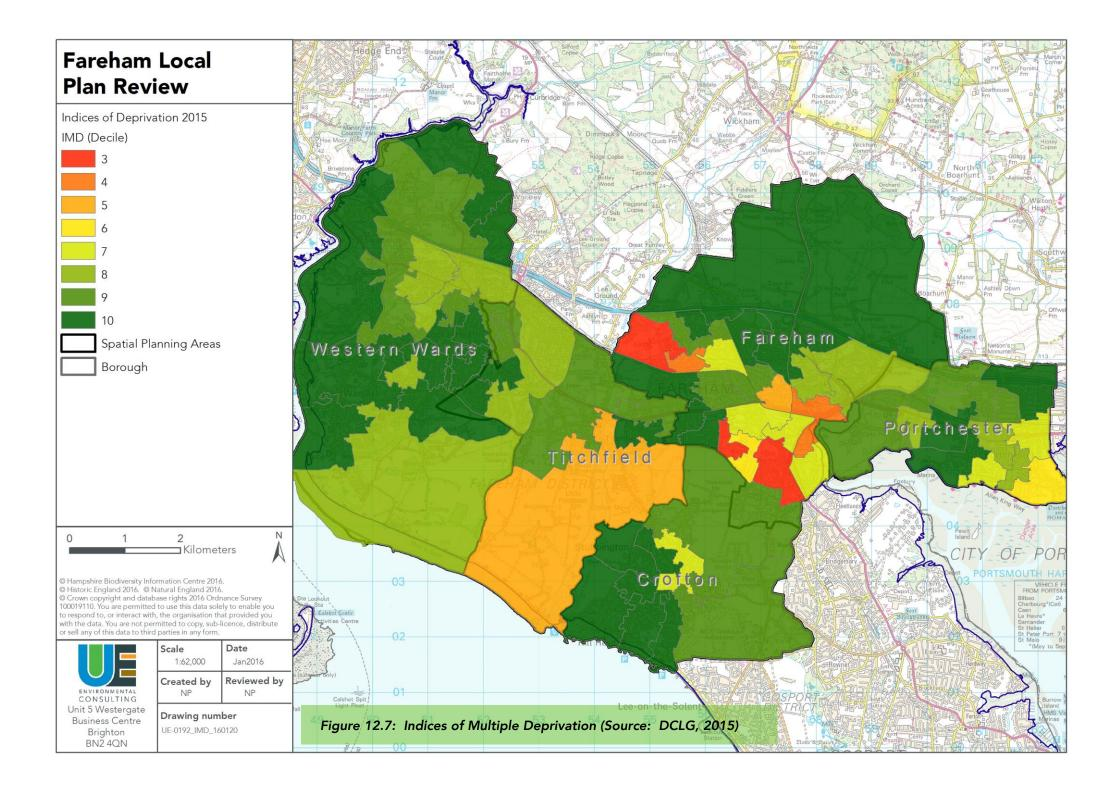
12.8.1 Figure 12.8 maps the Index of Crime Deprivation (DCLG, 2015) for Fareham borough, and shows that, as with other indices, the Western Wards and Crofton Spatial Planning Areas are among the least deprived communities in the country, together with urban parts of Titchfield and Portchester. Fareham has pockets of more deprived areas, with communities in west and south Fareham most affected by crime deprivation.

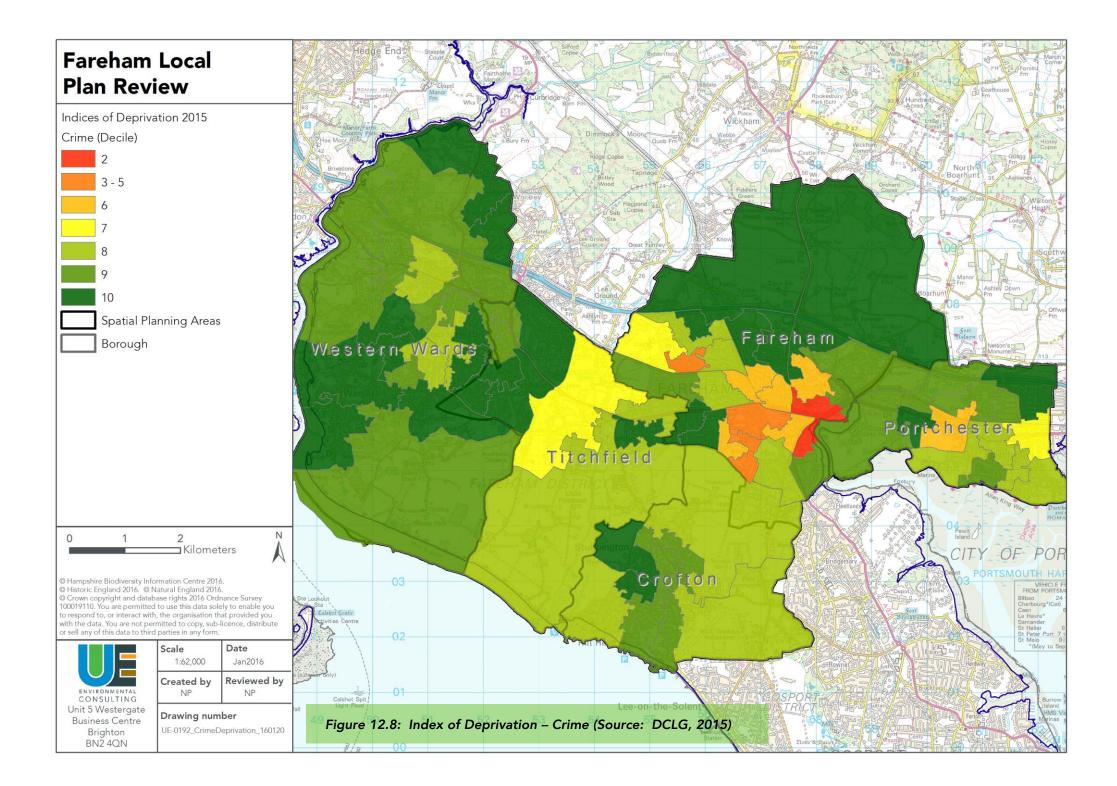
12.9 Likely Evolution of the Baseline in the absence of the Local Plan Review

- 12.9.1 If the Local Plan Review is not adopted, it is assumed that relevant policies in the current Local Plan and National Planning Policy would apply. Baseline trends relevant to population and quality of life that may continue under such a scenario include:
 - Population growth in the borough will increase demand for housing, services and infrastructure, particularly around Fareham and Welborne.
 - The rate of population ageing may slow as new residential development at Welborne is likely to be occupied by a higher proportion of younger families at least in the first instance.
 - Employment and earnings could increase as developments in the plan area become operational and the economic climate improves.

12.10 Key Issues

- 12.10.1 Key issues for population and quality of life relevant to the Local Plan Review are:
 - Population growth in the borough will increase demand for housing, services and infrastructure, particularly around Fareham and Welborne.
 - An ageing population and an increased dependency ratio in the borough have the potential to lead to implications for service provision.
 - Whilst crime rates are low in the borough, perceptions of security and fear of crime are an issue for many residents.
 - Unemployment has increased at a lower rate than regionally and nationally since the economic downturn in 2008.
 - Although in general levels of deprivation in Fareham are low, the IMD sub-domains for outdoors living environment, geographical barriers to housing and services, and adult skills are those which the borough performs least favourably.
 - The development of a high quality and multifunctional green infrastructure network in the area will be a key contributor to quality of life in the plan area.





This page is intentionally blank.

13 Soil

13.1 Summary of Policy and Plan Review

13.1.1 National and regional policies and strategies on soil seek to: prevent soil pollution; reduce soil erosion from wind and water; maintain soil diversity; improve the quality of soil, including through the remediation of contaminated land and through promoting an increase in organic matter in soil; protect and enhance stores of soil carbon and water; recognise soils' role for natural systems; and increase the resilience of soils to a changing climate. The PPPs also have a focus on protecting the quality and availability of agricultural land, especially best and most versatile agricultural land, by reducing soil degradation, maintaining soil productivity, limiting compaction and a range of other approaches.

13.2 Soils and Agricultural Land

- 13.2.1 Soil is a vital natural resource with a range of key functions including (Defra, 2011c):
 - Nutrient cycling;
 - Water regulation;
 - Carbon storage;
 - Support for biodiversity and wildlife; and
 - Providing a platform for food and fibre production and infrastructure.
- 13.2.2 Good quality soil hence underpins a number of important ecosystem functions and contributes to the provision of ecosystem services. The plan area has a soil resource which has developed since the last ice age 10,000 years ago. This encompasses a range of soils types which reflect complex interactions between underlying geology, landform, past and existing land use and climate.
- 13.2.3 Soil quality has a strong influence on the quality of agricultural land. The Agricultural Land Classification system provides a method for assessing the quality of farmland to enable informed choices to be made about its future use within the planning system. A number of consistent criteria used for assessment include; climate (temperature, rainfall, aspect, exposure, frost risk), site (gradient, micro-relief, flood risk) and soil (depth, texture, stoniness).
- 13.2.4 The Agricultural Land Classification (ALC) system classifies land into five grades, with Grade 3 subdivided into Subgrades 3a and 3b. The best and most versatile (BMV) land is defined as Grades 1, 2 and 3a, which is deemed to be the land which is most flexible, productive and efficient in response to inputs, and which can best deliver future crops for food and non food uses such as biomass, fibres and pharmaceuticals. Local Planning Authorities are required as part of the Local Plan process to prioritise the use of lower quality land (i.e. non-BMV) in preference of that of higher quality (Grades 1, 2 and 3a) in line with paragraph 112 of the NPPF.



- 13.2.5 Agricultural Land Classification maps were produced for England and Wales in the 1970s to provide general strategic guidance on land quality to planners, and are supplied by Natural England. They show only five grades because their preparation preceded the subdivision of Grade 3 and the refinement of criteria, which occurred after 1976. Figure 13.1 shows the ALC mapping for the borough and indicates that, while Grade 1 agricultural land is almost entirely absent, a large proportion of the plan area is classified as Grade 2 or 3.
- 13.2.6 Post-1988 data is also available from Natural England but only for selected areas which have been re-surveyed in greater detail and to revised guidelines and criteria. Additional surveys are carried out on an ad hoc basis as part of the development planning process for specific sites. Currently available post-1988 data for the borough are shown on Figure 13.2. This shows that land within the Welborne policy boundary immediately north and south of the M27 is Grade 3b, however, approximately 187ha in the north of the site is assessed as Grade 3a best and most versatile agricultural land. There are other pockets of BMV land around Portchester, Peel Common, Stubbington and Warsash.

13.3 Spatial Context

- 13.3.1 Hampshire as a whole is predominantly identified as Grade 3 agricultural land (56.9%), with only 4.9% identified as Grade 2, and 0.4% at Grade 1⁷⁶. Fareham borough makes a significant contribution to the amount of Grade 2 agricultural land in the county, with other high quality agricultural land occurring in the North Downs near Basingstoke, to the east of Alton, southern parts of Winchester district, and coastal areas of the New Forest. In terms of soil types, much of Hampshire comprises 'freely draining slightly acid loamy soils' and 'shallow lime-rich soils over chalk or limestone', though the urban south of the county (as well as the New Forest) comprises mainly 'slowly permeable seasonally wet slightly acid but base-rich loamy and clayey soils'⁷⁷.
- 13.3.2 Within Fareham borough, better quality agricultural land is present in all five Spatial Planning Areas, particularly in the north of Fareham, the west of Portchester, the northeast of Crofton, the south of Titchfield, and the southeast of the Western Wards Spatial Planning Area. The latter area differs from the rest of Fareham borough due to its 'freely draining very acid sandy and loamy soils', whilst there is an area of 'loamy soils with naturally high groundwater' at the confluence of the Crofton and Fareham Spatial Planning Areas⁷⁸.

13.4 Likely Evolution of the Baseline in the absence of the Local Plan Review

13.4.1 If the Local Plan Review is not adopted, it is assumed that relevant policies in the current Local Plan and National Planning Policy would apply. Soils in England continue to be degraded by human actions including urban development, which can make them vulnerable to erosion, compaction and loss of organic matter. The Local Plan Part 2: Development Sites and Policies,

http://magic.defra.gov.uk/MagicMap.aspx

⁷⁸ Ibid.

⁷⁶ Winchester District Council (2011): North of Fareham Strategic Development Area: Summary Landscape Appraisal. Accessed online [12/1/16] at: <u>http://www.winchester.gov.uk/assets/files/2882/FarehamSDALandscapeAppraisal-23.06.11.pdf</u>

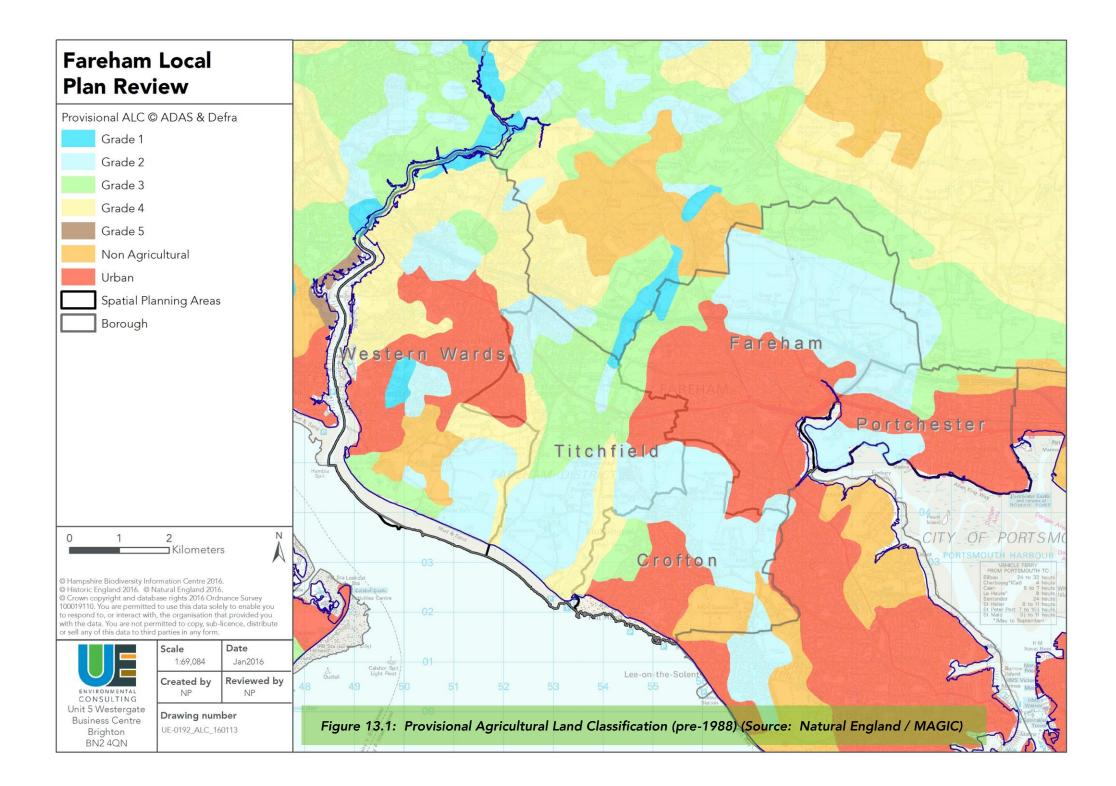
⁷⁷ National Soil Resources Institute (2005): Soilscapes (England). Accessed online [12/1/16] at:

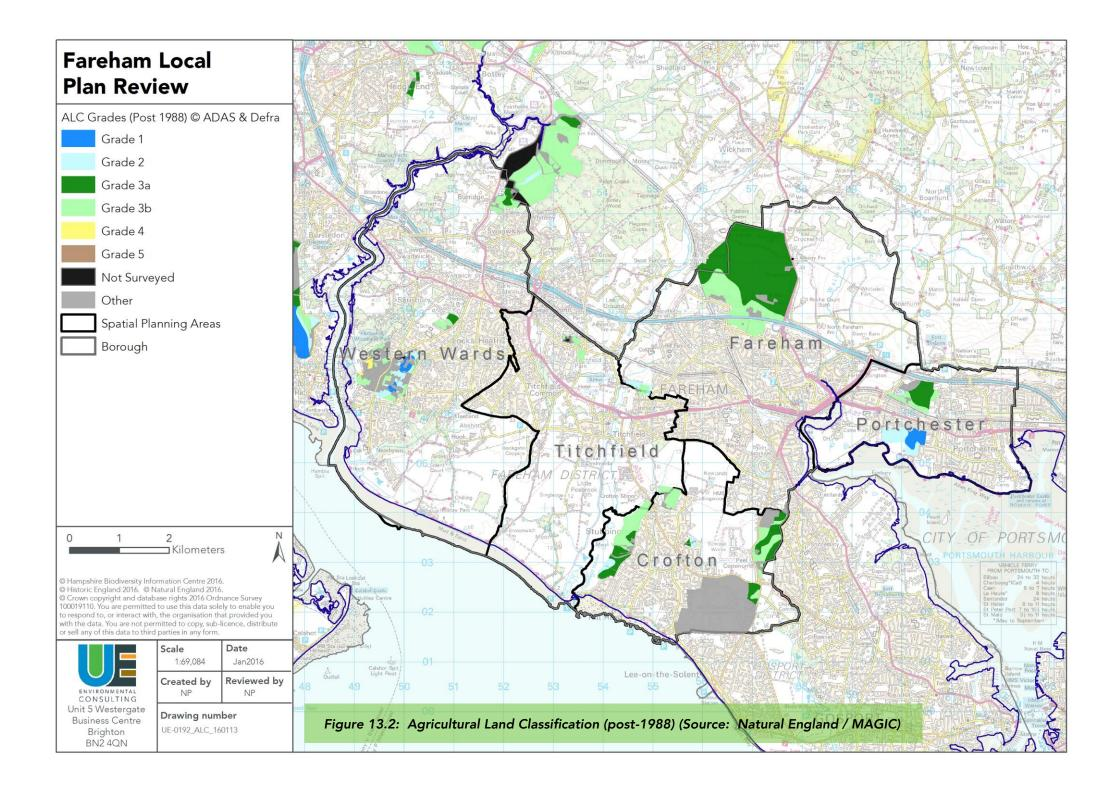
adopted in 2015, should reduce the risk of areas of high quality agricultural land outside of the settlement boundaries (including Welborne) being lost to development. However, without the Local Plan Review, the higher identified need for housing provision could nevertheless put increased pressure on Fareham's soil resource, and result in greater soil compaction.

13.5 Key Issues

- 13.5.1 Key issues for soil relevant to the Local Plan Review are:
 - > The plan area is underlain with areas of the best and most versatile agricultural land.
 - Growth has the potential to lead to a loss of soil resources, an increase in soil erosion, and a loss of productivity and function.
 - Given the expected loss of c.187ha of Grade 3a best and most versatile agricultural land at Welborne, any future changes to defined urban settlement boundaries should seek to avoid further loss of BMV land.
 - The Council should ensure there is sufficient detailed information to apply the requirements of the NPPF in order to provide the necessary evidence to underpin the Local Plan. Where no reliable information is available, it would be reasonable to expect that developers should commission a new ALC survey for any sites they wish to put forward for consideration in the Local Plan.







This page is intentionally blank.

14 Water

14.1 Summary of Policy and Plan Review

- 14.1.1 National water policies are primarily driven by the aims of the EU Water Framework Directive 2000/60/EC, as translated into national law by the Water Framework Regulations 2003. Key objectives include improving the quality of rivers and other water bodies to 'good ecological status' by 2015; considering flood risk at all stages of the plan and development process in order to reduce future damage to property and loss of life; and incorporating water efficiency measures into new developments.
- 14.1.2 The NPPF requires the planning system to contribute to and enhance the natural and local environment by: preventing new and existing development from contributing to or being put at unacceptable risk from, or being adversely affected by unacceptable levels of soil, air, water or noise pollution or land instability. It seeks to ensure that all types of flood risk are taken into account, over the long term, during the planning process to avoid inappropriate development in areas at risk of flooding, and to direct development away from areas of highest risk.
- 14.1.3 National and regional strategies also focus on maintaining and protecting the availability of water. Water treatment in Fareham borough is managed by Southern Water, whilst drinking water supply is managed by either Southern Water or Portsmouth Water, depending on the geographic location of the household. Portsmouth and Southern Water's Water Resource Management Plans provide the means of enabling water to be supplied and treated in the area covered by the plan. Water supply and use is guided by Environment Agency's Abstraction Licensing Strategies. The River Basin Management Plan (South East River Basin District) highlights the current state of watercourses in the area, and the opportunities and actions for improvements in order to meet Water Framework Directive objectives.

14.2 Watercourses

14.2.1 Fareham borough overlaps with the catchment areas of three main rivers; the River Hamble, the River Meon and the Wallington River. The River Hamble marks the western borough boundary, splitting at Botley, north of the borough, to form two main tributaries. The River Meon, which rises west of Petersfield, flows southwards to the west of Fareham town centre, and enters the Solent downstream of Titchfield. The Wallington rises close to Waterlooville, and flows through North Fareham, southwards into Portsmouth Harbour to the east of Fareham town centre.

14.3 Water Resources

14.3.1 Groundwater provides the majority of water in the wider South Hampshire area. A major intermediate aquifer underlies north Fareham and as such is an important source of water for the wider sub-region. In this context the most sensitive parts of the borough in terms of



drinking water overlie the Portsdown Chalk Formation and Spetisbury Chalk Member. Water for Fareham borough is supplied by both Portsmouth Water, who supply water to homes to the east of the Meon River, and Southern Water, who supply the remainder of the borough.

- 14.3.2 Portsmouth Water sources drinking water from a mix of natural springs, wells and boreholes and river abstraction, but water supplied to Fareham borough is mostly abstracted from the River Itchen. Most Portsmouth Water abstractions are linked to river flows, either directly at the Itchen via Gaters Mill, or indirectly through groundwater abstractions affecting the Hamble, Meon, Wallington, Ems and Lavant which were all (except for the Meon) subject to Water Framework Directive (WFD) investigations during the AMP5 period (2010 2015). Southern Water draws its supply from both surface and groundwater sources. Surface water is drawn from abstractions at Testwood on the River Test, and Otterbourne on the Itchen. Groundwater is drawn from the Chalk aquifer.
- 14.3.3 Abstraction Licensing Strategies (ALS) are six year strategies developed by the Environment Agency for managing water resources at the local level. ALS are produced for every river catchment area in England and Wales; Fareham borough is covered by the East Hampshire ALS (Environment Agency, 2013) which contains maps and descriptions of the local Water Management Units, groundwater and surface water, and an assessment of water availability at times of low flow normally mid to late summer. ALS also classify each Water Management Unit into one of three main categories: 'water available for licensing'; 'restricted water available for licensing'; or 'water not available for licensing'. The East Hampshire ALS suggests that the Wallington River and the River Meon catchments are in the latter category, i.e. their flows are below the indicative flow requirement to help support Good Ecological Status (as required by the WFD), and as such, no further consumptive licences will be granted. The River Hamble catchment has water available for licensing at the bottom of the catchment but not at the top. Groundwater is available for abstraction, though no further consumptive licences will be granted in the north of the borough.
- 14.3.4 The Environment Agency defines groundwater Source Protection Zones (SPZ) to protect sources such as wells, boreholes and springs from contamination risk via pollution protection measures and monitoring of potentially polluting activities. The vulnerability of groundwater to pollution is determined by the physical, chemical and biological properties of the soil and rocks, which control the ease with which an unprotected hazard can affect groundwater. SPZs are subdivided into four zones which show the risk of contamination from any activities that might cause pollution in the area:
 - Zone 1 (Inner Zone): Defined as the 50 day travel time from any point below the water table to the source. This zone has a minimum radius of 50 metres. Zone 1c applies for subsurface only activity.
 - Zone 2 (Outer Zone): Defined by a 400 day travel time from a point below the water table. The previous methodology gave an option to define SPZ2 as the minimum recharge area required to support 25 per cent of the protected yield. This option is no longer available in defining new SPZs and instead this zone has a minimum radius of 250 or 500 metres around the source, depending on the size of the abstraction. Zone 2c applies for subsurface only activity.

- Zone 3 (Total Catchment Zone): Defined as the area around a source within which all groundwater recharge is presumed to be discharged at the source. In confined aquifers, the source catchment may be displaced some distance from the source. For heavily exploited aquifers, the final Source Catchment Protection Zone can be defined as the whole aquifer recharge area where the ratio of groundwater abstraction to aquifer recharge (average recharge multiplied by outcrop area) is >0.75. There is still the need to define individual source protection areas to assist operators in catchment management. Zone 3c applies for subsurface only activity.
- Zone 4 (Special Interest Zone): A fourth zone SPZ4 or 'Zone of Special Interest' was previously defined for some sources. SPZ4 usually represented a surface water catchment which drains into the aquifer feeding the groundwater supply (i.e. catchment draining to a disappearing stream). In the future this zone will be incorporated into one of the other zones, SPZ 1, 2 or 3, whichever is appropriate in the particular case, or become a safeguard zone.
- 14.3.5 Part of north Fareham from Wallington to Crockerhill is within a Source Protection Zone, which is the source of the Maindell public water supply abstraction. Zone 1 is centred on an area around Fort Wallington, just west of the M27 Junction 11 (Figure 14.1). Zones 2 and 3 surround this and extend northwards into open countryside, overlapping with the Welborne site.

14.4 Water Quality

- 14.4.1 In terms of the water quality of the main watercourses in the area, the 2009 South East River Basin Management Plan (Environment Agency, 2009a) highlighted the status and objectives of the Wallington River and River Meon. In 2009 the overall status of the part of the Wallington River within Fareham borough was "moderate". The river was not assessed as being of "good" overall status due to the presence of phosphates, the quantity and dynamics of the river's flow, and the biological status of the river in relation to the fish and invertebrates present. The River Basin Management Plan's objective was for the river to achieve "good" status by 2027, but its predictions were that the Wallington River would be unlikely to meet WFD targets by 2015, remaining in "moderate" condition. The status of the River Meon was more favourable, with a "good" overall status, suggesting that the river would meet WFD targets by 2015. In 2015, the Environment Agency published an update to the South East River Basin Management Plan. Specific data⁷⁹ were provided for the East Hampshire catchment including the ecological, chemical and overall water quality of watercourses and waterbodies in Fareham borough for Cycle 1 (2009) and Cycle 2 (2014, 2015 and later 2016); see Table 14.1.
- 14.4.2 Current data for the South East River Basin Management Plan reveals that overall compliance with the WFD in the East Hampshire catchment has not generally improved since 2009. Some rivers, such as the Meon and the Upper Wallington have actually deteriorated, but Titchfield Haven now meets Good status for all three categories. The issues preventing waters reaching good status are attributed primarily to physical modification of the watercourses (e.g. to allow for urban development and to help manage flood risk), as well as to pollution from urban areas (e.g. from domestic plumbing mistakes) and rural areas (e.g. from poor farming practices or septic tanks).

⁷⁹ Environment Agency: <u>Catchment Data Explorer</u>. Accessed online [23/1/16].



Waterbody Overall Status			Ecological Status			Chemical Status			
-	2009	2016	Objective	2009	2016	Objective	2009	2016	Objective
Alver	Bad	Bad	Good 2027	Bad	Bad	Good 2027	n/a	Good	Good 2015
Meon	Good	Moderate	Good 2027	Good	Moderate	Good 2027	Good	Good	Good 2015
Portsmouth Harbour	Mod. (2013)	Moderate	Poor 2015	Mod. (2013)	Moderate	Poor 2015	Fail (2013)	Good	Good 2015
Solent	Moderate	Moderate	Mod. 2015	Moderate	Moderate	Mod. 2015	Fail	Good	Good 2027
Titchfield Haven	Moderate	Good	Good 2015	Moderate	Good	Good 2015	n/a	Good	Good 2015
Wallington (below Southwick)	Moderate	Moderate	Good 2027	Moderate	Moderate	Good 2027	n/a	Good	Good 2015

 Table 14.1: Water quality status of waterbodies in Fareham (Source: Environment Agency, 2016)

14.4.3 The groundwater catchment of East Hampshire consists of the East Hants Chalk, the East Hants Lambeth Group, the South Hants Lambeth Group and the South East Hants Bracklesham Group. Of the three underlying Fareham borough, South Hants Lambeth Group is at good chemical and quantitative status (in 2014); however the East Hants Chalk has poor quantitative and chemical status due to rising trends of nitrates (primarily from agricultural practices), and the South East Hants Bracklesham Group is at poor groundwater chemical status due to low dissolved oxygen and ammonia in the River Alver (Environment Agency, 2014).

14.5 Flood Risk

- 14.5.1 In relation to flood risk in the area, the Strategic Flood Risk Assessment (SFRA; Eastern Solent Coastal Partnership, 2016) carried out for South Hampshire has assessed in detail the causes and potential for flooding. The updated online Planning Practice Guidance provides a Sequential Test to enable Local Planning Authorities to apply a risk-based approach to site allocations within their authority boundary. The test classifies land into one of four flood risk zones⁸⁰ based on the annual probability of flooding. These zones are as follows:
 - Zone 1 (Low Probability): This zone comprises land assessed as having a less than 1 in 1000 annual probability of river or sea flooding in any year (<0.1%);
 - Zone 2 (Medium Probability): This zone comprises land assessed as having between a 1 in 100 and 1 in 1000 annual probability of river flooding (1% – 0.1%) or between a 1 in 200 and 1 in 1000 annual probability of sea flooding (0.5% – 0.1%) in any year;
 - Zone 3a (High Probability): This zone comprises land assessed as having a 1 in 100 or greater annual probability of river flooding (>1%) or a 1 in 200 or greater annual probability of flooding from the sea (>0.5%) in any year; and
 - Zone 3b (The Functional Floodplain): This zone comprises land where water has to flow or be stored in times of flood. This is land assessed as having a 1 in 20 (5%) or greater annual probability of river flooding in any year or is designed to flood in an extreme (0.1%) flood, or at another probability to be agreed between the Local Planning Authority and the Environment Agency.
- 14.5.2 The location of flood risk zones in Fareham borough are presented on Figure 14.2 and Figure 14.3 which show that tidal and fluvial flood risk are largely limited to areas adjoining the River Hamble, Hook Lake, Brownwich Stream, Titchfield Haven/River Meon, Wallington River and Portsmouth Harbour⁸¹. Flooding from watercourses is not a significant constraint for most of the non-coastal regions of the borough. However, flood risk from surface water run-off has the potential to be an issue in some urban areas, particularly Fareham Town Centre and Heathfield, and some localised areas within Stubbington, Warsash, Sarisbury and Locks Heath.

⁸¹ Environment Agency (2016): *Flood Map for Planning (from Rivers and the Sea*). Accessed online [16/1/16] at: http://apps.environment-agency.gov.uk/wiyby/37837.aspx



⁸⁰ DCLG (2014): *Planning Practice Guidance: Flood Risk and Coastal Change Paragraph 065.* Reference ID: <u>7-065-20140306</u>. Accessed online [16/1/16].

June 2017

14.6 Coastal Defence

- 14.6.1 All coastal authorities' coastal defence works must comply with local Shoreline Management Plans. Fareham borough's geographical coastline is covered by the North Solent Shoreline Management Plan (SMP; NFDC, 2010). The Plan sets out the four generic Defra policy options available to each shoreline unit:
 - Hold The Line (HTL): Maintain or upgrade standard of protection provided by defences. This policy should cover those situations where work or operations are carried out in front of the existing defences (such as beach recharge, rebuilding the toe of a structure, building offshore breakwaters, etc.) to improve or maintain the standard of protection provided by the existing defence line. This policy also involves operations to the back of existing defences (such as building secondary floodwalls) where they form an essential part of maintaining the current coastal defence system.
 - Advance The Line (ATL): Construct new defences seaward of existing defences. Use of this policy should be limited to those policy units where significant land reclamation is considered.
 - Managed Realignment (MR): Allowing the shoreline to move backwards or forwards, with management to control or limit movement (such as reducing erosion or building new defences on the landward side of the original defences).
 - No Active Intervention (NAI): A decision not to invest in providing / maintaining defence.
- 14.6.2 Table 14.2 outlines the short (0-20 years), medium (20-50 years) and long term (50-100 years) policy choices for coastal defence in each of Fareham borough's shoreline units.

Shoreline Management Unit			0-20yrs	20-50yrs	50-100yrs
5A21	Farlington Marshes w	Cador Drive	HTL	HTL	HTL
5A22	Cador Drive	A27	HTL	HTL*	HTL*
5A23	A27	Fleetlands (MOD boundary)	HTL	HTL	HTL
5B02	Gilkicker Point	Meon Road, Titchfield Haven	HTL	HTL	HTL
5B03	Meon Road, Titchfield	Hook Park	NAI**	NAI**	NAI**
5C01	Hook Park	Warsash North	NAI	MR	HTL
5C02	Warsash North	Swanwick Shore Road	NAI	NAI	NAI
5C03	Swanwick Shore Road	Burlesdon Bridge	HTL	HTL	NAI
5C04	5C04 Bursledon Bridge to Botley & Curbridge to Satchell Marshes			NAI	NAI

Table 14.2: Coastal defence policies for Fareham Borough (Source: NFDC, 2010)

* Requirement for more detailed study for management of site to be determined following contaminated land investigations.

** Localised HTL for cross-Solent infrastructure.

14.6.3 There are two Coastal Flood and Erosion Risk Management Strategies that cover the Fareham coastline, the River Hamble to Portchester Strategy (currently being developed by the Eastern Solent Coastal Partnership) and the Portchester Castle to Emsworth Strategy (Environment Agency, 2009b). These Strategies aim to build detail on the work of the North Solent SMP in



order to "reduce the risk of coastal flooding and erosion to people, the developed and natural environment by encouraging the provision of technically, environmentally and economically sustainable coastal defence and protection measures."⁸²

- 14.6.4 The recommendations in the Portchester Castle to Emsworth Strategy are expected to have a lifetime cost of £113 million (excluding inflation), and the following benefits⁸³:
 - Reduced flood risk to 901 residential & 178 commercial properties for 2020, increasing to 4,257 residential and 433 commercial properties by 2110 across the whole Strategy area;
 - Reduced flood risk from typically a 5% annual exceedance probability (aep) (1 in 20yr event) to a 1.33% aep (1 in 75yr event), sustained for 100 years;
 - Improved flood risk and erosion protection to the M27, A3(M), and the South Coast Rail Link;
 - Improved flood risk protection for numerous heritage and recreation sites and features such as Portchester Castle; and
 - Maintenance of existing defences at Farlington Marshes, South Moor, Warblington and Conigar Point for the next 20 years, allowing time to develop the long-term management options for the sites and establish compensatory habitat as required.
- 14.6.5 The Coastal Flood and Erosion Risk Management Strategies also aim to identify Coastal Change Management Areas (CCMA) to inform Local Authority planning. Fareham Borough Council designated two CCMAs in its Local Plan Part 2: Development Sites and Policies, adopted in 2015; see Figure 14.4. The CCMA from Hook Spit to Workman's Lane was proposed as a result of likely permanent inundation due to overtopping of the existing seawall, following the establishment of a policy of no active intervention in the Shoreline Management Plan. The second, from Hook Park to Meon Shore (including Solent Breezes and Chilling Cliffs), was proposed as a result of erosion risk along a line of cliffs where again there is a policy of no active intervention. Policy DSP16 of the Local Plan Part 2 states that any proposals for new dwellings or conversions of buildings to residential use in the CCMAs will not be permitted, whilst proposals for any other form of development must demonstrate that they would not increase the risk to life or property.

14.7 Spatial Context

14.7.1 All parts of Fareham borough are affected by water. The River Hamble marks the western boundary of the Western Wards; the River Meon passes through the Titchfield Spatial Planning Area, also marking part of the boundaries of both Crofton and Fareham; whilst the Wallington River lies within the Fareham Spatial Planning Area, also marking the western boundary of Portchester. The latter river was classed as being of only "moderate" ecological status and unlikely to meet 2015 Water Framework Directive targets, whilst the River Meon deteriorated in

⁸³ Eastern Solent Coastal Partnership (undated): *Portchester Castle to Emsworth Strategy*. Accessed online [24/1/16] at: <u>http://www.escp.org.uk/portchester-castle-emsworth-strategy</u>



⁸² Eastern Solent Coastal Partnership (undated): River Hamble to Portchester Strategy: Aims and Objectives of the Strategy. Accessed online [24/1/16] at: <u>http://www.escp.org.uk/rhps/aims-and-objectives</u>

quality between 2009 and 2014 from "good" to "poor". Only the Western Wards still has water available for new consumptive licences for abstraction, whilst the borough's single groundwater Source Protection Zone is located in the Fareham Spatial Planning Area.

14.7.2 Tidal and fluvial flood risk is largely limited to areas immediately adjoining the watercourses and the coast. However, flood risk from surface water run-off is more of an issue in Fareham town centre and Heathfield, and some localised areas within Stubbington, Warsash, Sarisbury and Locks Heath. Unlike the coastline around Fareham, Portchester and Crofton, the coastal defence policies for much of the Titchfield and Western Wards Spatial Planning Areas from Meon Road, Titchfield Haven to Curbridge is No Active Intervention, resulting in two CCMAs.

14.8 Likely Evolution of the Baseline in the absence of the Local Plan Review

- 14.8.1 If the Local Plan Review is not adopted, it is assumed that relevant policies in the current Local Plan and National Planning Policy would apply. Baseline trends relevant to water that may continue under such a scenario include:
 - Population growth in the plan area and wider South Hampshire sub-region will increase demand for water placing increased pressure on water resources in Fareham and the wider area.
 - Housing demand could result in an increase in the amount of land being developed in areas at risk of flooding.
 - New development in the borough has the potential to increase diffuse water pollution through surface water run-off and via the release of contaminants into water courses/bodies from the re-use of previously developed land.
 - Water quality in the Meon River is unlikely to meet Water Framework Directive targets in the short term.

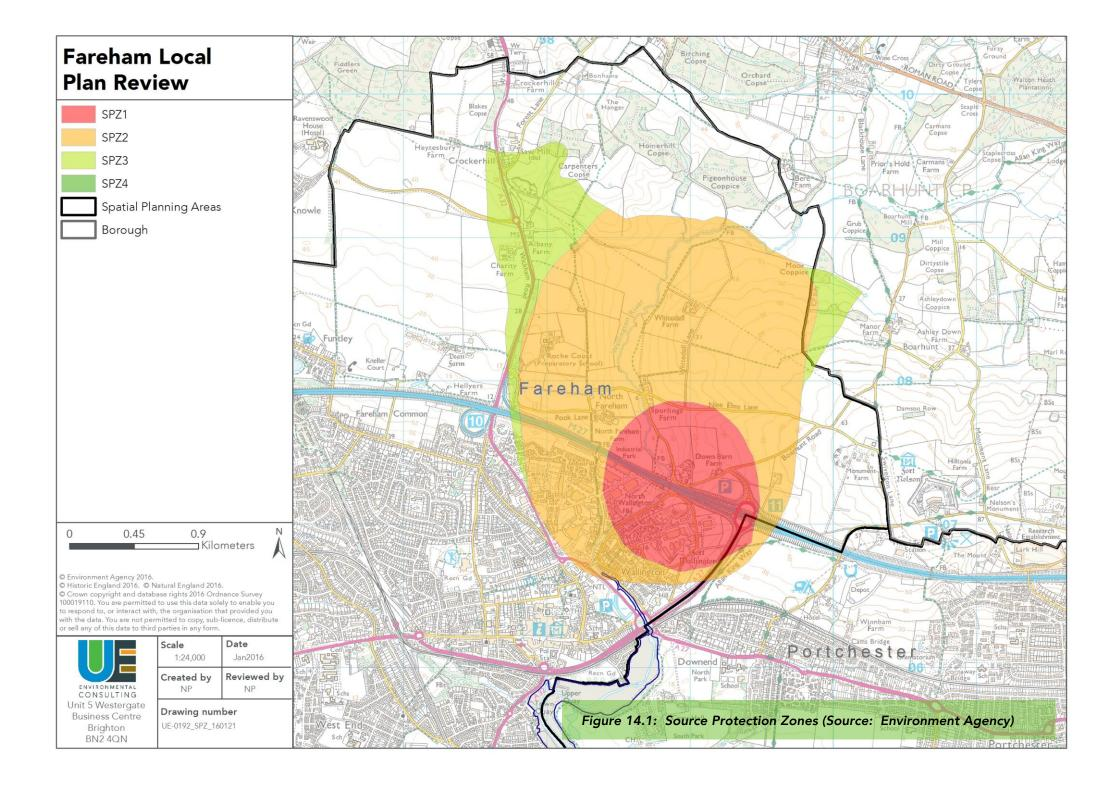
14.9 Key Issues

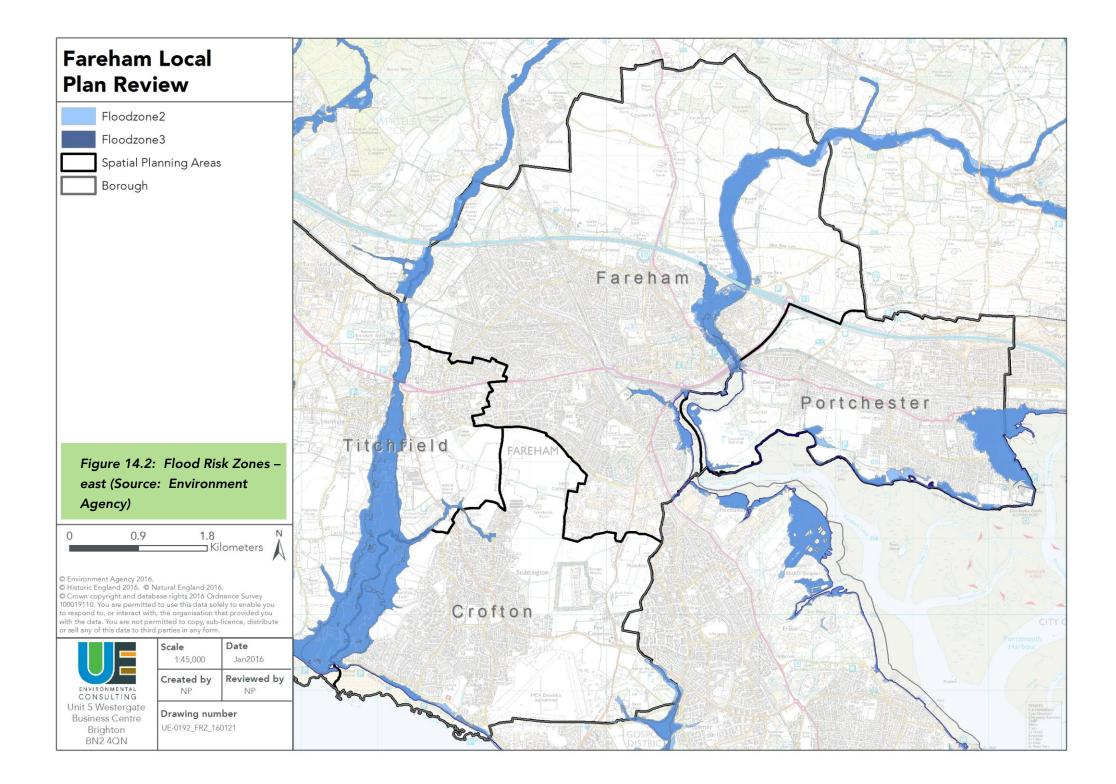
- 14.9.1 Key issues for water relevant to the Local Plan Review are:
 - Rates of water abstraction are currently over and above the capacity of water bodies in the area as illustrated by the East Hampshire ALS. New site allocations will require development to be delivered without requiring substantial new amounts of abstraction in the area.
 - Groundwater quality is a significant issue, especially as parts of the sub-region are dependent on groundwater for drinking water. The presence of the Source Protection Zones north of Fareham will require the close management of surface water runoff. Certain types of development activities and/or surface water management methods such as deep borehole soakaways should be avoided in SPZ1 in particular, due to the sensitive nature of the environment and the potential for environmental impacts.
 - Whilst most of the borough is not within areas at significant risk of flooding, downstream flood risk (including in settlements such as North Wallington and Titchfield), and issues

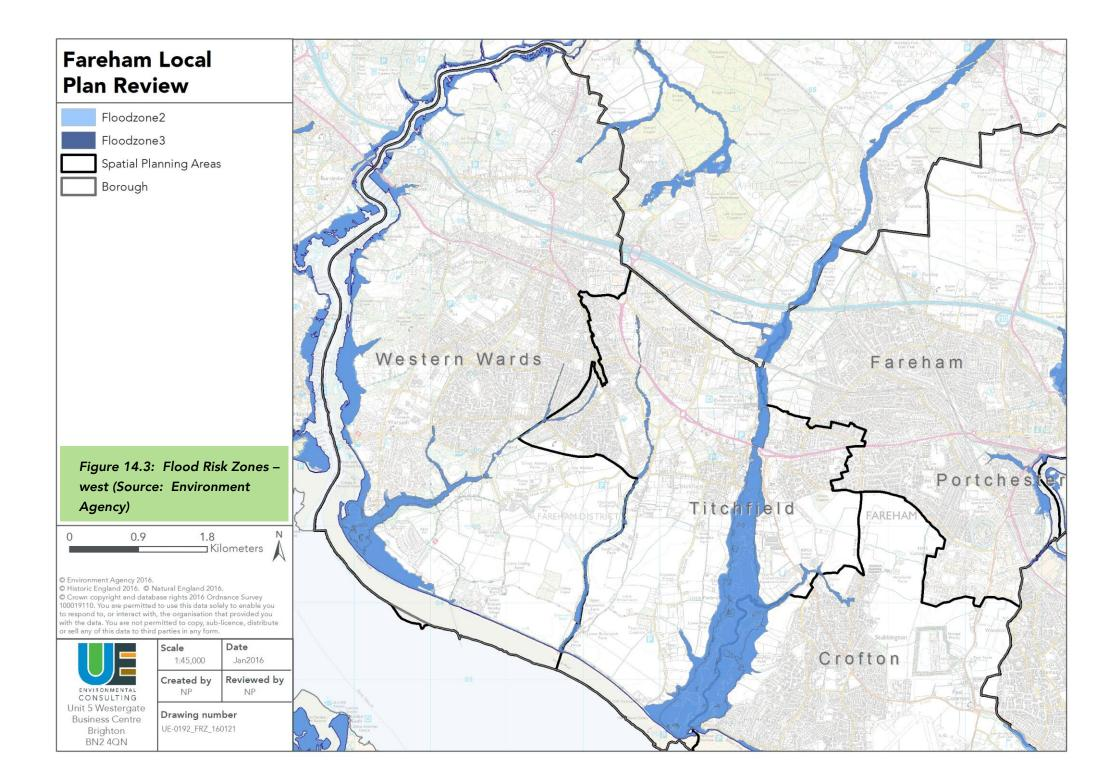


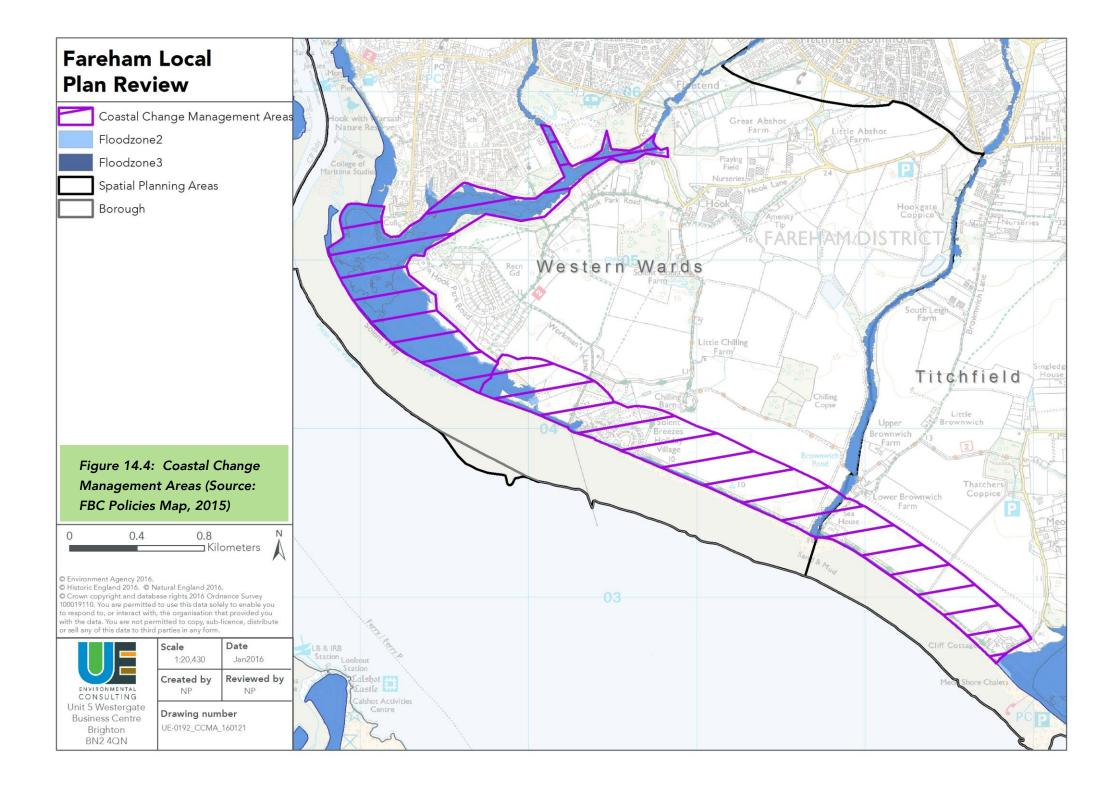
related to surface water run-off and sewerage flooding will need to be considered and managed through site allocations.

- Ecological water quality in two of the borough's waterbodies (Alver and Meon) was "bad" or "poor" in 2014, while chemical water quality objectives were being failed in the Wallington River, Portsmouth Harbour and the Solent.
- Developments and their associated infrastructure should seek to avoid: negative impacts on waterbodies such that they prevent achievement of 'good' status (comprising good chemical status and good ecological status or, in the case of Highly Modified Waterbodies, do not prevent their achievement of good potential); causing a deterioration in status; and preventing the achievement of Protected Area objectives for the European Protected Sites incorporating or depending upon those waterbodies.
- The water quality of the borough's water bodies including the Hamble Estuary (part of Southampton water) to west, Portsmouth Harbour in the east, and main rivers Meon and Wallington require protection and improvement to support the biodiversity interests for these habitats. New development should avoid impacting on the quality of the water environment within the borough.
- Waste water will need to be effectively managed through the development of the borough. Current capacity and infrastructure is insufficient for additional site allocations.
- Unlike the coastline around Fareham, Portchester and Crofton, the coastal defence policies for much of the Titchfield and Western Wards Spatial Planning Areas from Meon Road, Titchfield Haven to Curbridge is No Active Intervention, resulting in two CCMAs.
- Waste water will need to be effectively managed through development and infrastructure planning. Current sewerage conveyance capacity and treatment infrastructure are insufficient to meet the needs of planned development at Welborne.









This page is intentionally blank.

Appendix E: Sustainability Appraisal Framework



			SEA Framework	
	Sustainability Appr	aisal /	Strategic Environmental Assessment of the Fareham Local Plan Review	
#	SEA Objective	Indicat	or / Decision making criteria: - Will the option/proposal help to	Receptors
1	To provide good quality and sustainable housing for all	Q1a	Deliver affordable housing to meet local needs	Housing; Population and quality of life
		Q1b	Provide a mix of dwelling sizes and types to support the local housing market	
		Q1c	Meet the needs of specific groups (e.g. the elderly, disabled, young, families)	
		Q1d	Provide housing that is designed and constructed sustainably	
		Q1e	Provide housing that is adaptable to meet changing family needs and the changing climate	
2	To conserve and enhance built and cultural heritage	Q2a	Assess, record and preserve archaeological features and remains, including the Protected Wreck of the Grace Dieu	Landscape; Historic environment
		Q2b	Conserve and enhance the special interest, fabric and setting of buildings and structures of architectural or historic interest and other cultural heritage assets	
		Q2c	Conserve and enhance the special interest, character and appearance of conservation areas and historic (including designed) landscapes	
		Q2d	Support access to, interpretation and understanding of the historic environment	
3	To conserve and enhance the character of the landscape	Q3a	Minimise adverse impacts on the landscape including gaps between settlements	Landscape; Historic environment; Green infrastructure and
		Q3b	Protect and enhance the setting of, and views to and from important landscape features including Portsdown Hill, the South Downs National Park and the coast	ecosystems services
		Q3c	Protect and enhance the setting of important townscapes	

			SEA Framework	
	Sustainability Appr	aisal /	Strategic Environmental Assessment of the Fareham Local Plan Review	
#		Indicat	or / Decision making criteria: - Will the option/proposal help to	Receptors
	4 To promote accessibility and encourage travel by sustainable means	Q4a Q4b	Actively encourage 'smarter choices' including public transport, walking and cycling Provide appropriate travel choices for all residents including the needs of specific groups (e.g. the elderly, disabled, young, families)	Accessibility and transportation; Population and quality of life; Air quality; Climate change; Green infrastructure and ecosystems
		Q4c	Promote mixed use development with good accessibility to local services that will limit the need to travel	services
	5 To minimise carbon emissions and promote adaptation to climate change	Q5a	Reduce energy consumption from non-renewable resources	Air quality; Climate change; Material assets; Green
		Q5b	Generate energy from low or zero carbon sources	infrastructure and ecosystems services
		Q5c	Minimise carbon and other greenhouse gas emissions	
		Q5d	Sustainably manage water run-off, ensure that the risk of flooding is not increased (either on site or downstream) and where possible reduce flood risk	
		Q5e	Support adaptation to climate change	
	6 To minimise air, water, light and noise pollution	Q6a	Maintain and where possible improve air quality	Air quality; Population and quality of life; Water; Green infrastructure
		Q6b	Protect groundwater, especially in the most sensitive areas (i.e. source protection zones)	and ecosystems services
		Q6c Q6d	Maintain and where possible improve water quality, and assist in achieving Water Framework Directive objectives (Good Status, No Deterioration and Protected Area Objectives) Limit contributions to noise and light pollution and reduce exposure to existing sources of pollution	

SEA Objective		Strategic Environmental Assessment of the Fareham Local Plan Review tor / Decision making criteria: - Will the option/proposal help to	Receptors
To conserve and enhance biodiversity	Q7a	Protect and enhance internationally, nationally and locally designated habitats	Biodiversity and geodiversit Green infrastructure and ecosystems services
	Q7b	Protect and enhance priority habitats, and the habitat of priority species	
	Q7c	Achieve a net gain in biodiversity	
	Q7d	Enhance biodiversity through the restoration and creation of well-connected multifunctional green infrastructure	
	Q7e	Contribute to the achievement of Accessible Natural Greenspace Standards: - 2ha ANG within 300m; 20ha ANG within 2km; 100ha ANG within 5km; 500ha ANG within 10km; at least 1ha of LNR per 1,000 population	
To conserve and manage natural resources (water, land, minerals, agricultural land, materials)	Q8a Q8b	Minimise water consumption and support sustainable levels of water abstraction Use land efficiently and minimise the loss of best and most versatile agricultural land	Material assets; Soil; Water; infrastructure and ecosysten services
	Q80 Q8c	Encourage recycling of household waste	
	200		
	Q8d	Encourage recycling of materials and minimise consumption of resources during construction	
To strengthen the local economy and provide accessible jobs available to residents of the	Q9a	Provide accessible jobs	Population and quality of life Economic factors; Green
borough	Q9b	Provide a range of jobs and premises	infrastructure and ecosysten services
	Q9c	Facilitate skills enhancement	
	Q9d	Contribute to a low carbon economy	

			SEA Framework	
	Sustainability Appra	aisal /	Strategic Environmental Assessment of the Fareham Local Plan Review	
#	SEA Objective	Indicat	or / Decision making criteria: - Will the option/proposal help to	Receptors
10	To enhance the vitality and viability of centres and respect the settlement hierarchy		Support the vitality and viability of nearby existing and proposed centres	Population and quality of life; Economic factors; Green infrastructure and ecosystems services
			Respect, maintain and strengthen local distinctiveness and sense of place, and promote high quality urban design	
11	To create a healthy and safe community		Provide accessible and appropriate healthcare services and facilities for all residents Provide an appropriate range of formal and informal sports and recreation facilities that	Health; Population and quality of life; Green infrastructure and ecosystems services
			are accessible to all	
		Q11c	Minimise opportunities for criminal and anti-social behaviour and the fear of crime	
		Q11d	Provide opportunities to gain access to locally-produced fresh food	
		Q11e	Provide suitable education services for all who require it	
		Q11f	Provide a range of cultural, leisure and community facilities that are accessible by all	

Appendix F: High Level Assessment – Long List of Developable Sites



	Fareham Local Plan Review					SEA	Obje	ctive				
10	Site Allocation Options	SA1	SA2	SA3	SA4	SA5	SA6	SA7	SA8	SA9	SA10	SA11
1D 12	Name Land at Posbrook Lane (Titchfield Allotments)		0					0		0	0	
		++			+	++	++	0	-			++
20	Land at Standard Way, Wallington	0	0	+	-	+/-	+/-	-		+	0	0
27	Land at Military Road	++	+/-	+	+	++	+/-	+/-	-	0	0	+
40	Bus Depot, Gosport Road	++	0	0	+/-	+	++	-	++	0	0	+
58	East of Raley Road	++	0	0	+	++	++	0	++	0	0	++
85	Lysses Court, Fareham	++	+/-	0	++	++	++	+/-	++	0	+	++
86	1-2 The Avenue	++	0	0	++	++	++	0	++	0	0	++
87	280-282 (UTP) West Street, Fareham	++	0	0	++	++	++	+/-	++	0	+	-
145	Brook Lane & Land R/O 63-77 Bridge Rd	++	0	0	++	++	++	0	++	0	0	++
152	Western Road	++	0	0	++	++	++	+/-	++	0	+	+
154	Land adjacent to Maytree Road	++	0	0	++	++	++	+/-	++	0	+	+
161	High Walls, Fareham	++	+/-	0	++	++	++	+/-	++	0	+	++
195	119 - 143 West St. (East) & land to rear	++	0	0	++	++	++	+/-	++	0	+	++
196	145-161 West St. (Central) & land to rear	++	0	0	++	++	++	+/-	++	0	+	+
198	Civic Quarter, Fareham	++	+/-	0	++	++	++	+/-	++	0	+	+/-
203	3 - 33 West Street	++	0	0	++	+/-	++	+/-	++	0	0	+
207	South of Romsey Avenue	++	0	+	+	++	++	+/-	-	0	0	++
211	Fareham Railway Station (East)	++	0	0	++	++	++	+/-	+/-	0	+	+
212	Station West (Fareham Railway Station)	++	0	0	++	++	++	0	+/-	0	+	+
324	Land at North Wallington and Standard Way	++	0	+	+	++	-	-		0	0	-
1005	Land adjacent to 75 Holly Hill Lane, Sarisbury	+	0	-	+	++	++	-	+/-	0	0	+

	Fareham Local Plan Review					SEA	Obje	ctive				
	Site Allocation Options	SA1	SA2	SA3	SA4	SA5	SA6	SA7	SA8	SA9	SA10	SA11
1007	Land at Heath Road	++	0	0	++	++	++	+/-	++	0	0	++
1056	The Hampshire Rose, Highlands Road	+	0	0	++	++	++	0	++	0	0	++
1057	Citroën Garage, Wickham Road	+	0	0	+/-	+	+	+/-	+/-	0	0	+
1058	Former Community Facilities, Wynton Way	+	0	0	++	++	++	0	++	0	0	+
1068	Land at Fleet End Road, Warsash	+	0	0	+/-	+	+/-	0	++	0	0	+/-
1070	East of Church Road, Warsash	++	0	0	++	++	++	-	+	0	0	++
1072	Land at Hunts Pond Road, Titchfield Common	++	0	+/-	I		++	0	+	0	0	++
1075	33 Lodge Road, Locks Heath	+	0	0	++	++	++	0	++	0	0	++
1076	Land between 335-357 Gosport Road, Fareham	+	0	0	-	+/-	++	+/-	++	0	0	+
1078	Land at Stubbington Lane, Stubbington	+	0	0	-	+/-	++	+/-	++	0	0	++
1083	Rear of 160a - 174 West Street, Fareham	+	0	0	++	++	++	+/-	++	0	+	+
1092	86 - 90 Gudge Heath Lane, Fareham	++	0	0	+	++	++	0	++	0	0	+
1141	118 Bridge Road, Sarisbury	+	0	0	++	++	++	0	+/-	0	0	++
1144	Newpark Garage, Station Road, Park Gate	++	0	0	++	++	++	0	++	0	0	+
1172	Crofton House Site, Titchfield	+	0		-	+/-	++	-	+/-	0	0	-
1176	St Columba Site, Hillson Drive, Fareham	+	0	0	++	++	++	0	++	0	0	+
1249	East of Lower Duncan Road, Park Gate	++	0	0	++	++	++	0	++	0	0	++
1259	Hope Lodge, Fareham Park Road, Fareham	+	0		++	++	+/-	0	+	0	0	+
1263	Land North of Greenaway Lane	++	0	+	+/-	+	++	+/-	+/-	0	0	+
1286	Russell Place, Fareham	++	0	0	++	++	++	+/-	++	0	+	+
1294	45-47 West Street, Fareham	+	+/-	0	++	++	++	+/-	++	0	+	+

	Fareham Local Plan Review					SEA	Obje	ctive				
	Site Allocation Options	SA1	SA2	SA3	SA4	SA5	SA6	SA7	SA8	SA9	SA10	SA11
1309	142 - 144 West Street, Fareham	+	0	0	++	++	++	+/-	++	0	+	+
1318	175 Gordon Road, Fareham	+	0	0	++	++	++	+/-	+/-	0	+	+
1325	Crofton Conservatories, West Street, Fareham	++	0	0	++	++	++	+/-	++	0	+	+
1335	Land at Addison Road	+	0	-	++	++	++	0	+/-	0	0	+
1341	Land south of Oakcroft Lane, Stubbington	++	0	-	+/-	+/-	++	+/-	+/-	0	0	+/-
1352	Land at Pinks Hill, Wallington (north-west part) (sites 1352 and 3013 together form site 1998)	++	+/-	+	+/-	+	+/-	+/-		0	0	-
1356	187 Botley Road - Site A Proposal	+	0	-	-	+/-	++	+/-	+/-	0	0	+
1360	Land at Beacon Bottom	++	0	-	+	++	++	0	+/-	0	0	++
1365	Land opposite Fort Wallington Industrial Estate, Military Road, Wallington	0	0	+	-	+/-	+/-	+/-		+	0	0
1381	Croft House, Fareham	++	0	0	++	++	++	0	++	0	0	+
1382	Land at Brook Lane	++	0	+	+	++	++	+/-	+/-	0	0	-
1388	Land at Junction of Newgate Lane	++	+/-	-	-	+/-	++	0	-	0	0	+
1394	Land at Sea Lane, Stubbington	+	+/-	0	-	+/-	++	+/-	++	0	0	+
1413	Telephone Exchange, Fareham	++	0	0	++	++	++	+/-	++	0	+	+
1424	Land at Corner of Trinity Street and Osborn Road, Fareham	++	+/-	0	++	++	++	+/-	++	0	+	+
1425	Market Quay Car Park, Fareham	++	+/-	0	++	++	+	+/-	++	0	+	++
1953	Nook Caravan Park (Northern Portion), Laurel Close, Locks Heath	+	0	0	++	++	++	0	++	0	0	++
1999	Walled Garden, Cams Hall	0	+/-		-	+/-	++	+/-	-	+	0	0
2001	Midpoint 27, Cartwright Drive	0	+/-	0	+/-	+	++	+/-	-	+	0	0
2826	Lysses Car Park, Fareham	++	+/-	0	++	+/-	+	+/-	+	0	+	++
2849	Land East of Brook Lane	++	0	+	+/-	+	++	+/-	+/-	0	0	-

	Fareham Local Plan Review					SEA	Obje	ctive				
	Site Allocation Options	SA1	SA2	SA3	SA4	SA5	SA6	SA7	SA8	SA9	SA10	SA11
2850	Solent 2, Solent Business Park, Whiteley	0	0	+	++	++	++	-	+/-	++	0	0
2851	The Genesis Centre, Locks Heath Centre	++	0	0	++	++	++	+/-	++	0	0	++
2853	Land R/O Red Lion Hotel and Bath Lane, Fareham	++	+/-	0	+	++	++	+/-	+	0	+	+
2890	Egmont Nursery, Warsash	++	0	+	-	+/-	++	+/-	+/-	0	0	+
2932	280-282 (UTP), 286 (Church) & 288 (Bruttons Solicitors) West Street, Fareham	++	0	0	++	++	++	+/-	++	0	+	+
2933	29 Osborn Road, Fareham	++	+/-	0	++	++	++	+/-	++	0	+	+
2935	Masonic Lodge, Queens Road, Fareham	++	0	0	++	++	++	+/-	++	0	+	+
2936	9 Queen's Road, Fareham	++	0	0	++	++	++	+/-	++	0	+	+
2942	Wykham House School, Fareham	++	-	0	++	++	++	+/-	++	0	+	+
2943	Ashcroft Arts Centre, Fareham	+	+/-	0	++	++	++	+/-	++	0	0	+
2956	Delme Court, Fareham	++	0	0	++	++	++	+/-	++	0	+	+
2976	237 Segensworth Road	++	0	-	+/-	+	++	0	+/-	0	0	+
2993	Little Park Farm, Segensworth North West	0	0	0	+	++	++	0	+	++	0	0
3000	Land at 60 Swanwick Lane	++	0	-	-	+/-	++	+/-	+/-	0	0	+
3001	Land at Rookery Farm, Botley Road	0	0	+	+	++	++	+/-	-	++	0	0
3002	Land East of Newgate Lane South (A), Fareham	++	0		-	+/-	++	0	-	0	0	-
3005	Land south of Greenaway Lane	++	0	+	+	++	++	+/-	+/-	0	0	-
3006	Land at Havelock and Newtown Roads, Warsash	++	0	0	++	++	++	+/-	++	0	0	+
3009	Land West of Downend Road, Portchester	++	+/-	-	++	++		+/-		0	0	++
3010	Land at Southampton Road, Titchfield	++	0		++	++	++	0	+/-	0	0	++
3011	Land at Down Barn Farm, Boarhunt Road	0	-	-	-	+/-	+/-	0		++	0	0

	Fareham Local Plan Review					SEA	Obje	ctive				
	Site Allocation Options	SA1	SA2	SA3	SA4	SA5	SA6	SA7	SA8	SA9	SA10	SA11
3013	Land at Pinks Hill (south-east part) (sites 1352 and 3013 together form site 1998)	++	+/-	+	+	++	+/-	+/-		0	0	+
3014	Land at Cranleigh Road	++	0	+	+	++	++	+/-	+/-	0	0	++
3017	Land adj Swanwick Lane, Swanwick	++	0	-	-	+/-	++	+/-	+/-	0	0	+
3018	Land east of Bye Road, Swanwick	+	0	-	-	+/-	++	+/-	+	0	0	+
3019	Land East of Brook Lane, Warsash	++	0	+	++	++	++	+/-	+/-	0	0	++
3020	Robann Park, Southampton Road, Fareham	++	0	-	+/-	+	++	0	+/-	0	0	++
3022	Land West of Newgate Lane, Stubbington	+	0			+/-	++	0	-	0	0	-
3023	Land west of 69 Botley Road	++	0	-	+	++	++	+/-	+/-	0	0	+
3026	Eyersdown Farm, Burridge	++	0	+	+/-	+	++		+/-	0	0	
3027	21 Burridge Road, Burridge	++	0	-	+/-	+	++	+/-	+/-	0	0	+
3028	Copps Field, East of Newgate Lane, Fareham	++	0		+/-	+	++	+/-	+/-	0	0	+
3030	Winnham Farm, East of Downend Road	++	+/-	-	+	++	-	+/-	-	0	0	++
3032	Moraunt Drive, Portchester	++	0		+/-	+	++	+/-	++	0	0	-
3034	Land rear of Waste Transfer Station, Military Road, Wallington	0	0	+	-	+/-	+/-	+/-		+	0	0
3036	Land west of Sovereign Crescent, Titchfield Common	++	0		+/-	+	+/-	-	+/-	0	0	++
3037	Land West of Old Street, Stubbington	+	0		+	++	++	+/-	+/-	0	0	++
3040	Land west of Northfield Park	++	0	0	-	+/-	++	0	+/-	0	0	++
3044	Land to the East of Southampton Road, Titchfield	++	0	-	+/-	+	++	0	+/-	0	0	++
3046	Land adjacent to 79 Greenaway Lane	++	0	+	+	++	++	+/-	+/-	0	0	+
3049	Land at 14 Beacon Bottom	+	0	-	+	++	++	0	++	0	0	+
3050	Land at Brook Avenue	++	0	+	+/-	+	++	+/-	+/-	0	0	+

	Fareham Local Plan Review					SEA	Obje	ctive				
	Site Allocation Options	SA1	SA2	SA3	SA4	SA5	SA6	SA7	SA8	SA9	SA10	SA11
3051	Land at Hunts Pond Road, Titchfield	++	0	-	+	++	++	0	+/-	0	0	++
3052	Land to the East of Furze Court, Wickham Road	++	0		-	+/-	-	0		0	0	-
3054	Land at Segensworth West, Telford Way, Fareham	0	0	0	+	++	++	+/-	+/-	++	0	0
3056	Land South of Greenaway Lane Warsash	++	0	+	+	++	++	+/-	+/-	0	0	++
3057	Land east of Newgate Lane, Fareham	++	0		+/-	+	++	+/-	+/-	0	0	+
3058	Land east of St Margarets Lane, Titchfield	++	0		+	++	++	+/-	+/-	0	0	+
3060	Land west of St Margaret's Lane, Titchfield	++	0	-	+	++	++	0	+/-	0	0	++
3063	Trinity Street Car Park, Fareham	++	0	0	++	++	++	+/-	++	0	+	+
3064	320 Southampton Road, Titchfield	++	0		++	++	++	0	+/-	0	0	++
3067	119 West Street and Land to Rear, Fareham	++	0	0	++	++	++	+/-	++	0	+	+
3068	130-144 West Street and Land to Rear of 7-17 King's Road, Fareham	++	0	0	++	++	++	+/-	++	0	+	+
3070	Magistrates Court, Trinity Street, Fareham	++	0	0	++	++	++	+/-	++	0	+	+
3071	194-206 West Street and Crescent Road, Fareham	++	0	0	++	++	++	+/-	++	0	+	+
3073	Land at Addison Road	++	0	-	+	++	++	0	+/-	0	0	-
3076	Danes Road Grazing Land, Portchester	++	0	-	+/-	+	+/-	0	+/-	0	0	+
3085	Land at New Road, Warsash (north)	+	0	+/-		+/-	++		++	0	0	+/-
3088	Warsash Maritime Academy	++	+/-		+/-		++	-	+/-	0	0	+
3096	Land east of Bye Road, Swanwick	++	0	+/-	-	+/-	++	-	+/-	0	0	+
3101	Land at 237 Segensworth Road	++	0	-	+/-	+	++	0	+/-	0	0	++
3103	Land at Rookery Avenue / 112 Botley Road	+	0	+	+	++	+/-	0	+/-	0	0	+
3104	East of Lower Duncan Road / 4-14 Botley Road, Park Gate	++	0	0	++	++	++	0	++	0	0	++

	Fareham Local Plan Review					SEA	Obje	ctive				
	Site Allocation Options	SA1	SA2	SA3	SA4	SA5	SA6	SA7	SA8	SA9	SA10	SA11
3105	Land North of Funtley Road	++	0		-	+/-	++	0	+/-	0	0	+
3106	Land adj to 316 Botley Road, Burridge	++	0	+	+/-	+	++	+/-	+/-	0	0	+
3107	Land at Rookery Farm - Residential Area East	++	0	+	+	++	++	0	+/-	0	0	++
3109	Land off Sopwith Way, Swanwick	++	0	-	-	+/-	++	+/-	+/-	0	0	+
3110	Land south of Holly Hill Lane, Sarisbury	++	0	-	+	++	++	+/-	+/-	0	0	++
3112	16-20 The Avenue, Fareham	++	0	0	++	++	++	0	++	0	0	+
3113	Daedalus East (Faraday) - Extended	0	+/-	+/-	-	+/-	++	+/-	+/-	++	0	0
3114	Daedalus West (Swordfish) - Extended	0	+/-	0	+	++	++	+/-	++	++	0	+
3115	28 Queens Road, Fareham	+	0	0	++	++	++	+/-	++	0	+	+
3116	Cherry Tree Industrial Park, Burridge	++	0	+	+/-	+	++	+/-	+/-	0	0	+
3117	Land at Rookery Farm, Botley Road, Swanwick	++	0	+	+	++	+/-	+/-	-	0	0	++
3118	Land at Hope Lodge, Fareham	++	0		++	++	+/-	+/-	+/-	0	0	+
3119	Wicor Farm, Cranleigh Road, Portchester	++	0		-	+/-	+/-	-	+/-	0	0	+
3120	The Grange, Oakcroft Lane, Stubbington	++	+/-	-	-	-	++	+/-	+/-	0	0	+/-
3121	Land South of Funtley Road, Fareham	++	0		-	+/-	++	-	+/-	0	0	+/-
3122	Land to rear of 108-118 Brook Lane, Warsash	++	+/-	+	+/-	+	++	+/-	+/-	0	0	-
3123	177-181 Botley Road, Burridge	+	+/-	-	+/-	+	++	+/-	+/-	0	0	+
3124	70 Trinity Street, Fareham	+	+/-	0	++	++	++	+/-	++	0	+	+
3125	Land at Segensworth Roundabout	+	0	-	+/-	+	++	0	+/-	0	0	+
3129	Land West of Newgate Lane South, Stubbington	++	0		-	+/-	++	0	-	0	0	-
3130	Land East of Downend Road, Portchester (North of Winnham Farm)	++	+/-	-	+/-	+	-	+/-	-	0	0	++
		SA1	SA2	SA3	SA4	SA5	SA6	SA7	SA8	SA9	SA10	SA11

		Fareham Local Plan Review					SFA	Obje	ctive				
		Site Allocation Options	C 4 1	640	640	644			r	640	640	CA10	CA11
	1		SA1	SA2	SA3	SA4	SA5	SA6	SA7	SA8	SA9	SA10	SA11
		Key to the High Level Assessment Matrix											
	++	Likely strong positive effect											
	+	Likely positive effect											
	0	Neutral/no effect											
	-	Likely adverse effect											
		Likely strong adverse effect											
	+/-	Uncertain/mixed effects											
		bjectives											
1		vide good quality and sustainable housing for all											
2		serve and enhance built and cultural heritage											
3		serve and enhance the character of the landscape											
4		note accessibility and encourage travel by sustainable means											
5		mise carbon emissions and promote adaptation to climate change											
6		mise air, water, light and noise pollution											
7		serve and enhance biodiversity											
8		serve and manage natural resources (water, land, minerals, agricultural land, materials)											
9		ngthen the local economy and provide accessible jobs available to residents of the borough											
10		ance the vitality and viability of centres and respect the settlement hierarchy											
11	To creat	te a healthy and safe community											

Appendix G: Rationale for Site Selection or Rejection



Fareham Local Plan Review						
		Site Selection/Rejection				
ID	Name	Reasons for selection or rejection				
12	Land at Posbrook Lane (Titchfield Allotments)	Rejected - site not available and landscape sensitivities				
20	Land at Standard Way, Wallington	Selected (for employment) - low landscape sensitivity and suitable highways acccess.				
27	Land at Military Road	Selected - low landscape sensitivity and good accessibility				
31	Land West of Old Street, Hill Head	Rejected - high landscape and ecologicial sensitivities				
40	Bus Depot, Gosport Road	Rejected - suitable site, but not available				
58	East of Raley Road	Selected - suitable and accessible site in urban area				
85	Lysses Court, Fareham	Rejected - suitable site, but not available				
86	1-2 The Avenue	Rejected - suitable site, but not available				
87	280-282 (UTP) West Street, Fareham	Selected - in urban area with good accessibility				
145	Brook Lane & Land R/O 63-77 Bridge Rd	Rejected - suitable site, but not available (multiple landownerships)				
152	Western Road	Rejected - site falls below the study threshold				
154	Land adjacent to Maytree Road	Rejected - site has subsequently been split into two sites 2956 Delme Court and 1325 Crofton Conservatories				
161	High Walls, Fareham	Rejected - suitable site, but not available (multiple landownerships)				
195	119 - 143 West St. (East) & land to rear	Rejected - site has development consent on its frontage. The principle of development is supported subject to relevant local and national planning policy for the rest of the site. Currently there are limited opportunities for the development to come forward comprehensively for the remainder of the site				
196	145-161 West St. (Central) & land to rear	Rejected - site has development consent along its frontage. The principle of development is supported subject to relevant local and national planning policy for the rest of the site. Currently there are limited opportunities for the development to come forward comprehensively for the remainder of the site				
198	Civic Quarter, Fareham	Selected - highly accessible town centre location				
203	3 - 33 West Street	Rejected - suitable site, but not available (multiple landownerships)				
207	South of Romsey Avenue	Selected - low landscape sensitivity and good accessibility				
211	Fareham Railway Station (East)	Selected - high accessible town centre location, next to transport hub				

	Fareham I	Local Plan Review
	Rationale for S	ite Selection/Rejection
ID	Name	Reasons for selection or rejection
212	Station West (Fareham Railway Station)	Selected - high accessible town centre location, next to transport hub
324	Land at North Wallington and Standard Way	Selected - low landscape sensitivity and good accessibility
1005	Land adjacent to 75 Holly Hill Lane, Sarisbury	Rejected - moderate to high quality habitat/ecological interest in woodland areas
1007	Land at Heath Road	Selected - suitable and accessible site in urban area
1016	62-74 Warsash Road	Rejected - suitable site, but not available (multiple landownerships)
1024	41-57 Portchester Road	Rejected - suitable site, but not available (multiple landownerships)
1040	Land East of Burnt House Lane, Stubbington	Rejected - sensitive landscape and intrusion into strategic gap
1051	246-254 White Hart Lane	Rejected - suitable site, but not available (multiple landownerships)
1052	54-60 Southampton Road	Rejected - suitable site, but not available (multiple landownerships)
1053	75-77 Southampton Road	Rejected - suitable site, but not available (multiple landownerships)
1056	The Hampshire Rose, Highlands Road	Selected - suitable and accessible site in urban area
1057	Citroën Garage, Wickham Road	Rejected - suitable site, but not available
1058	Former Community Facilities, Wynton Way	Selected - suitable and accessible site in urban area
1066	34-36 Portchester Road, Portchester	Rejected - suitable site, but not available (multiple landownerships)
1068	Land at Fleet End Road, Warsash	Rejected - suitable and accessible site in urban area, but currently no vehicular access solution
1070	East of Church Road, Warsash	Rejected - suitable and accessible site in urban area, but viability concerns
1072	Land at Hunts Pond Road, Titchfield Common	Selected - in urban area, represents completion of existing wider site
1075	33 Lodge Road, Locks Heath	Rejected - suitable and accessible site in urban area, but viability concerns
1076	Land between 335-357 Gosport Road, Fareham	Selected - suitable and accessible site in urban area
1078	Land at Stubbington Lane, Stubbington	Selected - suitable and accessible site in urban area
1083	Rear of 160a - 174 West Street, Fareham	Rejected - site is not currently available. However, the principle of development for the site is supported subject to relevant local and national planning policy

	Fareham I	Local Plan Review
		ite Selection/Rejection
ID	Name	Reasons for selection or rejection
1092	86 - 90 Gudge Heath Lane, Fareham	Rejected - suitable site, but not available (multiple landownerships)
1096	6 - 8 Ranvilles Lane, Fareham	Rejected - suitable site, but not available (multiple landownerships)
1141	118 Bridge Road, Sarisbury	Rejected - suitable site, but not available
1144	Newpark Garage, Station Road, Park Gate	Rejected - site already has development consent and is under construction
1172	Crofton House Site, Titchfield	Rejected - site is isolated from the urban area
1176	St Columba Site, Hillson Drive, Fareham	Rejected - suitable site, but not available
1215	Seaeye House & adj. properties, Lower Quay Road, Fareham	Rejected - suitable site, but not available (multiple landownerships)
1227	42-46 Ranvilles Lane, Fareham	Rejected - suitable site, but not available (multiple landownerships)
1236	88-102 Southampton Road, Titchfield Common	Rejected - suitable site, but not available (multiple landownerships)
1249	East of Lower Duncan Road, Park Gate	Rejected - suitable site, but not available (multiple landownerships)
1259	Hope Lodge, Fareham Park Road, Fareham	Rejected - suitable site with planning permission, but looking incorporate within a wider development site
1263	Land North of Greenaway Lane	Selected - accessible site with low landscape sensitivity - forms part of wider development site.
1286	Russell Place, Fareham	Rejected - suitable site, but not available (multiple landownerships)
1294	45-47 West Street, Fareham	Rejected - site is not currently available. However, the principle of development for the site is supported in accordance with Local Plan Policies
1302	Land to R/O 2 Botley Road, Park Gate	Rejected - suitable and accessible site, but not available and too small
1309	142 - 144 West Street, Fareham	Rejected - site is not currently available. However, the principle of development for the site is supported in accordance with Local Plan Policies
1317	Land to the R/O 47-61 Osborne Road, Warsash	Rejected - suitable site, but not available (multiple landownerships)
1318	175 Gordon Road, Fareham	Rejected - site is not currently available. However, the principle of development for the site is supported in accordance with Local Plan Policies
1325	Crofton Conservatories, West Street, Fareham	Selected - highly accessible town centre location
1335	Land at Addison Road	Rejected - no suitable highways access identified
1336	Land at Rookery Avenue, Whiteley	Rejected - Extensive tree cover, ecological constraints and part coverage by SINC

	Fareham I	Local Plan Review							
	Rationale for Site Selection/Rejection								
ID	Name	Reasons for selection or rejection							
1341	Land South of Oakcroft Lane, Stubbington	Rejected - highways solution still to be established. Site is fairly isolated.							
1352	Land at Pinks Hill, Wallington (north-west part)	Selected (alongside 3013) - low landscape sensitivity and good accessibility							
1356	187 Botley Road - Site A Proposal	Rejected - site is isolated from the urban area and the scale of development out of character with surrounding area							
1360	Land at Beacon Bottom	Selected - edge of urban area with low landscape sensitivity							
1365	Land opposite Fort Wallington Industrial Estate, Military Road, Wallington	Rejected - site permitted for waste management activity							
1381	Croft House, Fareham	Rejected - suitable site, but not available							
1382	Land at Brook Lane	Selected - accessible site with low landscape sensitivity - forms part of wider development site.							
1388	Land at Junction of Newgate Lane	Rejected - low accessibility, landscape sensitivities and intrusion into strategic gap							
1394	Land at Sea Lane, Stubbington	Selected - suitable and accessible site in urban area							
1413	Telephone Exchange, Fareham	Rejected - suitable site, but not available							
1423	Land r/o 23-35 Bridge Road, Park Gate	Rejected - suitable site, but not available (multiple landownerships)							
1424	Land at Corner of Trinity Street and Osborn Road, Fareham	Selected - suitable and highly accessible site in urban area							
1425	Market Quay Car Park, Fareham	Selected - suitable and highly accessible site in urban area							
1426	Land R/O Red Lion Hotel and Bath Lane, Fareham	Rejected - suitable site, but not available (multiple landownerships)							
1953	Nook Caravan Park (Northern Portion), Laurel Close, Locks Heath	Rejected - suitable site, but not available							
1999	Walled Garden, Cams Hall	Rejected - site has planning permission							
2001	Midpoint 27, Cartwright Drive	Selected - suitable site in existing employment area with planning permission							
2826	Lysses Car Park, Fareham	Selected - suitable and accessible site in urban area							
2849	Land East of Brook Lane	Selected - accessible site with low landscape sensitivity - forms part of wider development site.							
2850	Solent 2, Solent Business Park, Whiteley	Selected - suitable site in existing employment area with planning permission							
2851	The Genesis Centre, Locks Heath Centre	Selected - suitable and accessible site in urban area							

	Fareham I	Local Plan Review
	Rationale for S	ite Selection/Rejection
ID	Name	Reasons for selection or rejection
2890	Egmont Nursery, Warsash	Rejected - greenfield site with low accessibility as isolated from urban area boundary. Not in line with preferred development strategy.
2932	280-282 (UTP), 286 (Church) & 288 (Bruttons Solicitors) West Street, Fareham	Rejected - site replaced by smaller land parcel (ID reference 87) to reflect the fact that the larger area is currently not available for development
2933	29 Osborn Road, Fareham	Rejected - suitable site, but not available
2935	Masonic Lodge, Queens Road, Fareham	Rejected - suitable site, but not available
2936	9 Queen's Road, Fareham	Rejected - suitable site, but not available
2942	Wykham House School, Fareham	Selected - suitable and accessible site in urban area with planning permission
2943	Ashcroft Arts Centre, Fareham	Rejected - suitable site, but not available
2956	Delme Court, Fareham	Selected - suitable and accessible site in urban area
2976	237 Segensworth Road	Selected - accessible site with low landscape sensitivity - forms part of wider development site.
2993	Little Park Farm, Segensworth North West	Rejected - no highways access solution identified
2995	Daedalus Hangars East	Selected - Suitable existing employment area with planning permission
2996	Daedalus Hangars West	Selected - Suitable existing employment area with planning permission
2998	187 Botley Road, Burridge - Site C	Rejected - site is isolated from the urban area and the scale of development out of character with surrounding area
3000	Land at 60 Swanwick Lane	Rejected - site forms part of larger site (ID reference 3017)
3001	Land at Rookery Farm, Botley Road	Rejected - site has been split into two sites (ID references 3117 and 3108)
3002	Land East of Newgate Lane South (A), Fareham	Selected - accessible site - forms part of wider development site.
3005	Land south of Greenaway Lane	Selected - accessible site with low landscape sensitivity - forms part of wider development site.
3006	Land at Havelock and Newtown Roads, Warsash	Rejected - suitable site, but not available
3007	Land south of Swanwick Lane, Upper Swanwick	Rejected - low accessibility as isolated from urban area boundary
3008	Land South of Longfield Avenue, Fareham	Rejected - significant landscape sensitivities
3009	Land at Downend Road, Portchester	Rejected - suitable highways solution yet to be confirmed

Fareham Local Plan Review							
	Rationale for S	ite Selection/Rejection					
ID	Name	Reasons for selection or rejection					
3010	Land at Southampton Road, Titchfield	Rejected - site is isolated from the urban area and the scale of development out of character with surrounding area					
3011	Land at Down Barn Farm, Boarhunt Road	Rejected - landscape sensitivity					
3013	Land at Pinks Hill (south-east part)	Selected - accessible edge of urban area site with low landscape sensitivity - forms site with 1352					
3014	Land at Cranleigh Road	Selected - accessible edge of urban area site with low landscape sensitivity					
3017	Land adj Swanwick Lane, Swanwick	Rejected - site is isolated from the urban area and the scale of development out of character with surrounding area					
3018	Land east of Bye Road, Swanwick	Rejected - site is isolated from the urban area					
3019	Land East of Brook Lane, Warsash	Selected - accessible edge of urban area site with low landscape sensitivity - forms part of wider development site.					
3020	Robann Park, Southampton Road, Fareham	Selected - accessible edge of urban area site with low landscape sensitivity - forms part of wider development site.					
3022	Land West of Newgate Lane, Stubbington	Rejected - site is isolated from the urban area and could undermine function of the strategic gap. Possible amenity concerns due to adjacent wastewater treatment works.					
3023	Land west of 69 Botley Road	Selected - accessible edge of urban area site with low landscape sensitivity					
3026	Eyersdown Farm, Burridge	Rejected - site is isolated from the urban area and the scale of development out of character with surrounding area					
3027	21 Burridge Road, Burridge	Rejected - site is isolated from the urban area and the scale of development out of character with surrounding area					
3028	Copps Field, East of Newgate Lane, Fareham	Selected - accessible edge of urban area site with low landscape sensitivity - forms part of wider development site.					
3030	Winnham Farm, East of Downend Road	Selected - accessible edge of urban area site with low landscape sensitivity					
3032	South of Tattershall Crescent, Portchester	Selected - accessible edge of urban area site with low landscape sensitivity					
3034	Land rear of Waste Transfer Station, Military Road, Wallington	Rejected - no highways access solution identified					
3036	Land west of Sovereign Crescent, Titchfield Common	Rejected - landscape sensitivities. Other developable sites that contribute more favourably to the Site Selection Priorities					
3037	Land West of Old Street, Stubbington	Rejected - landscape sensitivities. Scale of development out of character with surrounding area.					
3038	Land in Upper Swanwick / Burridge	Rejected - landscape and ecological sensitivites. No suitable highways solution identified.					
3040	Land west of Northfield Park	Rejected as allocation, but proposed to include site within the urban area					
3044	Land to the East of Southampton Road, Titchfield	Selected - accessible edge of urban area site with low landscape sensitivity - forms part of wider development site.					

	Fareham	Local Plan Review
	Rationale for S	Site Selection/Rejection
ID	Name	Reasons for selection or rejection
3046	Land adjacent to 79 Greenaway Lane	Selected - accessible edge of urban area site with low landscape sensitivity - forms part of wider development site.
3047	Land on south west side of Botley Road, Swanwick	Rejected - ecological sensitivity due to extensive woodland
3048	Land at Glen House, Sarisbury Green	Rejected - site too small
3049	Land at 14 Beacon Bottom	Selected - accessible edge of urban area site with low landscape sensitivity
3050	Land at Brook Avenue	Rejected - not in line with preferred development strategy - other developable sites that contribute more favourably to the Site Selection Priorities
3051	Land at Hunts Pond Road, Titchfield	Selected - accessible edge of urban area site with low landscape sensitivity
3052	Land to the East of Furze Court, Wickham Road	Rejected - other developable sites that contribute more favourably to the Site Selection Priorities, due to noise and air quality impacts from adjacent M27.
3053	Land south of Funtley Road, Funtley	Rejected - larger site rejected due to landscape sensitivities
3054	Land at Segensworth West, Telford Way, Fareham	Rejected - ecological sensitivities
3056	Land South of Greenaway Lane Warsash	Selected - accessible edge of urban area site with low landscape sensitivity - forms part of wider development site.
3057	Land east of Newgate Lane, Fareham	Selected - accessible edge of urban area site with low landscape sensitivity - forms part of wider development site.
3058	Land east of St Margarets Lane, Titchfield	Rejected - site is isolated from the urban area and the scale of development out of character with surrounding area
3060	Land west of St Margaret's Lane, Titchfield	Rejected - site is isolated from the urban area and the scale of development out of character with surrounding area
3063	Trinity Street Car Park, Fareham	Rejected - suitable site, but not available
3064	320 Southampton Road, Titchfield	Rejected - site is isolated from the urban area and the scale of development out of character with surrounding area
3067	119 West Street and Land to Rear, Fareham	Rejected - suitable site, but not available
3068	130-144 West Street and Land to Rear of 7-17 King's Road, Fareham	Rejected - site already has development consent and is currently under construction
3070	Magistrates Court, Trinity Street, Fareham	Selected - highly accessible town centre location
3071	194-206 West Street and Crescent Road, Fareham	Rejected - suitable site, but not available
3073	Land at Addison Road	Rejected - loss of public open space - other developable sites can contribute more favourably to the Site Selection Priorities
3074	Land at Alexander Grove, Fareham	Rejected - site too small

		Fareham Local Plan Review
	Ra	tionale for Site Selection/Rejection
ID	Name	Reasons for selection or rejection
3076	Danes Road Grazing Land, Portchester	Rejected - no highways access solution identified
3085	Land at New Road, Warsash (north)	Rejected - low accessibility
3088	Warsash Maritime Academy	Selected - accessible edge of urban area site with low landscape sensitivity
3096	Land east of Bye Road, Swanwick	Rejected - duplicated site
3100	East of Botley Road, Burridge	Rejected - extensive woodland cover
3101	Land at 237 Segensworth Road	Rejected - duplicated site
3102	Land east of Posbrook Lane, Titchfield	Rejected - high landscape sensitivities and impact to integrity of strategic gap
3103	Land at Rookery Avenue / 112 Botley Road, Swanwick	Rejected - not in line with preferred development strategy
3104	East of Lower Duncan Road / 4-14 Botley Road, Park Gate	Site has planning permission
3105	Land North of Funtley Road	Selected - edge of urban area site with low landscape sensitivity
3106	Land adj to 316 Botley Road, Burridge	Rejected - site is isolated from the urban area and the scale of development out of character with surrounding area
3107	Land at Rookery Farm (East), Swanwick	Rejected - scale of development out of character with surrounding area - does not provide a logical extension to the urban boundary
3108	Land at Rookery Farm (North), Swanwick	Rejected - site is isolated from the urban area and the scale of development out of character with surrounding area
3109	Land off Sopwith Way, Swanwick	Rejected - site is isolated from the urban area and the scale of development out of character with surrounding area
3110	Land south of Holly Hill Lane, Sarisbury	Rejected - scale of development out of character with surroundings and other developable sites that contribute more favourably to the Site Selection Priorities
3112	16-20 The Avenue, Fareham	Rejected - suitable site, but not available
3113	Daedalus East (Faraday) - Extended	Selected - Suitable extension to existing employment area with planning permission
3114	Daedalus West (Swordfish) - Extended	Selected - Suitable extension to existing employment area with planning permission
3115	28 Queens Road, Fareham	Rejected - site falls below the study threshold
3116	Cherry Tree Industrial Park, Burridge	Rejected - site is isolated from the urban area and the scale of development out of character with surrounding area
3117	Land at Rookery Farm, Botley Road, Swanwick	Rejected - scale of development out of character with surrounding area. Uncertain ground stability and contamination raise viability concerns.

Rationale for Site Selection/Rejection							
ID Name Reasons for selection or rejection							
3118	Land at Hope Lodge, Fareham	Rejected - ecological sensitivites and intrusion into strategic gap site					
3119	Wicor Farm, Cranleigh Road, Portchester	Rejected - low accessibility and ecological sensitivities due to adjacent SPA. Doesn't provide a logica extension to the urban area.					
3120	The Grange, Oakcroft Lane, Stubbington	Rejected - suitable highway access not identified and there are other more accessible developable sites					
3121	Land South of Funtley Road, Fareham	Selected - edge of urban area site. Smaller area has lower landscape sensitivities					
3122	Land to rear of 108-118 Brook Lane, Warsash	Selected - accessible site with low landscape sensitivity - forms part of wider development site.					
3123 177-181 Botley Road, Burridge		Rejected - site is isolated from the urban area and the scale of development out of character with surrounding area					
3124	70 Trinity Street, Fareham	Rejected - site already has development consent and is currently under construction					
3125	Land at Segensworth Roundabout	Selected - accessible edge of urban area site with low landscape sensitivity - forms part of wider development site.					
3129	Land West of Newgate Lane South, Stubbington	Rejected - site does not provide a logical extension to the urban edge as it will sit on the west side of the Newgate Lane south relief road and will intrude into strategic gap					
3130	Land East of Downend Road, Portchester (North of Winnham Farm)	Rejected - subject to delivery of site 3030					

Fareham Local Plan Review					
Rationale for Site Selection/Rejection					
ID Name	Reasons for selection or rejection				

Appendix H: High Level Assessment – Strategic Residential Alternatives



Strategic Housing Option 1A Option is based on a Welborne delivery trajectory that delivers approximately 5,000 homes by 2036. This scenario relies on land ownership agreements occurring naturally, without the need for Compulsory Purchase, and on delivery starting as soon as a permission is granted. This option delivers approximately 1000 houses more at Welborne over the plan period, than Options 2 or 3 (which use the central trajectory).

Option aims to maximise brownfield development & the delivery of Welborne, with residual development restricted to 3 greenfield cluster areas, as well as the greenfield site at Cranleigh Road (which is currently subject to a s78 appeal).



Strategic Option 1A	Quantun
Welborne (best trajectory)	4,860
Existing Local Plan Allocations	215
Fareham Town Centre & Warsash Maritime Academy	677
3014: Cranleigh Road, Portchester	120
3126: Greenfield Cluster 1 - Warsash Greenaway Lane	700
3128: Greenfield Cluster 2 - Segensworth	400
3127: Greenfield Cluster 3 - Portchester Downend	817
Sub-Total	7,789

	Los PAREHIMOSTRICI	RINK	FAREHAM	A	111/25	Wiscor Harr	05					
						S	EA Objectiv	ve				
ID	Fareham Town Centre & other brownfield sites	SA1	SA2	SA3	SA4	SA5	SA6	SA7	SA8	SA9	SA10	SA11
198	Civic Quarter, Fareham	++	+/-	0	++	++	++	+/-	++	0	+	+/-
211	Fareham Railway Station (East)	++	0	0	++	++	++	+/-	+/-	0	+	+
212	Station West (Fareham Railway Station)	++	0	0	++	++	++	0	+/-	0	+	+
1325	Crofton Conservatories, West Street, Fareham	++	0	0	++	++	++	+/-	++	0	+	+
1425	Market Quay Car Park, Fareham	++	+/-	0	++	++	+	+/-	++	0	+	++
2932	280-282 (UTP), 286 (Church) & 288 (Bruttons Solicitors) West Street, Fareham	++	0	0	++	++	++	+/-	++	0	+	+
2942	Wykham House School, Fareham	++		0	++	++	++	+/-	++	0	+	+
2956	Delme Court, Fareham	++	0	0	++	++	++	+/-	++	0	+	+
3063	Trinity Street Car Park, Fareham	++	0	0	++	++	++	+/-	++	0	+	+
	Magistrates Court, Trinity Street, Fareham	++	0	0	++	++	++	+/-	++	0	+	
	Warsash Maritime Academy	++	+/-	Ű	+/-				+/-	0	0	
3088	Site name	SA1	SA2	SA3	+/- SA4	SA5	++ SA6	SA7	SA8	SA9	SA10	+ SA11
3014	Land at Cranleigh Road, Portchester	++	0	+	+	++	++	+/-	+/-	0	0	++
	Warsash Greenaway Lane cluster	SA1	SA2	SA3	SA4	SA5	SA6	SA7	SA8	SA9	SA10	SA11
1263	Land North of Greenaway Lane	++	0	+	+/-	+	++	+/-	+/-	0	0	+
1382	Land at Brook Lane	++	0	+	+	++	++	+/-	+/-	0	0	-
2849	Land East of Brook Lane	++	0	+	+/-	+	++	+/-	+/-	0	0	-
3005	Land south of Greenaway Lane	++	0	+	+	++	++	+/-	+/-	0	0	-
3019	Land East of Brook Lane, Warsash	++	0	+	++	++	++	+/-	+/-	0	0	++
3046	Land adjacent to 79 Greenaway Lane	++	0	+	+	++	++	+/-	+/-	0	0	+
3056	Land South of Greenaway Lane Warsash	++	0	+	+	++	++	+/-	+/-	0	0	++
3122	Land to rear of 108-118 Brook Lane, Warsash	++	+/-	+	+/-	+	++	+/-	+/-	0	0	-
	Segensworth cluster	SA1	SA2	SA3	SA4	SA5	SA6	SA7	SA8	SA9	SA10	SA11
2976	237 Segensworth Road	++	0	-	+/-	+	++	0	+/-	0	0	+
3020	Robann Park, Southampton Road, Fareham	++	0	-	+/-	+	++	0	+/-	0	0	++
3044	Land to the East of Southampton Road, Titchfield	++	0	-	+/-	+	++	0	+/-	0	0	++
3125	Land at Segensworth Roundabout	+	0	-	+/-	+	++	0	+/-	0	0	+
	Portchester Downend cluster	SA1	SA2	SA3	SA4	SA5	SA6	SA7	SA8	SA9	SA10	SA11
3009	Land at Downend Road, Portchester	++	+/-	-	++	++		+/-		0	0	++
No.	SEA Objective	Commentary										
1	To provide good quality and sustainable housing for all		e effect predicted e ant uncertainty as tl					d for affordable ho	using contributions	and overall housing	g requirement like	y to be exceede
2	To conserve and enhance built and cultural heritage	Largely neutral eff	fects at the site leve	el, but with a numb	er of uncertainties	in relation to sites i	n close proximity to	o a conservation ar	ea, listed building	or other feature of h	nistorical important	e - particularly in
3	To conserve and enhance the character of the landscape	Largely neutral or of these sites for o have moderate de	development will h	the site level, partic elp to reduce deve ty, and so the natur	ularly for sites asse opment pressure i e of effects in thes	essed as having higl in other, more sensi e locations will be o	h development cap itive parts of the bo dependant on the s	prough. Sites in the scale, massing and	e Segensworth and design of develop	se in the Warsash - (Portchester Downe ment. The Warsash	end clusters were s	till considered to
4	To promote accessibility and encourage travel by sustainable means	Majority of sites a	re sustainably locat	ed which will impro	ove accessibility an	d encourage travel	by sustainable mo	odes. Significant po	ositive effect predic	ted.		
5	To minimise carbon emissions and promote adaptation to climate change		vill help to encouragestrate that there is r							eme will need to av	void development	within the flood
6	To minimise air, water, light and noise pollution	Predominantly po		cted for receptors s	ensitive to sources	of pollution. How				will require specific	layout and design	neasures to
7	To conserve and enhance biodiversity	Majority of sites c	ould lead to signific	cant ecological imp	acts due to proxim	nity to designated s				those in the Segens avoid losses of price		
8	To conserve and manage natural resources (water, land, minerals, agricultural land, materials)	adjacent SINC/LN A range of spatial reducing develop	NR/SSSI/SAC/SPA/F Ily specific, mixed e oment pressure on c	Ramsar. ffects are predictec countryside sites wi	l for this objective. th greater potentia	Sites within the ex	kisting urban areas ure or minerals extr	are largely expecte	d to result in posit	ive effects for the pr likely to lead to son	otection of natura	resources by
9	To strengthen the local economy and provide accessible jobs available to	Largely neutral ef						elopment, although	n short term positiv	e effects via local er	mployment and pu	rchasing during
,	residents of the borough	the construction s	stage are possible.									

11 To create a healthy and safe community

10

hierarchy

Although none of the site proposals include specific provision of health facilities, most sites are reasonably well located in relation to publicly accessible greenspace while regeneration of brownlield sites may help to improve the perception of public safety. Significant positive effect predicted. The LPR should consider measures to increase accessibility to open space in the Warsash - Greenaway Lane cluster, particularly around Brook Lane.

Largely neutral effects at the site level, but Fareham Town Centre sites are likely to increase footfall, potentially improving vitality and viability of the centre.

Key	
++	Likely strong positive effect
+	Likely positive effect
0	Neutral/no effect
-	Likely adverse effect
	Likely strong adverse effect
+/-	Uncertain/mixed effects

To enhance the vitality and viability of centres and respect the settlement

Strategic Housing Option 1B Option is based on a Welborne delivery trajectory that delivers approximately 5,000 homes by 2036. This scenario relies on land ownership agreements occuring naturally, without the need for Compulsory Purchase, and on delivery starting as soon as a permission is granted. This option delivers approximately 1000 houses more at Welborne over the plan period, than Options 2 or 3 (which use the central trajectory).

Option aims to maximise brownfield development & the delivery of Welborne, with residual development restricted to 3 greenfield cluster areas, but not the greenfield site at Cranleigh Road (which is currently subject to a s78 appeal).

Strategic Option 1B	Quantum
Welborne (best trajectory)	4,860
Existing Local Plan Allocations	215
Fareham Town Centre & Warsash Maritime Academy	677
3126: Greenfield Cluster 1 - Warsash Greenaway Lane	700
3128: Greenfield Cluster 2 - Segensworth	400
3127: Greenfield Cluster 3 - Portchester Downend	817

7,669

Sub-Total



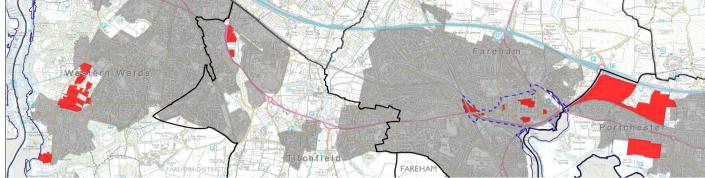
Passenting		SEA Objective											
ID	Fareham Town Centre & other brownfield sites	SA1	SA2	SA3	SA4	SA5	SA6	SA7	SA8	SA9	SA10	SA11	
198	Civic Quarter, Fareham	++	+/-	0	++	++	++	+/-	++	0	+	+/-	
211	Fareham Railway Station (East)	++	0	0	++	++	++	+/-	+/-	0	+	+	
212	Station West (Fareham Railway Station)	++	0	0	++	++	++	0	+/-	0	+	+	
1325	Crofton Conservatories, West Street, Fareham	++	0	0	++	++	++	+/-	++	0	+	+	
1425	Market Quay Car Park, Fareham	++	+/-	0	++	++	+	+/-	++	0	+	++	
2932	280-282 (UTP), 286 (Church) & 288 (Bruttons Solicitors) West Street, Fareham	+++ 0 0 ++ ++ +/- ++ 0 ++								+			
2942	Wykham House School, Fareham	+++ 0 +++ +/- +++ 0 ++ +/-									+		
2956	Delme Court, Fareham	++	++ 0 0 ++ ++ ++ +/- ++ 0 ++ (+		
3063	Trinity Street Car Park, Fareham	++	+++ 0 0 +++ +++ ++/- +++ 0 ++								+	+	
3070	Magistrates Court, Trinity Street, Fareham	++	0	0	++	++	++	+/-	++	0	+	+	
3088	Warsash Maritime Academy	++	+/-		+/-		++	-	+/-	0	0	+	
ID	Warsash Greenaway Lane cluster	SA1	SA2	SA3	SA4	SA5	SA6	SA7	SA8	SA9	SA10	SA11	
1263	Land North of Greenaway Lane	++	0	+	+/-	+	++	+/-	+/-	0	0	+	
1382	Land at Brook Lane	++ 0 + ++ +/- +/- 0 0							-				
2849	Land East of Brook Lane	++ 0 + +/- +/- 0 0						-					
3005	Land south of Greenaway Lane	++	0	+	+	++	++	+/-	+/-	0	0	-	
3019	Land East of Brook Lane, Warsash	++	0	+	++	++	++	+/-	+/-	0	0	++	
3046	Land adjacent to 79 Greenaway Lane	++	0	+	+	++	++	+/-	+/-	0	0	+	
3056	Land South of Greenaway Lane Warsash	++	0	+	+	++	++	+/-	+/-	0	0	++	
3122	Land to rear of 108-118 Brook Lane, Warsash	++ +/- +/- ++ +/- 0 0 -								-			
	Segensworth cluster	SA1 SA2 SA3 SA4 SA5 SA6 SA7 SA8 SA9 SA10 SA11								SA11			
2976	237 Segensworth Road	+++ 0 - +/- + 0 +/- 0 0 +								+			
3020	Robann Park, Southampton Road, Fareham	++	0	-	+/-	+	++	0	+/-	0	0	++	
3044	Land to the East of Southampton Road, Titchfield	++	0	-	+/-	+	++	0	+/-	0	0	++	
3125	Land at Segensworth Roundabout	+	0	-	+/-	+/- + ++ 0 +/- 0 0 +						+	
	Portchester Downend cluster	SA1	SA2	SA3	SA4	SA5	SA6	SA7	SA8	SA9	SA10	SA11	
3009	Land at Downend Road, Portchester	++	+/-	-	++	++		+/-		0	0	++	
No.	SEA Objective	Commentary	a effect predicted c	over the short and l	ong term. Most sit	e vields likely to ex	read the threshold	for affordable bou	sing contributions	and overall housing	a requirement like	ly to be exceeded	
1	To provide good quality and sustainable housing for all	However, significa	nt uncertainty as th	ne whether Welbor	ne delivery rate wit	hin plan period is a	ichievable.		5	or other feature of h		,	
2	To conserve and enhance built and cultural heritage			t will be dependan					sa, instea building (or other reature of r	istorical important	ce - particularly ff	
3	To conserve and enhance the character of the landscape	Largely neutral or positive effects at the site level, particularly for sites assessed as having high development capacity in the landscape study (e.g. those in the Warsash - Greenaway Lane cluster) - allocation of these sites for development will help to reduce development pressure in other, more sensitve parts of the borough. Sites in the Segensworth and Portchester Downend clusters were still considered to have modeate development capacity, and so the nature of effects in these locations will be dependant on the scale, massing and design of development. The Warsash Maritime Academy site will require a scheme of exceptional design quality to overcome landscape constraints. Overall, significant positive effects are predicted over the long term.											
4	To promote accessibility and encourage travel by sustainable means	Majority of sites are sustainably located which will improve accessibility and encourage travel by sustainable modes. Significant positive effect predicted.											
5	To minimise carbon emissions and promote adaptation to climate change							The Warsash Mari effects are predicted		eme will need to av Id long term.	roid development	within the flood	
6	To minimise air, water, light and noise pollution	mitigate the effect	ts of onsite historic	landfills and SPZ1,	and adjacent M27.					vill require specific l			
7	To conserve and enhance biodiversity	most part this opti adjacent SINC/LN	on successfully avo R/SSSI/SAC/SPA/R	oids sites with featu amsar.	res of known ecolo	gical value on site.	The Warsash Mari	time Academy sche	eme should aim to	those in the Segens avoid losses of pric	prity habitat or imp	acts to the	
8	To conserve and manage natural resources (water, land, minerals, agricultural land, materials)	A range of spatiall reducing develops around the SPZ no	y specific, mixed ef ment pressure on c orth-east of Farehar	ffects are predicted ountryside sites wit m will require speci	th greater potentia	value for agricultu	re or minerals extra pollution.	action, but greenfie	eld allocations are	ve effects for the pr likely to lead to son	ne loss of these res	sources. Sites	
9	To strengthen the local economy and provide accessible jobs available to residents of the borough		ects at the site leve					lopment, although	short term positive	e effects via local er	mployment and pu	rchasing during	
10	To enhance the vitality and viability of centres and respect the settlement hierarchy	Largely neutral eff	ects at the site leve					improving vitality a					
11	To create a healthy and safe community	may help to impro	ve the perception	of public safety. Si						le greenspace while y to open space in t			
	1	leiuster, particulari	y around brook Lan	ic.	hy and safe community may help to improve the perception of public safety. Significant positive effect predicted. The LPR should consider measures to increase accessibility to open space in the Warsash - Greenaway Lane cluster, particularly around Brook Lane.								

++	Likely strong positive effect
+	Likely positive effect
0	

Likely adverse effect Likely strong adverse effect Lineertain/mixed effect	U	
	-	Likely adverse effect
+/- Uncertain/mixed effects		Likely strong adverse effect
Uncertain/Trixed cheets	+/-	Uncertain/mixed effects

Strategic Housing Option 2A Option is based on a Welborne delivery trajectory that delivers approximately 4,000 homes by 2036. This allows for a much more realistic delivery scenario which is most likely to happen on balance of probability, given the evidence. This option delivers approximately 1000 houses fewer at Welborne over the plan period than Option 1. Assumes loss of appeal for Cranleigh Road.

Option aims to maximise brownfield development & the delivery of Welborne, with residual development taking place at 3 greenfield cluster areas, and greenfield sites at Cranleigh Road (which is currently subject to a s78 appeal) and Romsey Avenue.



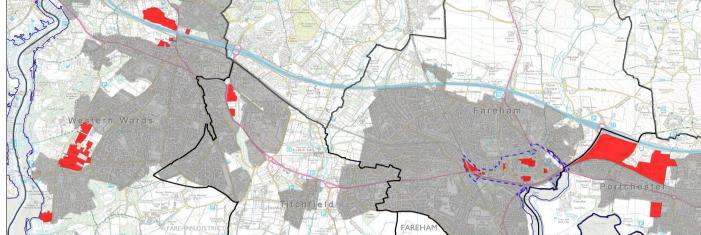
Strategic Option 2A	Quantur
19: Welborne (central trajectory)	3,840
Existing Local Plan Allocations	215
Fareham Town Centre & Warsash Maritime Academy	677
3126: Greenfield Cluster 1 - Warsash Greenaway Lane	700
3128: Greenfield Cluster 2 - Segensworth	400
3127: Greenfield Cluster 3 - Portchester Downend	817
3014: Cranleigh Road, Portchester	120
207: Romsey Avenue, Portchester	228
Sub-Total	6,997

					S	EA Objectiv	/e				
ID Fareham Town Centre & other brownfield sites	SA1	SA2	SA3	SA4	SA5	SA6	SA7	SA8	SA9	SA10	SA11
98 Civic Quarter, Fareham	++	+/-	0	++	++	++	+/-	++	0	+	+/-
211 Fareham Railway Station (East)	++	0	0	++	++	++	+/-	+/-	0	+	+
212 Station West (Fareham Railway Station)	++	0	0	++	++	++	0	+/-	0	+	+
325 Crofton Conservatories, West Street, Fareham	++	0	0	++	++	++	+/-	++	0	+	+
425 Market Quay Car Park, Fareham	++	+/-	0	++	++	+	+/-	++	0	+	++
280-282 (UTP), 286 (Church) & 288 (Bruttons Solicitors) West Street,	++	0	0	++	++	++	+/-	++	0	+	+
Fareham 942 Wykham House School, Fareham	++		0	++	++	++	+/-	++	0	+	+
956 Delme Court, Fareham	++	0	0	++	++	++	+/-	++	0	+	<u> </u>
063 Trinity Street Car Park, Fareham		0	0				+/-	++	0	+	\vdash
	++			++	++	++					†
070 Magistrates Court, Trinity Street, Fareham	++	0	0	++	++	++	+/-	++	0	+	+
088 Warsash Maritime Academy Warsash Greenaway Lane cluster	++ SA1	+/- SA2	 SA3	+/- SA4	SA5	++ SA6	- SA7	+/- SA8	0 SA9	0 SA10	+ SA1
263 Land North of Greenaway Lane	5A1	0	+	+/-	+	5A6	+/-	+/-	0	0	5A1
382 Land at Brook Lane	++	0	+	+	++	++	+/-	+/-	0	0	
849 Land East of Brook Lane	++	0	+	+/-	+	++	+/-	+/-	0	0	
005 Land south of Greenaway Lane	++	0	+	+	++	++	+/-	+/-	0	0	
019 Land East of Brook Lane, Warsash	++	0	+	++	++	++	+/-	+/-	0	0	++
046 Land adjacent to 79 Greenaway Lane	++	0	+	+	++	++	+/-	+/-	0	0	+
056 Land South of Greenaway Lane Warsash	++	0	+	+	++	++	+/-	+/-	0	0	++
122 Land to rear of 108-118 Brook Lane, Warsash	++	+/-	+	+/-	+	++	+/-	+/-	0	0	
Segensworth cluster	SA1	SA2	SA3	SA4	SA5	SA6	SA7	SA8	SA9	SA10	SA1
976 237 Segensworth Road	++	0	-	+/-	+	++	0	+/-	0	0	+
020 Robann Park, Southampton Road, Fareham	++	0	-	+/-	+	++	0	+/-	0	0	++
044 Land to the East of Southampton Road, Titchfield	++	0	-	+/-	+	++	0	+/-	0	0	++
125 Land at Segensworth Roundabout	+	0	-	+/-	+	++	0	+/-	0	0	+
Portchester Downend cluster	SA1	SA2	SA3	SA4	SA5	SA6	SA7	SA8	SA9	SA10	SA1
009 Land at Downend Road, Portchester	++	+/-		++	++		+/-		0	0	+-
Site name	SA1	SA2	SA3	SA4	SA5	SA6	SA7	SA8	SA9	SA10	SA1
014 Land at Cranleigh Road, Portchester	++	0	+	+	++	++	+/-	+/-	0	0	++
207 South of Romsey Avenue, Portchester	++	0	+	+	++	++	+/-	-	0	0	+-
No. SEA Objective	Commentary										
1 To provide good quality and sustainable housing for all	Significant posit	ive effect predicted	over the short and	long term. Most si	te yields likely to ex	ceed the threshold	d for affordable hou	using contributions	and overall housin	g requirement like	ly to be me
2 To conserve and enhance built and cultural heritage							o a conservation are	ea, listed building	or other feature of	historical importan	ce - particu
3 To conserve and enhance the character of the landscape	Largely neutral c of these sites for have moderate c	Largely neutral effects at the site level, but with a number of uncertainties in relation to sites in close proximity to a conservation area, listed building or other feature of historical importance - particularly in Fareham Town Centre. Overall effect will be dependent on the scale, massing and design of development. Largely neutral or positive effects at the site level, particularly for sites assessed as having high development capacity in the landscape study (e.g. those in the Warsash - Greenaway Lane cluster) - allocation of these sites for development will help to reduce development pressure in other, more sensitive parts of the borough. Sites in the Segensworth and Portchester Downend clusters were still considered to have moderate development capacity, and so the nature of effects in these locations will be dependent on the scale, massing and design of development. The Warsash Maritime Academy site will require a scheme of exceptional design quality to overcome landscape constraints. Overall, significant positive effects are predicted over the long term.									
4 To promote accessibility and encourage travel by sustainable means	Majority of sites	are sustainably loca	ated which will impr	ove accessibility an	d encourage travel	by sustainable mo	des. Significant po	sitive effect predic	ted.		
5 To minimise carbon emissions and promote adaptation to climate change		will help to encoura								void development	within the f
6 To minimise air, water, light and noise pollution	Predominantly p	ositive effects pred	icted for receptors	sensitive to sources	of pollution. How	<u> </u>				layout and design	measures t
7 To conserve and enhance biodiversity	Majority of sites most part this or	ects of onsite histori could lead to signif otion successfully av NR/SSSI/SAC/SPA/	icant ecological imp voids sites with featu	pacts due to proxin	nity to designated s						
8 To conserve and manage natural resources (water, land, minerals, agricultur land, materials)	A range of spatia reducing develo	pment pressure on north-east of Fareha	effects are predicte countryside sites w	ith greater potentia	I value for agricultu	ire or minerals extr					
9 To strengthen the local economy and provide accessible jobs available to residents of the borough	Largely neutral e	effects at the site lev stage are possible.	el because all sites				elopment, although	short term positiv	ve effects via local e	mployment and pu	urchasing d
To enhance the vitality and viability of centres and respect the settlement hierarchy		effects at the site lev		wn Centre sites are	likely to increase f	ootfall, potentially	improving vitality a	nd viability of the	centre.		
	Although none of	of the site proposals	s include specific pr	ovision of health fa	cilities, most sites a	re reasonably well	located in relation	to publicly access	ble greenspace wh	ile regeneration of	brownfield

Key	
++	Likely strong positive effect
+	Likely positive effect
0	Neutral/no effect
-	Likely adverse effect
	Likely strong adverse effect
+/-	Uncertain/mixed effects

Strategic Housing Option 2B Option is based on a Welborne delivery trajectory that delivers approximately 4,000 homes by 2036. This allows for a much more realistic delivery scenario which is most likely to happen on balance of probability, given the evidence. This option delivers approximately 1000 houses fewer at Welborne over the plan period than Option 1. Assumes loss of appeal for Cranleigh Road.

Option aims to maximise brownfield development & the delivery of Welborne, with residual development taking place at 3 greenfield cluster areas, the greenfield site at Cranleigh Road (which is currently subject to a s78 appeal), and a further cluster of small sites in close proximity to Swanwick Station (highly sustainable location).



Strategic Option 2B	Quantum
19: Welborne (central trajectory)	3,840
Existing Local Plan Allocations	215
Fareham Town Centre & Warsash Maritime Academy	677
3126: Greenfield Cluster 1 - Warsash Greenaway Lane	700
3128: Greenfield Cluster 2 - Segensworth	400
3127: Greenfield Cluster 3 - Portchester Downend	817
3014: Cranleigh Road, Portchester	120
3117: Land at Rookery Farm, Botley Road, Swanwick	75
3023: 69 Botley Road, Park Gate	24
3049: Beacon Bottom East, Park Gate	5
1360: Beacon Bottom West, Park Gate	30
3103: Land at Rookery Avenue, Swanwick	16
Sub-Total	6,919

(C	FAREHAM											
						S	EA Objectiv	/e				
ID	Fareham Town Centre & other brownfield sites	SA1	SA2	SA3	SA4	SA5	SA6	SA7	SA8	SA9	SA10	SA11
198	Civic Quarter, Fareham	++	+/-	0	++	++	++	+/-	++	0	+	+/-
211	Fareham Railway Station (East)	++	0	0	++	++	++	+/-	+/-	0	+	+
212	Station West (Fareham Railway Station)	++	0	0	++	++	++	0	+/-	0	+	+
1325	Crofton Conservatories, West Street, Fareham	++	0	0	++	++	++	+/-	++	0	+	+
1425	Market Quay Car Park, Fareham	++	+/-	0	++	++	+	+/-	++	0	+	++
2932	280-282 (UTP), 286 (Church) & 288 (Bruttons Solicitors) West Street,	++	++ 0 0 ++ ++ ++ ++ 0 + ++									
	Fareham Wykham House School, Fareham	++	++ 0 ++ ++ +/- ++ 0 + +									
	Delme Court, Fareham		++ 0 0 ++ ++ +/- ++ 0 + +									
	Trinity Street Car Park, Fareham		++ 0 0 ++ ++ +/- ++ 0 + +									
											+	
	Magistrates Court, Trinity Street, Fareham	++	0	0	++	++	++	+/-	++	0	+	+
3088	Warsash Maritime Academy Warsash Greenaway Lane cluster	++ SA1	+/- SA2	 SA3	+/- SA4	SA5	++ SA6	- SA7	+/- SA8	0 SA9	0 SA10	+ SA11
1263	Land North of Greenaway Lane	++	0 0	+	+/-	+	++	+/-	+/-	0	0	+
1382	-	++	0	+	+	++	++	+/-	+/-	0	0	
2849		++	0	+	+/-	+	++	+/-	+/-	0	0	
3005		++ 0 + ++ ++ +/- 0 0										
3019	Land East of Brook Lane, Warsash	++	0	+	++	++	++	+/-	+/-	0	0	++
3046	Land adjacent to 79 Greenaway Lane	++	0	+	+	++	++	+/-	+/-	0	0	+
3056	Land South of Greenaway Lane Warsash	++	0	+	+	++	++	+/-	+/-	0	0	++
3122	Land to rear of 108-118 Brook Lane, Warsash	++	+/-	+	+/-	+	++	+/-	+/-	0	0	-
	Segensworth cluster	SA1	SA2	SA3	SA4	SA5	SA6	SA7	SA8	SA9	SA10	SA11
2976	237 Segensworth Road	++	0	-	+/-	+	++	0	+/-	0	0	+
3020	Robann Park, Southampton Road, Fareham	++	0	-	+/-	+	++	0	+/-	0	0	++
3044	Land to the East of Southampton Road, Titchfield	+++ 0 - +/- +/- ++ 0 +/- 0 0 +/-										
3125	Land at Segensworth Roundabout	+ 0 - +/- + ++ 0 +/- 0 0 +										
	Portchester Downend cluster	SA1	SA2	SA3	SA4	SA5	SA6	SA7	SA8	SA9	SA10	SA11
3009	Land at Downend Road, Portchester	++	+/-	-	++	++		+/-		0	0	++
	Site name	SA1	SA2	SA3	SA4	SA5	SA6	SA7	SA8	SA9	SA10	SA11
3014	Land at Cranleigh Road, Portchester	++	0	+	+	++	++	+/-	+/-	0	0	++
2117	Swanwick Station cluster Land at Rookery Farm, Botley Road, Swanwick	SA1	SA2 0	SA3	SA4	SA5	SA6 +/-	SA7 +/-	SA8	SA9 0	SA10 0	SA11
				+		++			-			++
	Land west of 69 Botley Road	++	0	-	+	++	++	+/-	+/-	0	0	+
	Land at 14 Beacon Bottom	+	0	-	+	++	++	0	++	0	0	+
1360	Land at Beacon Bottom	++	0		+	++	++	0	+/-	0	0	++
3103	Land at Rookery Avenue / 112 Botley Road	+	0	+	+	++	+/-	0	+/-	0	0	+
No.	SEA Objective	Commentary										
1	To provide good quality and sustainable housing for all	· ·								overall housing requ		
2	To conserve and enhance built and cultural heritage							o a conservation are	a, listed building	or other feature of h	nistorical important	ce - particularly in
3	To conserve and enhance the character of the landscape	Fareham Town Centre. Overall effect will be dependant on the scale, massing and design of development. Largely neutral or positive effects at the site level, particularly for sites assessed as having high development capacity in the landscape study (e.g. those in the Warsash - Greenaway Lane cluster) - allocation of these sites for development will help to reduce development pressure in other, more sensitive parts of the borough. Sites in the Segensworth, Portchester Downend and Swanwick Station clusters were still considered to have moderate development capacity, and so the nature of effects in these locations will be dependant on the scale, massing and design of development. The Warsash Maritime Academy site will require a scheme of exceptional design quality to overcome landscape constraints. Overall, significant positive effects are predicted over the long term.										
4	To promote accessibility and encourage travel by sustainable means	Majority of sites a	re sustainably locat	ed which will impro	ove accessibility an	d encourage travel	by sustainable mo	des. Significant po	sitive effect predic	ted.		
5	To minimise carbon emissions and promote adaptation to climate change							The Warsash Mari effects are predicted		eme will need to av	oid development	within the flood
6	To minimise air, water, light and noise pollution	Predominantly po	sitive effects predic	ted for receptors	sensitive to sources	of pollution. How	ever, development	at Rookery Farm/A	venue (Swanwick)	and the Portcheste	r Downend cluster	will require
7	To conserve and enhance biodiversity	Majority of sites co close to Swanwick	ould lead to signific Station. However,	ant ecological imp for the most part	pacts due to proxim this option success	ity to designated s ully avoids sites wit	ites such as SAC, S		SINC, other than	221. those in the Segen ash Maritime Acade		
8	To conserve and manage natural resources (water, land, minerals, agricultural	losses of priority h A range of spatial	abitat or impacts to y specific, mixed ef	the adjacent SIN fects are predicted	C/LNR/SSSI/SAC/S for this objective.	PA/Ramsar. Sites within the ex	isting urban areas a	are largely expected	to result in posit	ive effects for the pi likely to lead to sor	otection of natura	resources by
	land, materials) To strengthen the local economy and provide accessible jobs available to	around the SPZ no	orth-east of Farehar	n will require spec	ific measures to pre	event groundwater	pollution.	, i i i i i i i i i i i i i i i i i i i		re effects via local e		
9 10	residents of the borough To enhance the vitality and viability of centres and respect the settlement	the construction s	tage are possible.					improving vitality a				
	hierarchy	Although none of	the site proposals	include specific pro	ovision of health fa	cilities, most sites a	re reasonably well	located in relation	o publicly accessi	centre. ble greenspace whi y to open space in t		
11	To create a healthy and safe community		y around Brook Lan		igninicant positive e	neut predicted. Th	IE LEK SHOUID CONSI		Liedse accessibilit	y to open space in t	ne warsasn - Gree	naway Lähe

Кеу	
++	Likely strong positive effect
+	Likely positive effect
0	Neutral/no effect
-	Likely adverse effect
	Likely strong adverse effect
+/-	Uncertain/mixed effects



Strategic Housing Option 2C Option is based on a Welborne delivery trajectory that delivers approximately 4,000 homes by 2036. This allows for a much more realistic delivery scenario which is most likely to happen on balance of probability, given the evidence. This option delivers approximately 1000 houses fewer at Welborne over the plan period than Option 1. Assumes loss of appeal for Cranleigh Road.

Option aims to maximise brownfield development & the delivery of Welborne, with residual development taking place at 3 greenfield cluster areas, the greenfield site at Cranleigh Road (which is currently subject to a s78 appeal), and a further greenfield cluster of sites in Wallington (low landscape sensitivity).



Strategic Option 2C	Quantun
19: Welborne (central trajectory)	3,840
Existing Local Plan Allocations	215
Fareham Town Centre & Warsash Maritime Academy	677
3126: Greenfield Cluster 1 - Warsash Greenaway Lane	700
3128: Greenfield Cluster 2 - Segensworth	400
3127: Greenfield Cluster 3 - Portchester Downend	817
3014: Cranleigh Road, Portchester	120
1998: Land at Pinks Hill	80
1352: Land at Pinks Hill (small)	17
27: Military Road, Wallington	12
324: North Wallington Rd and Standard Way	21
Sub-Total	6,899

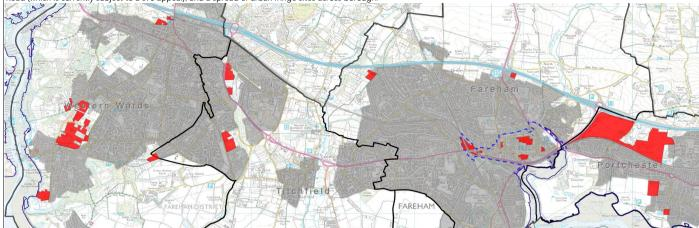
		SEA Objective										
ID Fareham Town Centre & other brownfield sites	SA1	SA2	SA3	SA4	SA5	SA6	SA7	SA8	SA9	SA10	SA1	
98 Civic Quarter, Fareham	++	+/-	0	++	++	++	+/-	++	0	+	+/	
11 Fareham Railway Station (East)	++	0	0	++	++	++	+/-	+/-	0	+	+	
12 Station West (Fareham Railway Station)	++	0	0	++	++	++	0	+/-	0	+	+	
225 Crofton Conservatories, West Street, Fareham	++	0	0	++	++	++	+/-	++	0	+	-	
125 Market Quay Car Park, Fareham	++	+/-	0	++	++	+	+/-	++	0	+	+	
232 280-282 (UTP), 286 (Church) & 288 (Bruttons Solicitors) West Street,		0	0	++	++	++	+/-	++	0	`		
Fareham 42 Wykham House School, Fareham			0				+/-		0			
	++			++	++	++		++		+		
956 Delme Court, Fareham	++	0	0	++	++	++	+/-	++	0	+		
263 Trinity Street Car Park, Fareham	++	0	0	++	++	++	+/-	++	0	+		
70 Magistrates Court, Trinity Street, Fareham	++	0	0	++	++	++	+/-	++	0	+		
Warsash Maritime Academy	++	+/-		+/-		++	-	+/-	0	0		
Warsash Greenaway Lane cluster	SA1	SA2	SA3	SA4	SA5	SA6	SA7	SA8	SA9	SA10	SA	
63 Land North of Greenaway Lane	++	0	+	+/-	+	++	+/-	+/-	0	0		
82 Land at Brook Lane	++	0	+	+	++	++	+/-	+/-	0	0		
49 Land East of Brook Lane	++	0	+	+/-	+	++	+/-	+/-	0	0		
05 Land south of Greenaway Lane	++	0	+	+	++	++	+/-	+/-	0	0		
19 Land East of Brook Lane, Warsash	++	0	+	++	++	++	+/-	+/-	0	0		
46 Land adjacent to 79 Greenaway Lane	++	0	+	+	++	++	+/-	+/-	0	0		
56 Land South of Greenaway Lane Warsash	++	0	+	+	++	++	+/-	+/-	0	0		
22 Land to rear of 108-118 Brook Lane, Warsash	++	+/-	+	+/-	+	++	+/-	+/-	0	0		
Segensworth cluster	SA1	SA2	SA3	SA4	SA5	SA6	SA7	SA8	SA9	SA10	S	
76 237 Segensworth Road	++	0	-	+/-	+	++	0	+/-	0	0		
20 Robann Park, Southampton Road, Fareham	++	0	_	+/-	+	++	0	+/-	0	0		
44 Land to the East of Southampton Road, Titchfield	++	0	_	+/-	+	++	0	+/-	0	0		
· · · · · · · · · · · · · · · · · · ·										0		
25 Land at Segensworth Roundabout Portchester Downend cluster	+ SA1	0 SA2	SA3	+/- SA4	+ SA5	++ SA6	0 SA7	+/- SA8	0 SA9	5A10	SA	
09 Land at Downend Road, Portchester	++	+/-	-	++	++	570	+/-	540	0	0		
Site name	SA1	SA2	SA3	SA4	SA5	SA6	SA7	SA8	SA9	SA10	SA	
14 Land at Cranleigh Road, Portchester	++	0	+	+	++	++	+/-	+/-	0	0	-	
Wallington cluster	SA1	SA2	SA3	SA4	SA5	SA6	SA7	SA8	SA9	SA10	S/	
98 Land at Pinks Hill (south-east part)	++	+/-	+	+	++	+/-	+/-	-	0	0		
52 Land at Pinks Hill, Wallington (north-west part)	++	+/-	+	+/-	+	+/-	+/-		0	0		
7 Land at Military Road	++	+/-	+	+	++	+/-	+/-	-	0	0		
Land at North Wallington and Standard Way	++	0	+	+	++	-	-		0	0		
o. SEA Objective	Commentary											
To provide good quality and sustainable housing for all	Significant positiv	Significant positive effect predicted over the medium term. Most site yields likely to exceed the threshold for affordable housing contributions, but overall housing requirement unlikely to be met.										
2 To conserve and enhance built and cultural heritage	Largely neutral ef	Largely neutral effects at the site level, but with a number of uncertainties in relation to sites in close proximity to a conservation area, listed building or other feature of historical importance - particularly										
		Fareham Town Centre and at Wallington. Overall effect will be dependent on the scale, massing and design of development.										
To conserve and enhance the character of the landscape	of these sites for have moderate d	Largely neutral or positive effects at the site level, particularly for sites assessed as having high development capacity in the landscape study (e.g. those in the Warsash - Greenaway Lane cluster) - allocativ of these sites for development will help to reduce development pressure in other, more sensitive parts of the borough. Sites in the Segensworth and Portchester Downend clusters were still considered have moderate development capacity, and so the nature of effects in these locations will be dependant on the scale, massing and design of development. The Warsash Maritime Academy site will requi a scheme of exceptional design quality to overcome landscape constraints. Overall, significant positive effects are predicted over the long term.										
To promote accessibility and encourage travel by sustainable means	Majority of sites a	are sustainably loca	ated which will impro	ove accessibility an	d encourage travel	by sustainable mo	des. Significant po	sitive effect predic	ted.			
To minimise carbon emissions and promote adaptation to climate change			age travel by sustain no increased risk to							oid development	within the	
6 To minimise air, water, light and noise pollution	Predominantly po mitigate the effec	zone and demonstrate that there is no increased risk to life/property in the CCMA. Overall, significant positive effects are predicted over the short and long term. Predominantly positive effects predicted for receptors sensitive to sources of pollution. However, development at the Portchester Downend cluster will require specific layout and design measures to mitigate the effects of onsite historic landfills and SPZ1, and adjacent M27. Sites in the Wallington cluster will all need to take account of potential impacts to the SPZ, while site 324 will also need to address the effects of the nearby M27.										
7 To conserve and enhance biodiversity	Majority of sites of most part this opt	Majority of sites could lead to significant ecological impacts due to proximity to designated sites such as SAC, SPA, Ramsar, SSSI or SINC, other than those in the Segensworth cluster. However, for the most part this option successfully avoids sites with features of known ecological value on site. The Warsash Maritime Academy scheme should aim to avoid losses of priority habitat or impacts to the adjacent SINC/LNR/SSSI/SAC/SPA/Ramsar. Site 324 is believed to be entirely comprised of coastal floodplain grazing marsh priority habitat, so delivering this site without long term ecological impacts with the second se										

7		most part this option successfully avoids sites with features of known ecological value on site. The Warsash Maritime Academy scheme should aim to avoid losses of priority habitat or impacts to the adjacent SINC/LNR/SSSI/SAC/SPA/Ramsar. Site 324 is believed to be entirely comprised of coastal floodplain grazing marsh priority habitat, so delivering this site without long term ecological impacts will be problematic.
8	To conserve and manage natural resources (water, land, minerals, agricultural land, materials)	A range of spatially specific, mixed effects are predicted for this objective. Sites within the existing urban areas are largely expected to result in positive effects for the protection of natural resources by reducing development pressure on countryside sites with greater potential value for agriculture or minerals extraction, but greenfield allocations are likely to lead to some loss of these resources. Sites around the SPZ north-east of Fareham will require specific measures to prevent groundwater pollution. Development of sites in the Wallington cluster are most likely to result in long term negative effects due to the quality of agricultural land in this area, underlying minerals deposits and the SPZ - project proposals will need to demonstrate how land of greatest agricultural value can be preserved and consider whether minerals can be extracted prior to construction.
9	To strengthen the local economy and provide accessible jobs available to residents of the borough	Largely neutral effects at the site level because all sites listed in this option are primarily for new residential development, although short term positive effects via local employment and purchasing during the construction stage are possible.
10	Inierarchy	Largely neutral effects at the site level, but Fareham Town Centre sites are likely to increase footfall, potentially improving vitality and viability of the centre.
11	To create a healthy and safe community	Although none of the site proposals include specific provision of health facilities, most sites are reasonably well located in relation to publicly accessible greenspace while regeneration of brownfield sites may help to improve the perception of public safety. Significant positive effect predicted. The LPR should consider measures to increase accessibility to open space in the Warsash - Greenaway Lane cluster, particularly around Brook Lane, and at Wallington.

Кеу				
++	Likely strong positive effect			
+	Likely positive effect			
0	Neutral/no effect			
-	Likely adverse effect			
	Likely strong adverse effect			
+/-	Uncertain/mixed effects			

Strategic Housing Option 2D Option is based on a Welborne delivery trajectory that delivers approximately 4,000 homes by 2036. This allows for a much more realistic delivery scenario which is most likely to happen on balance of probability, given the evidence. This option delivers approximately 1000 houses fewer at Welborne over the plan period than Option 1. Assumes loss of appeal for Cranleigh Road.

Option aims to maximise brownfield development & the delivery of Welborne, with residual development taking place at 3 greenfield cluster areas, the greenfield site at Cranleigh Road (which is currently subject to a s78 appeal), and a spread of urban fringe sites across borough.



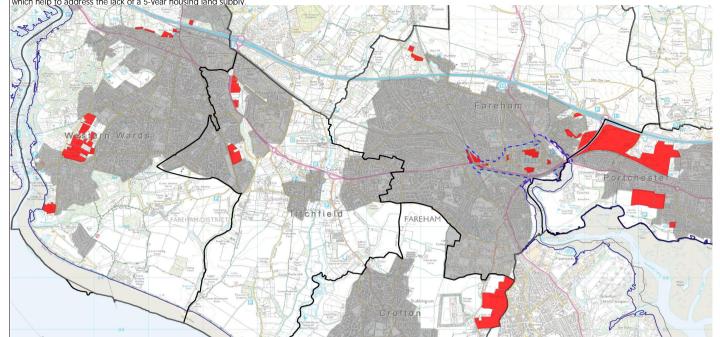
Strategic Option 2D	Quantum
19: Welborne (central trajectory)	3,840
Existing Local Plan Allocations	215
Fareham Town Centre & Warsash Maritime Academy	677
3126: Greenfield Cluster 1 - Warsash Greenaway Lane	700
3128: Greenfield Cluster 2 - Segensworth	400
3127: Greenfield Cluster 3 - Portchester Downend	817
3014: Cranleigh Road, Portchester	120
3052: Land to the East of Furze Court, Wickham Road	13
3032: Moraunt Drive, Portchester	49
3051: Hunts Pond Road, Titchfield Common	38
3118: Land at Hope Lodge	41
3036: Land West of Sovereign Crescent	49
3023: 69 Botley Road, Park Gate	24
3049: Beacon Bottom East, Park Gate	5
1360: Beacon Bottom West, Park Gate	30
3050: Land at Brook Avenue	49
Sub-Total	7,067

	SEA Objective											
ID	Fareham Town Centre & other brownfield sites	SA1	SA2	SA3	SA4	SA5	SA6	SA7	SA8	SA9	SA10	SA11
	Civic Quarter, Fareham	++	+/-	0	++	++	++	+/-	++	0	+	+/-
211	Fareham Railway Station (East)	++	0	0	++	++	++	+/-	+/-	0	+	+
	Station West (Fareham Railway Station)	++	0	0	++	++	++	0	+/-	0	+	+
	Crofton Conservatories, West Street, Fareham	++	0	0	++	++	++	+/-	++	0	+	+
	Market Quay Car Park, Fareham	++	+/-	0	++	++	+	+/-	++	0	+	++
2932	280-282 (UTP), 286 (Church) & 288 (Bruttons Solicitors) West Street,	++	0	0	++	++	++	+/-	++	0	+	+
	Fareham Wykham House School, Fareham	++	,	0	++	++	++	+/-	++	0	+	+
	Delme Court, Fareham	++	0	0	++	++	++	+/-	++	0	+	+
	Trinity Street Car Park, Fareham	++	0	0	++	++		+/-	++	0	+	+
	Magistrates Court, Trinity Street, Fareham		0	0			++	+/-		0		
		++			++	++	++	+/-	++		+	+
3088	Warsash Maritime Academy Warsash Greenaway Lane cluster	++ SA1	+/- SA2	SA3	+/- SA4	SA5	++ SA6	SA7	+/- SA8	0 SA9	0 SA10	+ SA11
1263	Land North of Greenaway Lane	++	0	+	+/-	+	++	+/-	+/-	0	0	+
1382	Land at Brook Lane	++	0	+	+	++	++	+/-	+/-	0	0	
2849	Land East of Brook Lane	++	0	+	+/-	+	++	+/-	+/-	0	0	-
3005	Land south of Greenaway Lane	++	0	+	+	++	++	+/-	+/-	0	0	_
3019	Land East of Brook Lane. Warsash	++	0	+	++	++	++	+/-	+/-	0	0	++
	Land adjacent to 79 Greenaway Lane	++	0	+	+	++	++	+/-	+/-	0	0	+
	Land South of Greenaway Lane Warsash	++	0	+	+	++	++	+/-	+/-	0	0	++
								+/-	+/-	0	0	
3122	Land to rear of 108-118 Brook Lane, Warsash Segensworth cluster	++ SA1	+/- SA2	+ SA3	+/- SA4	+ SA5	++ SA6	+/- SA7	+/- SA8	SA9	SA10	SA11
2976	237 Segensworth Road	++	0	-	+/-	+	++	0	+/-	0	0	+
020	Robann Park, Southampton Road, Fareham	++	0	-	+/-	+	++	0	+/-	0	0	++
044	Land to the East of Southampton Road, Titchfield	++	0	-	+/-	+	++	0	+/-	0	0	++
	Land at Segensworth Roundabout	+	0	-	+/-	+	++	0	+/-	0	0	+
	Portchester Downend cluster	SA1	SA2	SA3	SA4	SA5	SA6	SA7	SA8	SA9	SA10	SA11
3009	Land at Downend Road, Portchester	++	+/-	-	++	++		+/-		0	0	++
	Site name	SA1	SA2	SA3	SA4	SA5	SA6	SA7	SA8	SA9	SA10	SA11
3014	Land at Cranleigh Road, Portchester Urban Fringe sites	++ SA1	0 SA2	+ SA3	+ SA4	++ SA5	++ SA6	+/- SA7	+/- SA8	0 SA9	0 SA10	++ SA11
3052	Land to the East of Furze Court, Wickham Road	5A1	0 0	5A3	5A4	5A5 +/-	SA6	0	548	0 0	0	SATT
	Moraunt Drive (south of Tattershall Cresc.), Portchester	++	0		+/-		++	+/-	++	0	0	
	Land at Hunts Pond Road, Titchfield	++	0	_	+	++	++	0	+/-	0	0	++
	Land at Hope Lodge, Fareham	++	0		++	++	+/-	+/-	+/-	0	0	+
	Land at hope Lodge, ratenant	++	0		+/-		+/-	+/-	+/-	0	0	++
	Land west of 69 Botley Road	++	0		+		+++	+/-	+/-	0	0	+
	Land west of 69 Bottey Road		0	-		++		+/- 0		0	0	+
		+		-	+	++	++		++			
	Land at Beacon Bottom	++	0		+	++	++	0	+/-	0	0	++
	Land at Brook Avenue	++	0	+	+/-	+	++	+/-	+/-	0	0	+
	SEA Objective	Commentary										
1	To provide good quality and sustainable housing for all	Significant positive effect predicted over the short and long term. Most site yields likely to exceed the threshold for affordable housing contributions and overall housing requirement likely to be exceeded Largely neutral effects at the site level, but with a number of uncertainties in relation to sites in close proximity to a conservation area, listed building or other feature of historical importance - particularly in										
2	To conserve and enhance built and cultural heritage	Fareham Town Ce	entre. Overall effec	t will be dependan	t on the scale, mas	sing and design of	f development.				•	
3	To conserve and enhance the character of the landscape	allocation of these considered to hav sites (plus Warsas	Several neutral or positive effects predicted at the site level, particularly for sites assessed as having high development capacity in the landscape study (e.g. those in the Warsash - Greenaway Lane cluster) - allocation of these sites for development will help to reduce development pressure in other, more sensitive parts of the borough. Sites in the Segensworth and Portchester Downend clusters were still considered to have moderate development capacity, and so the nature of effects in these locations will be dependant on the scale, massing and design of development. However, four of the urban fringe sites (plus Warsash Maritime Academy) are constrained by low development potential and will require a scheme of exceptional design quality, while almost none are unconstrained. Overall, mixed effects are predicted over the long term.									
4	To promote accessibility and encourage travel by sustainable means		re sustainably locat	ed which will impro	ove accessibility an	d encourage travel	l by sustainable mo	des, although the u	rban fringe site at	Wickham Road is le	ess sustainably loca	ted. Significar
5	To minimise carbon emissions and promote adaptation to climate change	Majority of sites w								neme will need to av	void development	within the floo
6	To minimise air, water, light and noise pollution	Predominantly po		ted for receptors s	ensitive to sources	of pollution. How	ever, development			and sites 3052, 3118	and 3036 will requ	ire specific lay
	To conserve and enhance biodiversity	Majority of sites c sites. However, fo impacts to the ad	ould lead to signific or the most part this jacent nature conse	cant ecological imp option successfull rvation sites.	acts due to proxim y avoids sites with	ity to designated s features of known	sites such as SAC, S ecological value or	site. The schemes	for sites 3036 and	those in the Segen 1 3088 should aim to	avoid losses of pri	ority habitat c
	To concern and manage not well recovered (water land minorale emissible well	impacts to the adjacent nature conservation sites. A range of spatially specific, mixed effects are predicted for this objective. Sites within the existing urban areas are largely expected to result in positive effects for the protection of natural resources by reducing development pressure on countryside sites with greater potential value for agriculture or minerals extraction, but greenfield allocations are likely to lead to some loss of these resources. Sites										
8	To conserve and manage natural resources (water, land, minerals, agricultural land, materials)		around the SPZ north-east of Fareham will require specific measures to prevent groundwater pollution. Largely neutral effects at the site level because all sites listed in this option are primarily for new residential development, although short term positive effects via local employment and purchasing during									
8	land, materials) To strengthen the local economy and provide accessible jobs available to	around the SPZ neutral ef	orth-east of Fareha fects at the site leve	m will require speci	ific measures to pre	event groundwater	r pollution.	ě				urchasing durir
	land, materials)	around the SPZ n Largely neutral eff the construction s	orth-east of Fareha	m will require speci el because all sites l	ific measures to pro- listed in this option	event groundwater are primarily for n	r pollution. new residential deve	elopment, although	short term positi	ve effects via local e		urchasing durir

Кеу				
++	Likely strong positive effect			
+	Likely positive effect			
0	Neutral/no effect			
-	Likely adverse effect			
	Likely strong adverse effect			
+/-	Uncertain/mixed effects			

Strategic Housing Option 2E Option is based on a Welborne delivery trajectory that delivers approximately 4,000 homes by 2036. This allows for a much more realistic delivery scenario which is most likely to happen on balance of probability, given the evidence. This option delivers approximately 1000 houses fewer at Welborne over the plan period than Option 1. Assumes loss of appeal for Cranleigh Road.

Option aims to maximise brownfield development & the delivery of Welborne, with residual development taking place at 4 greenfield cluster areas, greenfield sites at Cranleigh Road (which is currently subject to a s78 appeal) and Romsey Avenue, and a number of urban fringe sites around Swanwick Station, Titchfield Common, Funtley and Wallington which help to address the lack of a 5-year housing land supply.

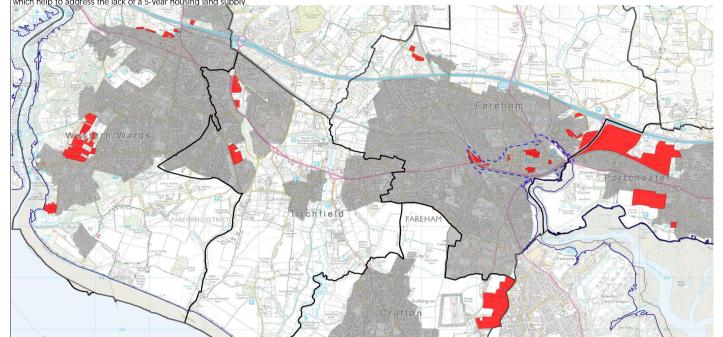


Strategic Option 2E	Quantum
19: Welborne (central trajectory)	3,840
Existing Local Plan Allocations	215
Fareham Town Centre & Warsash Maritime Academy	677
3126: Greenfield Cluster 1 - Warsash Greenaway Lane	700
3128: Greenfield Cluster 2 - Segensworth	400
3127: Greenfield Cluster 3 - Portchester Downend	817
3133: Greenfield Cluster 4 - Newgate Lane South	450
3014: Cranleigh Road, Portchester	120
207: Romsey Avenue, Portchester	228
3032: Moraunt Drive, Portchester	49
3105: Funtley Road North, Fareham	23
3121: Funtley Road South, Fareham	55
1360: Beacon Bottom West, Park Gate	30
3049: Beacon Bottom East, Park Gate	5
3023: 69 Botley Road, Park Gate	24
3073: Land at Addison Road, Park Gate	16
1335: Land at Addison Rd, Sarisbury	13
3103: Land at Rookery Avenue, Whiteley	16
3041: Land at Hunts Pond Road, Titchfield Common	38
1998: Land at Pinks Hill, Fareham	80
1352: Land at Pinks Hill, Fareham	17
27: Military Road, Fareham	26
324: North Wallington Rd and Standard Way	21
Sub-Total	7,860

N.	SEA Objective												
ID	Fareham Town Centre & other brownfield sites	SA1	SA2	SA3	SA4	SA5	SA6	SA7	SA8	SA9	SA10	SA11	
198	Civic Quarter, Fareham	++	+/-	0	++	++	++	+/-	++	0	+	+/-	
211	Fareham Railway Station (East)	++	0	0	++	++	++	+/-	+/-	0	+	+	
212	Station West (Fareham Railway Station)	++	0	0	++	++	++	0	+/-	0	+	+	
1325	Crofton Conservatories, West Street, Fareham	++	0	0	++	++	++	+/-	++	0	+	+	
1425	Market Quay Car Park, Fareham	++	+/-	0	++	++	+	+/-	++	0	+	++	
2932	280-282 (UTP), 286 (Church) & 288 (Bruttons Solicitors) West Street,	++	0	0	++	++	++	+/-	++	0	+	+	
	Fareham Wykham House School, Fareham	++	_	0	++	++	++	+/-	++	0	+	+	
	Delme Court, Fareham	++	0	0	++	++	++	+/-	++	0	+	+	
	Trinity Street Car Park, Fareham	++	0	0	++	++	++	+/-	++	0	+	+	
	Magistrates Court, Trinity Street, Fareham	++	0	0	++	++	++	+/-	++	0	+	+	
	Warsash Maritime Academy	++	+/-		+/-		++	-	+/-	0	0	+	
3088	Warsash Mannine Academy Warsash Greenaway Lane cluster	SA1	SA2	SA3	SA4	SA5	SA6	SA7	SA8	SA9	SA10	SA11	
1263	Land North of Greenaway Lane	++	0	+	+/-	+	++	+/-	+/-	0	0	+	
1382	Land at Brook Lane	++	0	+	+	++	++	+/-	+/-	0	0		
2849	Land East of Brook Lane	++	0	+	+/-	+	++	+/-	+/-	0	0		
3005	Land south of Greenaway Lane	++	0	+	+	++	++	+/-	+/-	0	0		
3019	Land East of Brook Lane, Warsash	++	0	+	++	++	++	+/-	+/-	0	0	++	
3046	Land adjacent to 79 Greenaway Lane	++	0	+	+	++	++	+/-	+/-	0	0	+	
3056		++	0	+	+	++	++	+/-	+/-	0	0	++	
	Land to rear of 108-118 Brook Lane, Warsash	++	+/-	+	+/-	+	++	+/-	+/-	0	0		
5122	Segensworth cluster	SA1	SA2	SA3	SA4	SA5	SA6	SA7	SA8	SA9	SA10	SA11	
2976	237 Segensworth Road	++	0	-	+/-	+	++	0	+/-	0	0	+	
3020	Robann Park, Southampton Road, Fareham	++	0	-	+/-	+	++	0	+/-	0	0	++	
3044	Land to the East of Southampton Road, Titchfield	++	0	-	+/-	+	++	0	+/-	0	0	++	
	Land at Segensworth Roundabout	+	0	_	+/-	+	++	0	+/-	0	0	+	
	Portchester Downend cluster	SA1	SA2	SA3	SA4	SA5	SA6	SA7	SA8	SA9	SA10	SA11	
3009	Land at Downend Road, Portchester	++	+/-	-	++	++		+/-		0	0	++	
	Newgate Lane South cluster	SA1	SA2	SA3	SA4	SA5	SA6	SA7	SA8	SA9	SA10	SA11	
3002	Land East of Newgate Lane South (A), Fareham	++	0		-	+/-	++	0	-	0	0		
3028	Copps Field, East of Newgate Lane, Fareham	++	0		+/-	+	++	+/-	+/-	0	0	+	
3057	Land east of Newgate Lane, Fareham	++	0		+/-	+	++	+/-	+/-	0	0	+	
3014	Site name Land at Cranleigh Road, Portchester	SA1	SA2 0	SA3 +	SA4 +	SA5	SA6	SA7 +/-	SA8 +/-	SA9 0	SA10 0	SA11 ++	
	South of Romsey Avenue, Portchester	++	0		+	++	++	+/-	+/-	0	0	++	
207	Urban Fringe (5yr supply) sites	SA1	SA2	+ SA3	+ SA4	SA5	SA6	+/- SA7	SA8	SA9	SA10	5A11	
3032	Moraunt Drive (south of Tattershall Cresc.), Portchester	++	0		+/-	+	++	+/-	++	0	0	-	
3105	Land North of Funtley Road	++	0		-	+/-	++	0	+/-	0	0	+	
3121	Land South of Funtley Road, Fareham	++	0		-	+/-	++	-	+/-	0	0	+/-	
3023	Land west of 69 Botley Road	++	0	-	+	++	++	+/-	+/-	0	0	+	
3049	Land at 14 Beacon Bottom	+	0	-	+	++	++	0	++	0	0	+	
1360	Land at Beacon Bottom	++	0	-	+	++	++	0	+/-	0	0	++	
3103	Land at Rookery Avenue / 112 Botley Road	+	0	+	+	++	+/-	0	+/-	0	0	+	
3073	Land at Addison Road	++	0	-	+	++	++	0	+/-	0	0		
	Land at Addison Road	+	0	-	++	++	++	0	+/-	0	0	+	
	Land at Hunts Pond Road, Titchfield	++	0	-	+	++	++	0	+/-	0	0	++	
	Land at Pinks Hill (south-east part)	++	+/-	+	+	++	+/-	+/-		0	0	+	
	Land at Pinks Hill, Wallington (north-west part)	++	+/-	+	+/-	+	+/-	+/-		0	0		
27	Land at Military Road	++	+/-	+	+	++	+/-	+/-		0	0	+	
324	Land at Wintel Floor	++	0	+	+	++	-			0	0		
024													

Strategic Housing Option 2E Option is based on a Welborne delivery trajectory that delivers approximately 4,000 homes by 2036. This allows for a much more realistic delivery scenario which is most likely to happen on balance of probability, given the evidence. This option delivers approximately 1000 houses fewer at Welborne over the plan period than Option 1. Assumes loss of appeal for Cranleigh Road.

Option aims to maximise brownfield development & the delivery of Welborne, with residual development taking place at 4 greenfield cluster areas, greenfield sites at Cranleigh Road (which is currently subject to a s78 appeal) and Romsey Avenue, and a number of urban fringe sites around Swanwick Station, Titchfield Common, Funtley and Wallington which help to address the lack of a 5-vear housing land supply.



Strategic Option 2E	Quantum
19: Welborne (central trajectory)	3,840
Existing Local Plan Allocations	215
Fareham Town Centre & Warsash Maritime Academy	677
3126: Greenfield Cluster 1 - Warsash Greenaway Lane	700
3128: Greenfield Cluster 2 - Segensworth	400
3127: Greenfield Cluster 3 - Portchester Downend	817
3133: Greenfield Cluster 4 - Newgate Lane South	450
3014: Cranleigh Road, Portchester	120
207: Romsey Avenue, Portchester	228
3032: Moraunt Drive, Portchester	49
3105: Funtley Road North, Fareham	23
3121: Funtley Road South, Fareham	55
1360: Beacon Bottom West, Park Gate	30
3049: Beacon Bottom East, Park Gate	5
3023: 69 Botley Road, Park Gate	24
3073: Land at Addison Road, Park Gate	16
1335: Land at Addison Rd, Sarisbury	13
3103: Land at Rookery Avenue, Whiteley	16
3041: Land at Hunts Pond Road, Titchfield Common	38
1998: Land at Pinks Hill, Fareham	80
1352: Land at Pinks Hill, Fareham	17
27: Military Road, Fareham	26
324: North Wallington Rd and Standard Way	21
Sub-Total	7,860

			SEA ODJECTIVE
N	lo.	SEA Objective	Commentary
	1	To provide good quality and sustainable housing for all	Significant positive effect predicted over the short and long term. Most site yields likely to exceed the threshold for affordable housing contributions and overall housing requirement likely to be exceeded.
:	2	To conserve and enhance built and cultural heritage	Largely neutral effects at the site level, but with a number of uncertainties in relation to sites in close proximity to a conservation area, listed building or other feature of historical importance - particularly in Fareham Town Centre and at Wallington. Overall effect will be dependent on the scale, massing and design of development.
:	3	To conserve and enhance the character of the landscape	Several neutral or positive effects predicted at the site level, particularly for sites assessed as having high development capacity in the landscape study (e.g. those in the Warsash - Greenaway Lane cluster) - allocation of these sites for development will help to reduce development pressure in other, more sensitve parts of the borough. Sites in the Segensworth and Portchester Downend clusters were still considered to have modeate development capacity, and so the nature of effects in these locations will be dependant on the scale, massing and design of development. However, three of the urban fringe sites and all of the Newgate Lane South sites (plus Warsash Maritime Academy) are constrained by low development potential and will require a scheme of exceptional design quality. Overall, mixed effects are predicted over the long term.
	4	To promote accessibility and encourage travel by sustainable means	Majority of sites are sustainably located which will improve accessibility and encourage travel by sustainable modes, although the urban fringe sites at Funtley Road and Newgate Lane South are less sustainably located. Significant positive effect predicted.
	5	To minimise carbon emissions and promote adaptation to climate change	Majority of sites will help to encourage travel by sustainable modes and/or are located in areas of low flood risk. The Warsash Maritime Academy scheme will need to avoid development within the flood zone and demonstrate that there is no increased risk to life/property in the CCMA. Overall, significant positive effects are predicted over the short and long term.
(6	To minimise air, water, light and noise pollution	Predominantly positive effects predicted for receptors sensitive to sources of pollution. However, development at the Portchester Downend cluster and sites 3103, 1998, 1352 and 27 will require specific layout and design measures to mitigate the effects of onsite historic landfills and SPZ1, and nearby M27.
	7	To conserve and enhance biodiversity	Majority of sites could lead to significant ecological impacts due to proximity to designated sites such as SAC, SPA, Ramsar, SSSI or SINC, other than those in the Segensworth cluster and some urban fringe sites. However, for the most part this option successfully avoids sites with features of known ecological value on site. The schemes for sites 3121 and 3088 should aim to avoid losses of priority habitat or impacts to the adjacent nature conservation sites. Site 324 is believed to be entirely comprised of coastal floodplain grazing marsh priority habitat, so delivering this site without long term ecological lineacts will be problematic.
1	8	To conserve and manage natural resources (water, land, minerals, agricultural land, materials)	A range of spatially specific, mixed effects are predicted for this objective. Sites within the existing urban areas are largely expected to result in positive effects for the protection of natural resources by reducing development pressure on countryside sites with greater potential value for agriculture or minerals extraction, but greenfield allocations are likely to lead to some loss of these resources. Sites around the SPZ north-east of Fareham will require specific measures to prevent groundwater pollution. Development of sites in the Wallington cluster are most likely to result in long term negative effects due to the quality of agricultural land in this area, underlying minerals deposits and the SPZ - project proposals will need to demonstrate how land of greatest agricultural value can be preserved and consider whether minerals can be extracted prior to construction.
(9	To strengthen the local economy and provide accessible jobs available to residents of the borough	Largely neutral effects at the site level because all sites listed in this option are primarily for new residential development, although short term positive effects via local employment and purchasing during the construction stage are possible.
1	0	To enhance the vitality and viability of centres and respect the settlement hierarchy	Largely neutral effects at the site level, but Fareham Town Centre sites are likely to increase footfall, potentially improving vitality and viability of the centre.
1	1	To create a healthy and safe community	Although none of the site proposals include specific provision of health facilities, most sites are reasonably well located in relation to public accessible greenspace while regeneration of brownfield sites may help to improve the perception of public safety. Significant positive effect predicted. The plan should consider measures to increase accessibility to open space in the Warsash - Greenaway Lane cluster, particularly around Brook Lane, and at Wallington.

EA Obio

кеу	
++	Likely strong positive effect
+	Likely positive effect
0	Neutral/no effect
-	Likely adverse effect
	Likely strong adverse effect
+/-	Uncertain/mixed effects



Strategic Housing Option 2F

Option is based on a Welborne delivery trajectory that delivers approximately 4,000 homes by 2036. This allows for a much more realistic delivery scenario which is most likely to happen on balance of probability, given the evidence. This option delivers approximately 1000 houses fewer at Welborne over the plan period than Option 1. Assumes loss of appeal for Cranleigh Road.

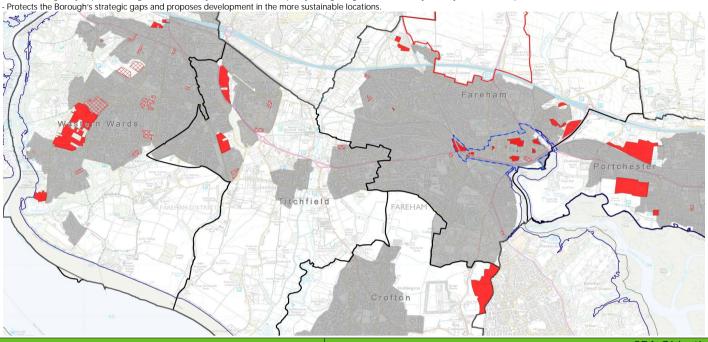
Option aims to maximise brownfield development & the delivery of Welborne, with residual development taking place at 3 greenfield cluster areas, greenfield sites at Cranleigh Road (which is currently subject to a s78 appeal), Romsey Avenue and Portchester Downend, and a number of urban fringe sites around Swanwick Station, Titchfield Common, Funtley and Wallington which help to address the lack of a 5-year housing land supply.

With both cluster and early delivery sites, this Development Strategy:

Improves early and overall housing delivery by diversifying site supply;
By allocating smaller sites, it improves the likelihood of early delivery and ensuring a 5-Year Housing Land Supply (5YHLS);
By allocating cluster sites, it further assists the 5YHLS position and ensures continued development over the medium-term of the Plan period; and - Welborne/Regeneration sites will aid delivery throughout the medium to long-term Plan period.

- Weldonie/Regeneration sites will all delivery throughout the medium to only term han period.
- Different sizes of site, in accordance with the Housing White Paper;
- A more diverse range of sites, and potentially a broader range of housing products;
- Both brown-field and green-field locations; and
- Contributes to the housing land supply within both the Portsmouth Housing Market Area and the Southampton Housing Market Area.
- Contributes to the housing land supply within both the Portsmouth Housing Market Area and the Southampton Housing Market Area.

Overall the Development Strategy: - Still prevents coalescence of settlements and uncontrolled urban sprawl; - Contributes greatly to place-making and sustainability in line with national policy (recognising the need for early delivery and overall requirements until 2036); and



Strategic Option 2F	Quantum
19: Welborne (central trajectory)	3,840
Existing Local Plan Allocations	215
21: Fareham Town Centre - Regeneration & Intensification	577
3088: Warsash Maritime Academy	100
3126: Greenfield Cluster 1 - Warsash Greenaway Lane	700
3128: Greenfield Cluster 2 - Segensworth	400
3133: Greenfield Cluster 3 - Newgate Lane South	475
3030: Land East of Downend Road, Portchester	350
3014: Cranleigh Road, Portchester	120
207: Romsey Avenue, Portchester	228
3032: Moraunt Drive, Portchester	49
3105: Funtley Road North, Fareham	23
3121: Funtley Road South, Fareham	55
1360: Beacon Bottom West, Park Gate	30
3049: Beacon Bottom East, Park Gate	5
3023: 69 Botley Road, Park Gate	24
3051: Land at Hunts Pond Road, Titchfield Common	38
1998: Land at Pinks Hill, Fareham	80
1352: Land at Pinks Hill, Fareham	17
27: Military Road, Fareham	26
324: North Wallington Rd and Standard Way	21
1056: Hampshire Rose Fareham	18
Sub-Total	7,391

	SEA Objective											
ID	Fareham Town Centre & other brownfield sites	SA1	SA2	SA3	SA4	SA5	SA6	SA7	SA8	SA9	SA10	SA11
87	280-282 (UTP) West Street, Fareham	++	0	0	++	++	++	+/-	++	0	+	-
198	Civic Quarter, Fareham	++	+/-	0	++	++	++	+/-	++	0	+	+/-
211	Fareham Railway Station (East)	++	0	0	++	++	++	+/-	+/-	0	+	+
212	Station West (Fareham Railway Station)	++	0	0	++	++	++	0	+/-	0	+	+
1325	Crofton Conservatories, West Street, Fareham	++	0	0	++	++	++	+/-	++	0	+	+
1425	Market Quay Car Park, Fareham	++	+/-	0	++	++	+	+/-	++	0	+	++
2826	Lysses Car Park, Fareham	++	+/-	0	++	+/-	+	+/-	+	0	+	++
2942	Wykham House School, Fareham	++	-	0	++	++	++	+/-	++	0	+	+
2956	Delme Court, Fareham	++	0	0	++	++	++	+/-	++	0	+	+
3070	Magistrates Court, Trinity Street, Fareham	++	0	0	++	++	++	+/-	++	0	+	+
1056	The Hampshire Rose, Highlands Road	++	0	0	++	++	++	0	++	0	0	++
3088	Warsash Maritime Academy	++	+/-		+/-		++	-	+/-	0	0	+
	Warsash Greenaway Lane cluster	SA1	SA2	SA3	SA4	SA5	SA6	SA7	SA8	SA9	SA10	SA11
1263	Land North of Greenaway Lane	++	0	+	+/-	+	++	+/-	+/-	0	0	+
1382	Land at Brook Lane	++	0	+	+	++	++	+/-	+/-	0	0	-
2849	Land East of Brook Lane	++	0	+	+/-	+	++	+/-	+/-	0	0	-
3005	Land south of Greenaway Lane	++	0	+	+	++	++	+/-	+/-	0	0	
3019	Land East of Brook Lane, Warsash	++	0	+	++	++	++	+/-	+/-	0	0	++
3046	Land adjacent to 79 Greenaway Lane	++	0	+	+	++	++	+/-	+/-	0	0	+
3056	Land South of Greenaway Lane Warsash	++	0	+	+	++	++	+/-	+/-	0	0	++
3122	Land to rear of 108-118 Brook Lane, Warsash	++	+/-	+	+/-	+	++	+/-	+/-	0	0	
	Segensworth cluster	SA1	SA2	SA3	SA4	SA5	SA6	SA7	SA8	SA9	SA10	SA11
2976	237 Segensworth Road	++	0	-	+/-	+	++	0	+/-	0	0	+
3020	Robann Park, Southampton Road, Fareham	++	0	-	+/-	+	++	0	+/-	0	0	++
3044	Land to the East of Southampton Road, Titchfield	++	0	-	+/-	+	++	0	+/-	0	0	++
3125	Land at Segensworth Roundabout	+	0	-	+/-	+	++	0	+/-	0	0	+
	Newgate Lane South cluster	SA1	SA2	SA3	SA4	SA5	SA6	SA7	SA8	SA9	SA10	SA11
3002	Land East of Newgate Lane South (A), Fareham	++	0		-	+/-	++	0	-	0	0	-
3028	Copps Field, East of Newgate Lane, Fareham	++	0		+/-	+	++	+/-	+/-	0	0	+
3057	Land east of Newgate Lane, Fareham	++	0		+/-	+	++	+/-	+/-	0	0	+
0005	Site name	SA1	SA2	SA3	SA4	SA5	SA6	SA7	SA8	SA9	SA10	SA11
	Land East of Downend Road, Portchester	++	+/-	-	+	++	-	+/-		0	0	++
	Land at Cranleigh Road, Portchester	++	0	+	+	++	++	+/-	+/-	0	0	++
207	South of Romsey Avenue, Portchester Urban Fringe (5yr supply) sites	++ SA1	0 SA2	+ SA3	+ SA4	++ SA5	++ SA6	+/- SA7	- SA8	0 SA9	0 SA10	++ SA11
3105	Land North of Funtley Road, Fareham	++	0		-	+/-	++	0	+/-	0	0	+
	Land South of Funtley Road, Fareham	++	0			+/-	++	-	+/-	0	0	+/-
-	Land west of 69 Botley Road, Park Gate	++	0		+	++	++	+/-	+/-	0	0	+
	Land at 14 Beacon Bottom, Park Gate	+	0	-	+	++	++	0	++	0	0	+
	Land at Beacon Bottom, Park Gate	++	0	_	+	++	++	0	+/-	0	0	++
	Land at Hunts Pond Road, Titchfield Common	++	0	-	+	++	++	0	+/-	0	0	++
	Land at Pinks Hill (south-east part), Fareham	++	+/-	+	+	++	+/-	+/-		0	0	+
	Land at Pinks Hill, Wallington (north-west part), Fareham	++	+/-	+	+/-	+	+/-	+/-		0	0	
27	Land at Military Road, Fareham	++	+/-	+	+	++	+/-	+/-		0	0	+
	Land at Winter Wallington and Standard Way, Fareham	++	0	+	+	++	-	-		0	0	
	Moraunt Drive (south of Tattershall Cresc.), Portchester	++	0	+	+ +/-		++	+/-	++	0	0	
3032			Ū			+			· · · · ·	Ū	U	

Strategic Housing Option 2F

Option is based on a Welborne delivery trajectory that delivers approximately 4,000 homes by 2036. This allows for a much more realistic delivery scenario which is most likely to happen on balance of probability, given the evidence. This option delivers approximately 1000 houses fewer at Welborne over the plan period than Option 1. Assumes loss of appeal for Cranleigh Road.

Option aims to maximise brownfield development & the delivery of Welborne, with residual development taking place at 3 greenfield cluster areas, greenfield sites at Cranleigh Road (which is currently subject to a s78 appeal), Romsey Avenue and Portchester Downend, and a number of urban fringe sites around Swanwick Station, Titchfield Common, Funtley and Wallington which help to address the lack of a 5-year housing land supply.

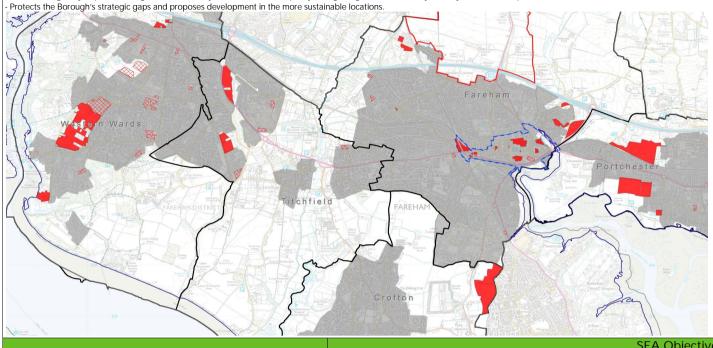
With both cluster and early delivery sites, this Development Strategy:

Improves early and overall housing delivery by diversifying site supply;
By allocating smaller sites, it improves the likelihood of early delivery and ensuring a 5-Year Housing Land Supply (5YHLS);
By allocating cluster sites, it further assists the 5YHLS position and ensures continued development over the medium-term of the Plan period; and - Welborne/Regeneration sites will aid delivery throughout the medium to long-term Plan period.

This range of sites offers: - Different sizes of site, in accordance with the Housing White Paper;

A more diverse range of sites, and potentially a broader range of housing products;
Both brown-field and green-field locations; and
Contributes to the housing land supply within both the Portsmouth Housing Market Area and the Southampton Housing Market Area.

Overall the Development Strategy: - Still prevents coalescence of settlements and uncontrolled urban sprawl; - Contributes greatly to place-making and sustainability in line with national policy (recognising the need for early delivery and overall requirements until 2036); and



Strategic Option 2F	Quantum
19: Welborne (central trajectory)	3,840
Existing Local Plan Allocations	215
21: Fareham Town Centre - Regeneration & Intensification	577
3088: Warsash Maritime Academy	100
3126: Greenfield Cluster 1 - Warsash Greenaway Lane	700
3128: Greenfield Cluster 2 - Segensworth	400
3133: Greenfield Cluster 3 - Newgate Lane South	475
3030: Land East of Downend Road, Portchester	350
3014: Cranleigh Road, Portchester	120
207: Romsey Avenue, Portchester	228
3032: Moraunt Drive, Portchester	49
3105: Funtley Road North, Fareham	23
3121: Funtley Road South, Fareham	55
1360: Beacon Bottom West, Park Gate	30
3049: Beacon Bottom East, Park Gate	5
3023: 69 Botley Road, Park Gate	24
3051: Land at Hunts Pond Road, Titchfield Common	38
1998: Land at Pinks Hill, Fareham	80
1352: Land at Pinks Hill, Fareham	17
27: Military Road, Fareham	26
324: North Wallington Rd and Standard Way	21
1056: Hampshire Rose Fareham	18
Sub-Total	7,391

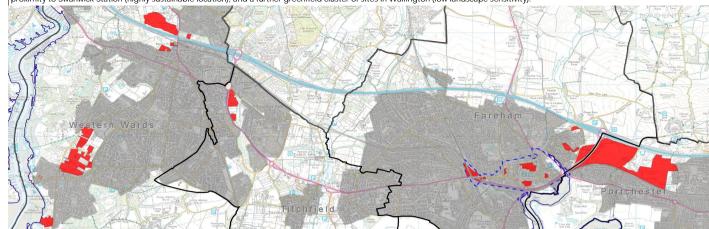
		SEA Objective
No.	SEA Objective	Commentary
1	To provide good quality and sustainable housing for all	Significant positive effect predicted over the short and long term. Most site yields likely to exceed the threshold for affordable housing contributions and overall housing requirement likely to be met.
2	To conserve and enhance built and cultural heritage	Largely neutral effects at the site level, but with a number of uncertainties in relation to sites in close proximity to a conservation area, listed building or other feature of historical importance - particularly in Fareham Town Centre and at Wallington. Overall effect will be dependant on the scale, massing and design of development.
3	To conserve and enhance the character of the landscape	Several neutral or positive effects predicted at the site level, particularly for sites in Fareham Town Centre and those assessed as having high development capacity in the landscape study (e.g. in the Warsash - Greenaway Lane cluster and around Wallington) - allocation of these sites for development will help to reduce development pressure in other, more sensitve parts of the borugh. Sites in the Segensworth cluster and around Swanwick station were still considered to have moderate development capacity, and so the nature of effects in these locations will be dependant on the scale, massing and design of development. However, the urban fringe sites at Funtley Road, Park Gate, Titchfield Common and all of the Newgate Lane South sites (plus Warsash Maritime Academy and Moraunt Drive) are constrained by lower development potential and will require a scheme of exceptional design quality. Overall, mixed effects are predicted over the long term.
4	To promote accessibility and encourage travel by sustainable means	Majority of sites are sustainably located which will improve accessibility and encourage travel by sustainable modes, although the urban fringe sites at Funtley Road and Newgate Lane South are less sustainably located. Significant positive effect predicted.
5	To minimise carbon emissions and promote adaptation to climate change	Majority of sites will help to encourage travel by sustainable modes and/or are located in areas of low flood risk. The Warsash Maritime Academy scheme will need to avoid development within the flood zone and demonstrate that there is no increased risk to life/property in the CCMA. Overall, significant positive effects are predicted over the short and long term.
6	To minimise air, water, light and noise pollution	Predominantly positive effects predicted for receptors sensitive to sources of pollution. However, development at sites 3130, 1998, 1352 and 27 will require specific layout and design measures to mitigate the effects of onsite historic landfills and SPZ1, and nearby M27.
7	To conserve and enhance biodiversity	Majority of sites could lead to significant ecological impacts due to proximity to designated sites such as SAC, SPA, Ramsar, SSSI or SINC, other than those in the Segensworth cluster and around Swanwick station. However, for the most part this option successfully avoids sites with features of known ecological value on site. The schemes for sites 3121 and 3088 should aim to avoid losses of priority habitat or impacts to the adjacent nature conservation sites. Site 324 is believed to be entirely comprised of coastal floodplain grazing marsh priority habitat, so delivering this site without long term ecological impacts will be problematic.
8	To conserve and manage natural resources (water, land, minerals, agricultural land, materials)	A range of spatially specific, mixed effects are predicted for this objective. Sites within the existing urban areas are largely expected to result in positive effects for the protection of natural resources by reducing development pressure on countryside sites with greater potential value for agriculture or minerals extraction, but greenfield allocations are likely to lead to some loss of these resources. Sites around the SPZ north-east of Fareham will require specific measures to prevent groundwater pollution. Development of sites around Wallington is most likely to result in long term negative effects due to the good quality of soils and potential for agricultural productivity in this area, underlying minerals deposits and the SPZ - project proposals will need to demonstrate how land of greatest agricultural value can be preserved and consider whether minerals can be extracted prior to construction.
9	To strengthen the local economy and provide accessible jobs available to residents of the borough	Largely neutral effects at the site level because all sites listed in this option are primarily for new residential development, although short term positive effects via local employment and purchasing during the construction stage are possible.
10	To enhance the vitality and viability of centres and respect the settlement hierarchy	Largely neutral effects at the site level, but Fareham Town Centre sites are likely to increase footfall, potentially improving vitality and viability of the centre.
11	To create a healthy and safe community	Although none of the site proposals include specific provision of health facilities, most sites are reasonably well located in relation to public accessible greenspace while regeneration of brownfield sites may help to improve the perception of public safety. Significant positive effect predicted. The plan should consider measures to increase accessibility to open space in the Warsash - Greenaway Lane cluster, particularly around Brook Lane, and at Wallington, while opportunities to offset the partial loss at Commodore Park (Moraunt Drive) should also be explored.

K	ley						
	++	Likely strong positive effect					
	+ Likely positive effect						
	0 Neutral/no effect						
	-	Likely adverse effect					
		Likely strong adverse effect					
	+/-	Uncertain/mixed effects					



Strategic Housing Option 3A Option is based on a Welborne delivery trajectory that delivers approximately 4,000 homes by 2036. This allows for a much more realistic delivery scenario which is most likely to happen on balance of probability, given the evidence. This option delivers approximately 1000 houses fewer at Welborne over the plan period than Option 1. Assumes appeal for Cranleigh Road is won.

Option aims to maximise brownfield development & the delivery of Welborne, with residual development taking place at 3 greenfield cluster areas, a cluster of small sites in close proximity to Swanwick Station (highly sustainable location), and a further greenfield cluster of sites in Wallington (low landscape sensitivity).



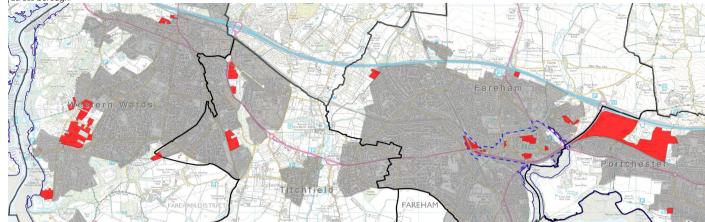
Strategic Option 3A	Quantum
19: Welborne (central trajectory)	3,840
Existing Local Plan Allocations	215
Fareham Town Centre & Warsash Maritime Academy	677
3126: Greenfield Cluster 1 - Warsash Greenaway Lane	700
3128: Greenfield Cluster 2 - Segensworth	400
3127: Greenfield Cluster 3 - Portchester Downend	817
3117: Land at Rookery Farm, Botley Road, Swanwick	75
3023: 69 Botley Road, Park Gate	24
3049: Beacon Bottom East, Park Gate	5
1360: Beacon Bottom West, Park Gate	30
3103: Land at Rookery Avenue, Swanwick	16
1998: Land at Pinks Hill	80
1352: Land at Pinks Hill (small)	17
27: Military Road, Wallington	26
324: North Wallington Rd and Standard Way	21
Sub-Total	6,943

B		Carrier Carrier	FAREHAM	An and a second second	Convertia Garcia	Cons Rev Constant						
	Faraham Town Contro & other brownfield sites	SEA Objective SA4 SA5 SA6 SA7 SA8 SA9 SA10 SA11										
ID 198	Fareham Town Centre & other brownfield sites Civic Quarter, Fareham	SA1	SA2 +/-	SA3 0	5A4	5A5	5A6	5A7 +/-	5A8	0 0	5A10 +	5ATT +/-
			0									
211	Fareham Railway Station (East)	++		0	++	++	++	+/-	+/-	0	+	+
212	Station West (Fareham Railway Station)	++	0	0	++	++	++	0	+/-	0	+	+
1325	Crofton Conservatories, West Street, Fareham	++	0	0	++	++	++	+/-	++	0	+	+
1425	Market Quay Car Park, Fareham 280-282 (UTP), 286 (Church) & 288 (Bruttons Solicitors) West Street,	++	+/-	0	++	++	+	+/-	++	0	+	++
2932	Fareham	++	0	0	++	++	++	+/-	++	0	+	+
2942	Wykham House School, Fareham	++	-	0	++	++	++	+/-	++	0	+	+
2956	Delme Court, Fareham	++	0	0	++	++	++	+/-	++	0	+	+
3063	Trinity Street Car Park, Fareham	++	0	0	++	++	++	+/-	++	0	+	+
3070	Magistrates Court, Trinity Street, Fareham	++	0	0	++	++	++	+/-	++	0	+	+
3088	Warsash Maritime Academy	++	+/-		+/-		++	-	+/-	0	0	+
	Warsash Greenaway Lane cluster	SA1	SA2	SA3	SA4	SA5	SA6	SA7	SA8	SA9	SA10	SA11
1263	Land North of Greenaway Lane	++	0	+	+/-	+	++	+/-	+/-	0	0	+
1382	Land at Brook Lane	++	0	+	+	++	++	+/-	+/-	0	0	-
2849	Land East of Brook Lane	++	0	+	+/-	+	++	+/-	+/-	0	0	-
3005	Land south of Greenaway Lane	++	0	+	+	++	++	+/-	+/-	0	0	
3019	Land East of Brook Lane, Warsash	++	0	+	++	++	++	+/-	+/-	0	0	++
	Land adjacent to 79 Greenaway Lane	++	0	+	+	++	++	+/-	+/-	0	0	+
	Land South of Greenaway Lane Warsash	++	0	+	+	++	++	+/-	+/-	0	0	++
3122	Land to rear of 108-118 Brook Lane, Warsash Segensworth cluster	++ SA1	+/- SA2	+ SA3	+/- SA4	+ SA5	++ SA6	+/- SA7	+/- SA8	0 SA9	0 SA10	- SA11
2976	237 Segensworth Road	++	0	-	+/-	+	++	0	+/-	0	0	+
	Robann Park, Southampton Road, Fareham	++	0		+/-		++	0	+/-	0	0	++
	Land to the East of Southampton Road, Titchfield	++	0	-	+/-	+	++	0	+/-	0	0	++
3125	Land at Segensworth Roundabout Portchester Downend cluster	+ SA1	0 SA2	SA3	+/- SA4	+ SA5	++ SA6	0 SA7	+/- SA8	0 SA9	0 SA10	+ SA11
3009	Land at Downend Road, Portchester	++	+/-	545	++	5A5	340	+/-	546	0	0	++
0007	Swanwick Station cluster	SA1	SA2	SA3	SA4	SA5	SA6	SA7	SA8	SA9	SA10	SA11
3117	Land at Rookery Farm, Botley Road, Swanwick	++	0	+	+	++	+/-	+/-	-	0	0	++
3023	Land west of 69 Botley Road	++	0	-	+	++	++	+/-	+/-	0	0	+
3049	Land at 14 Beacon Bottom	+	0	-	+	++	++	0	++	0	0	+
1360	Land at Beacon Bottom	++	0	_	+	++	++	0	+/-	0	0	++
	Land at Rookery Avenue / 112 Botley Road	+	0	+	+	++	+/-	0	+/-	0	0	+
	Wallington cluster	SA1	SA2	SA3	SA4	SA5	SA6	SA7	SA8	SA9	SA10	SA11
1998	Land at Pinks Hill (south-east part)	++	+/-	+	+	++	+/-	+/-		0	0	+
1352	Land at Pinks Hill, Wallington (north-west part)	++	+/-	+	+/-	+	+/-	+/-		0	0	-
27	Land at Military Road	++	+/-	+	+	++	+/-	+/-		0	0	+
324	Land at North Wallington and Standard Way	++	0	+	+	++				0	0	
No.	SEA Objective	Commentary										
1	To provide good quality and sustainable housing for all		e effect predicted o	over the short and	long term Most si	te vields likely to o	xceed the threshold	for affordable bou	sing contributions	and overall bousin	a requirement like	v to be met
		· ·	fects at the site leve		·				•		· ·	
2	To conserve and enhance built and cultural heritage	Fareham Town C	entre and at Walling	gton. Overall effect	t will be dependan	t on the scale, mas	ssing and design of	development.				
3	To conserve and enhance the character of the landscape	of these sites for	positive effects at t development will he	elp to reduce deve	lopment pressure i	n other, more sens	sitive parts of the bo	orough. Sites in the	Segensworth, Por	rtchester Downend	and Swanwick Stat	ion clusters were
5			have moderate de require a scheme o									Maritime
4	To promote accessibility and encourage travel by sustainable means	Majority of sites a	re sustainably locat	ed which will impr	ove accessibility an	d encourage travel	l by sustainable mo	des. Significant po	sitive effect predic	ted.		
5	To minimise carbon emissions and promote adaptation to climate change		vill help to encourage								roid development v	within the flood
		Predominantly po	strate that there is n positive effects predic	ted for receptors	sensitive to sources	of pollution. How	ever, development	at Rookery Farm/A	venue (Swanwick)	and the Portcheste		
6	To minimise air, water, light and noise pollution		d design measures t tial impacts to the S					fects of onsite histo	ric landfills and SF	PZ1. Sites in the Wa	llington cluster will	all need to take
-	T	Majority of sites c	ould lead to signific station. However,	ant ecological imp	pacts due to proxim	nity to designated s	sites such as SAC, S					
7	To conserve and enhance biodiversity	losses of priority h	nabitat or impacts to necological impacts	the adjacent SIN	C/LNR/SSSI/SAC/S							
		A range of spatia	lly specific, mixed ef ment pressure on c	fects are predicted	d for this objective.							
8	To conserve and manage natural resources (water, land, minerals, agricultural land, materials)	around the SPZ n	orth-east of Farehar	n will require spec	ific measures to pre	event groundwater	pollution. Develop	oment of sites in the	e Wallington cluste	er are most likely to	result in long term	negative effects
	To strengthen the local economy and provide accessible jobs available to	consider whether	minerals can be ext fects at the site leve	tracted prior to co	nstruction.						•	
9	To enhance the vitality and viability of centres and respect the settlement	the construction s	stage are possible.									
10	To enhance the vitality and viability of centres and respect the settlement hierarchy	3	fects at the site leve			9		, ,	,			brounfield
11	To create a healthy and safe community	may help to impre	f the site proposals ove the perception	of public safety. S	ignificant positive e							
	1	cluster, particular	ly around Brook Lar	ie, and at Wallingt	on.							

Кеу	
++	Likely strong positive effect
+	Likely positive effect
0	Neutral/no effect
-	Likely adverse effect
	Likely strong adverse effect
+/-	Uncertain/mixed effects

Strategic Housing Option 3B Option is based on a Welborne delivery trajectory that delivers approximately 4,000 homes by 2036. This allows for a much more realistic delivery scenario which is most likely to happen on balance of probability, given the evidence. This option delivers approximately 1000 houses fewer at Welborne over the plan period than Option 1. Assumes appeal for Cranleigh Road is won.

Option aims to maximise brownfield development & the delivery of Welborne, with residual development taking place at 3 greenfield cluster areas, and a spread of urban fringe sites across borough.



Strategic Option 3B	Quantum
19: Welborne (central trajectory)	3,840
Existing Local Plan Allocations	215
Fareham Town Centre & Warsash Maritime Academy	677
3126: Greenfield Cluster 1 - Warsash Greenaway Lane	700
3128: Greenfield Cluster 2 - Segensworth	400
3127: Greenfield Cluster 3 - Portchester Downend	817
3052: Land to the East of Furze Court, Wickham Road	13
27: Military Road, Wallington	26
3032: Moraunt Drive, Portchester	49
3051: Hunts Pond Road, Titchfield Common	38
3118: Land at Hope Lodge	41
3036: Land West of Sovereign Crescent	49
3050: Land at Brook Avenue	49
3023: 69 Botley Road, Park Gate	24
3049: Beacon Bottom East, Park Gate	5
1360: Beacon Bottom West, Park Gate	30
Sub-Total	6,973

		named in the case of a second in			1) al and	S	EA Objectiv	/e				
ID	Fareham Town Centre & other brownfield sites	SA1	SA2	SA3	SA4	SA5	SA6	SA7	SA8	SA9	SA10	SA11
198	Civic Quarter, Fareham	++	+/-	0	++	++	++	+/-	++	0	+	+/-
211	Fareham Railway Station (East)	++	0	0	++	++	++	+/-	+/-	0	+	+
212	Station West (Fareham Railway Station)	++	0	0	++	++	++	0	+/-	0	+	+
325	Crofton Conservatories, West Street, Fareham	++	0	0	++	++	++	+/-	++	0	+	+
425	Market Quay Car Park, Fareham	++	+/-	0	++	++	+	+/-	++	0	+	++
2932	280-282 (UTP), 286 (Church) & 288 (Bruttons Solicitors) West Street, Fareham	++	0	0	++	++	++	+/-	++	0	+	+
2942	Wykham House School, Fareham	++	-	0	++	++	++	+/-	++	0	+	+
2956	Delme Court, Fareham	++	0	0	++	++	++	+/-	++	0	+	+
8063	Trinity Street Car Park, Fareham	++	0	0	++	++	++	+/-	++	0	+	+
8070	Magistrates Court, Trinity Street, Fareham	++	0	0	++	++	++	+/-	++	0	+	+
8088	Warsash Maritime Academy	++	+/-		+/-		++	-	+/-	0	0	+
	Warsash Greenaway Lane cluster	SA1	SA2	SA3	SA4	SA5	SA6	SA7	SA8	SA9	SA10	SA11
263	Land North of Greenaway Lane	++	0	+	+/-	+	++	+/-	+/-	0	0	+
382	Land at Brook Lane	++	0	+	+	++	++	+/-	+/-	0	0	-
2849	Land East of Brook Lane	++	0	+	+/-	+	++	+/-	+/-	0	0	-
8005	Land south of Greenaway Lane	++	0	+	+	++	++	+/-	+/-	0	0	•
8019	Land East of Brook Lane, Warsash	++	0	+	++	++	++	+/-	+/-	0	0	++
8046	Land adjacent to 79 Greenaway Lane	++	0	+	+	++	++	+/-	+/-	0	0	+
3056	Land South of Greenaway Lane Warsash	++	0	+	+	++	++	+/-	+/-	0	0	++
3122	Land to rear of 108-118 Brook Lane, Warsash	++	+/-	+	+/-	+	++	+/-	+/-	0	0	-
	Segensworth cluster	SA1	SA2	SA3	SA4	SA5	SA6	SA7	SA8	SA9	SA10	SA11
976	237 Segensworth Road	++	0	-	+/-	+	++	0	+/-	0	0	+
020	Robann Park, Southampton Road, Fareham	++	0		+/-	+	++	0	+/-	0	0	++
8044	Land to the East of Southampton Road, Titchfield	++	0	-	+/-	+	++	0	+/-	0	0	++
125	Land at Segensworth Roundabout	+	0	-	+/-	+	++	0	+/-	0	0	+
	Portchester Downend cluster	SA1	SA2	SA3	SA4	SA5	SA6	SA7	SA8	SA9	SA10	SA11
3009	Land at Downend Road, Portchester Site name	++ SA1	+/- SA2	- SA3	++ SA4	++ SA5	 SA6	+/- SA7	SA8	0 SA9	0 SA10	++ SA11
27	Land at Military Road	5A1	5A2	5A5	5A4 +	5A5	5A6		546	0 0	0	5ATT
	Urban Fringe sites	SA1	SA2	SA3	SA4	SA5	SA6	SA7	SA8	SA9	SA10	SA11
8052	Land to the East of Furze Court, Wickham Road	++	0		-	+/-	•	0		0	0	-
3032	Moraunt Drive (south of Tattershall Cresc.), Portchester	++	0		+/-	+	++	+/-	++	0	0	-
8051	Land at Hunts Pond Road, Titchfield	++	0	-	+	++	++	0	+/-	0	0	++
3118	Land at Hope Lodge, Fareham	++	0		++	++	+/-	+/-	+/-	0	0	+
3036	Land west of Sovereign Crescent, Titchfield Common	++	0		+/-	+	+/-	-	+/-	0	0	++
3023	Land west of 69 Botley Road	++	0	-	+	++	++	+/-	+/-	0	0	+
3049	Land at 14 Beacon Bottom	+	0	-	+	++	++	0	++	0	0	+
1360	Land at Beacon Bottom	++	0	-	+	++	++	0	+/-	0	0	++
3050	Land at Brook Avenue	++	0	+	+/-	+	++	+/-	+/-	0	0	+
No.	SEA Objective	Commentary										
1	To provide good quality and sustainable housing for all	Significant positive	e effect predicted o	over the short and l	ong term. Most sit	e yields likely to e	xceed the threshold	l for affordable hou	using contributions	and overall housin	g requirement like	ly to be met.
2	To conserve and enhance built and cultural heritage							a conservation are	ea, listed building	or other feature of h	historical important	ce - particular
3	To conserve and enhance the character of the landscape	Several neutral or allocation of these considered to hav sites (plus Warsast	positive effects pre e sites for developn e moderate develo n Maritime Academ	nent will help to rec opment capacity, an	evel, particularly fo duce development id so the nature of	r sites assessed as pressure in other, effects in these loo	having high develo more sensitive part cations will be depe	s of the borough. S Indant on the scale	Sites in the Segen , massing and des	ly (e.g. those in the ' sworth and Portche: ign of development almost none are und	ster Downend clus . However, four of	ters were still the urban fri
4	To promote accessibility and encourage travel by sustainable means		e sustainably locat	ed which will impro	ve accessibility an	d encourage travel	by sustainable mo	des, although the u	rban fringe site at	Wickham Road is le	ss sustainably loca	ted. Significa
5	To minimise carbon emissions and promote adaptation to climate change		ill help to encouraç							neme will need to av	oid development	within the flo
6	To minimise air, water, light and noise pollution	Predominantly po	sitive effects predic	ted for receptors s	ensitive to sources	of pollution. How				nd long term. and sites 27, 3052, 3	118 and 3036 will re	equire specif
7	To conserve and enhance biodiversity	Majority of sites co sites. However, fo	ould lead to signific or the most part this	option successfull	acts due to proxim	ity to designated s	sites such as SAC, S			those in the Segen: 3088 should aim to		
8	To conserve and manage natural resources (water, land, minerals, agricultural land, materials)	A range of spatial reducing develop	ment pressure on c	ffects are predicted ountryside sites wit	h greater potentia	I value for agricult	ure or minerals extr			ive effects for the p likely to lead to sor		
9	To strengthen the local economy and provide accessible jobs available to	Largely neutral eff	ects at the site leve	m will require speci el because all sites l				lopment, although	short term positiv	ve effects via local e	mployment and pu	rchasing dur
10	residents of the borough To enhance the vitality and viability of centres and respect the settlement hierarchy	0,	ects at the site leve			,	ootfall, potentially		,		la son	la sa com Pictura d
11	To create a healthy and safe community	may help to impro		of public safety. Si						ble greenspace whi y to open space in t		

Кеу	
++	Likely strong positive effect
+	Likely positive effect
0	Neutral/no effect
-	Likely adverse effect
	Likely strong adverse effect
+/-	Uncertain/mixed effects

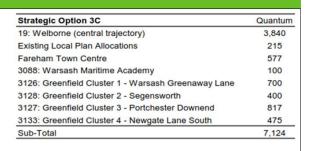
Strategic Housing Option 3C

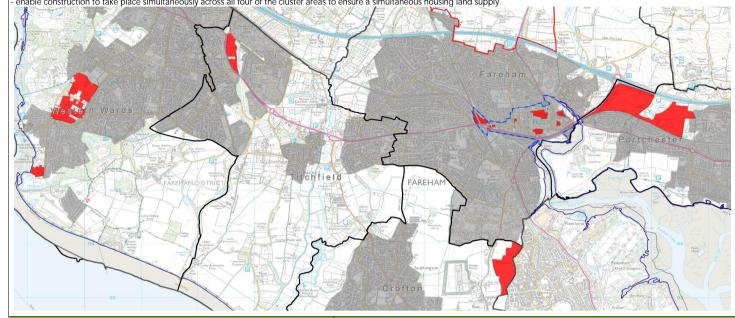
Option is based on a Welborne delivery trajectory that delivers approximately 4,000 homes by 2036. This allows for a much more realistic delivery scenario which is most likely to happen on balance of probability, given the evidence. This option delivers approximately 1000 houses fewer at Welborne over the plan period than Option 1. Assumes appeal for Cranleigh Road is won.

Option aims to maximise brownfield development & the delivery of Welborne, with residual development taking place at 4 greenfield cluster areas. This approach aims to: - minimise the spread of separate greenfield site releases, by focusing development into 'urban-edge' cluster locations. This enables the allocations to benefit from the proximity of existing services within the adjoining urban areas;
 - maximise the use and effectiveness of infrastructure contributions (CIL/s106);

- focus development in areas of lower landscape sensitivity (the landscape around the Newgate Lane cluster is currently of higher sensitivity, however, delivery of the new Newgate Lane relief road will reduce the existing landscape sensitivity of this locality;
 - focus development in areas of lower ecological sensitivity;

- contribute to the housing land supply within both the Portsmouth Housing Market Area (Portchester Downend and Newgate Lane South) and the Southampton Housing Market Area (Segensworth and Warsash): and - enable construction to take place simultaneously across all four of the cluster areas to ensure a simultaneous housing land supply.





						S	EA Objectiv	/e				
ID	Fareham Town Centre & other brownfield sites	SA1	SA2	SA3	SA4	SA5	SA6	SA7	SA8	SA9	SA10	SA11
87	280-282 (UTP) West Street, Fareham	++	0	0	++	++	++	+/-	++	0	+	-
198	Civic Quarter, Fareham	++	+/-	0	++	++	++	+/-	++	0	+	+/-
211	Fareham Railway Station (East)	++	0	0	++	++	++	+/-	+/-	0	+	+
212	Station West (Fareham Railway Station)	++	0	0	++	++	++	0	+/-	0	+	+
1325	Crofton Conservatories, West Street, Fareham	++	0	0	++	++	++	+/-	++	0	+	+
1425	Market Quay Car Park, Fareham	++	+/-	0	++	++	+	+/-	++	0	+	++
2826	Lysses Car Park, Fareham	++	+/-	0	++	+/-	+	+/-	+	0	+	++
2942	Wykham House School, Fareham	++		0	++	++	++	+/-	++	0	+	+
	Delme Court, Fareham	++	0	0	++	++	++	+/-	++	0	+	+
	Magistrates Court, Trinity Street, Fareham	++	0	0	++	++	++	+/-	++	0	+	+
	Warsash Maritime Academy	++	+/-		+/-		++		+/-	0	0	+
3088	Warsash Greenaway Lane cluster	SA1	SA2	SA3	SA4	SA5	SA6	SA7	SA8	SA9	SA10	
1263	Land North of Greenaway Lane	++	0	+	+/-	+	++	+/-	+/-	0	0	+
1382	Land at Brook Lane	++	0	+	+	++	++	+/-	+/-	0	0	_
	Land East of Brook Lane	++	0	+	+/-	+	++	+/-	+/-	0	0	
	Land south of Greenaway Lane	++	0	+	+	++	++	+/-	+/-	0	0	
	Land East of Brook Lane, Warsash	++	0	+	++	++	++	+/-	+/-	0	0	++
	Land adjacent to 79 Greenaway Lane		0					+/-	+/-	0	0	+
		++		+	+	++	++					
	Land South of Greenaway Lane Warsash	++	0	+	+	++	++	+/-	+/-	0	0	++
3122	Land to rear of 108-118 Brook Lane, Warsash	++	+/- SA2	+	+/- SA4	+ SA5	++	+/- SA7	+/- SA8	0 SA9	0 SA10	SA11
2976	Segensworth cluster 237 Segensworth Road	SA1	5A2 0	SA3	5A4 +/-	5A5	SA6	0 0	5A8 +/-	0 0	0	+
	Robann Park, Southampton Road, Fareham				+/-	<u> </u>		0	+/-		0	
	· · · · · · · · · · · · · · · · · · ·	++	0	-		+	++			0		++
	Land to the East of Southampton Road, Titchfield	++	0	-	+/-	+	++	0	+/-	0	0	++
3125	Land at Segensworth Roundabout	+	0 SA2	642	+/-	+	++	0	+/-	0	0	+ SA11
3009	Portchester Downend cluster Land at Downend Road, Portchester	SA1	5A2 +/-	SA3	SA4	SA5	SA6	SA7 +/-	SA8	SA9 0	SA10	5ATT ++
	Newgate Lane South cluster	SA1	SA2	SA3	SA4	SA5	SA6	SA7	SA8	SA9	SA10	SA11
3002	Land East of Newgate Lane South (A), Fareham	++	0		-	+/-	++	0	-	0	0	-
3028	Copps Field, East of Newgate Lane, Fareham	++	0		+/-	+	++	+/-	+/-	0	0	+
3057	Land east of Newgate Lane, Fareham	++	0		+/-	+	++	+/-	+/-	0	0	+
No.	SEA Objective	Commentary										
1	To provide good quality and sustainable housing for all	Significant positive	e effect predicted o	over the short and le	ong term. Most sit	e yields likely to ex	ceed the threshold	for affordable hou	sing contributions	and overall housin	g requirement likel	y to be met.
2	To conserve and enhance built and cultural heritage	Largely neutral eff	ects at the site leve	I, but with a numbe	er of uncertainties	in relation to sites i	n close proximity to		· · · · · · · · · · · · · · · · · · ·		historical importanc	
3	To conserve and enhance the character of the landscape	Largely neutral or cluster) - allocation still considered to	n of these sites for a have moderate de	he site level for site development will h velopment capacity	es in Fareham Tow elp to reduce deve y, and so the natur	n Centre and those elopment pressure e of effects in these	e assessed as having in other, more sens e locations will be c	sitive parts of the be lependant on the s	orough. Sites in th cale, massing and	e Segensworth and design of developr	in the Warsash - G Portchester Down nent. However, all edicted over the lor	end clusters were of the Newgate
4	To promote accessibility and encourage travel by sustainable means	Majority of sites an effect predicted.	e sustainably locat	ed which will impro	we accessibility an	d encourage travel	by sustainable mo	des, although the s	ite at Newgate Lar	ne South is less sust	ainably located. Si	gnificant positive
5	To minimise carbon emissions and promote adaptation to climate change	Majority of sites w									void development v	within the flood
6	To minimise air, water, light and noise pollution	Predominantly po	sitive effects predic	ted for receptors s	ensitive to sources	of pollution. How	ignificant positive e ever, development				layout and design r	measures to
7	To conserve and enhance biodiversity	Majority of sites co most part this opti		ant ecological imp ids sites with featu	acts due to proxim	ity to designated s					sworth cluster. How prity habitat or impa	
8	To conserve and manage natural resources (water, land, minerals, agricultural land, materials)	A range of spatial reducing develop	y specific, mixed ef	fects are predicted ountryside sites wit	th greater potentia	I value for agricultu	ure or minerals extr				rotection of natural me loss of these res	
9	To strengthen the local economy and provide accessible jobs available to residents of the borough To enhance the vitality and viability of centres and respect the settlement	Largely neutral eff the construction s	ects at the site leve tage are possible.	l because all sites l	isted in this option	are primarily for n	ew residential deve				mployment and pu	rchasing during
10	hierarchy	0,1					ootfall, potentially				ile regeneration of	brownfield sites
11	To create a healthy and safe community	may help to impro		of public safety. Sig							the Warsash - Gree	

Кеу	
++	Likely strong positive effect
+	Likely positive effect
0	Neutral/no effect
-	Likely adverse effect
	Likely strong adverse effect
+/-	Uncertain/mixed effects



This page is intentionally blank.

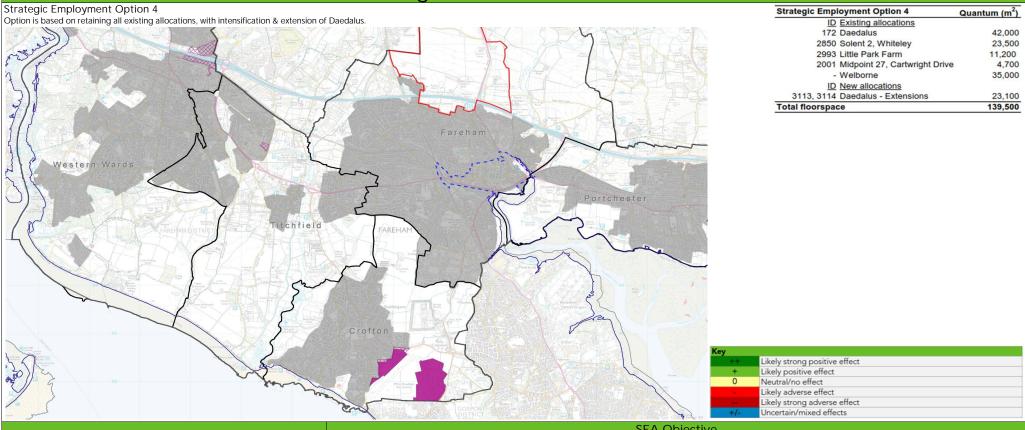


Appendix I: High Level Assessment – Strategic Employment Alternatives

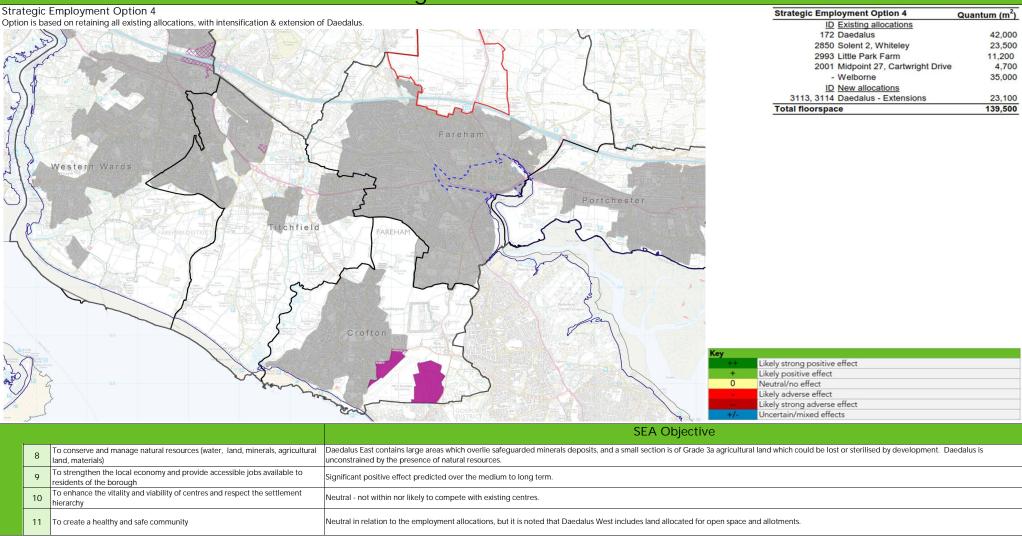
Please see following pages.

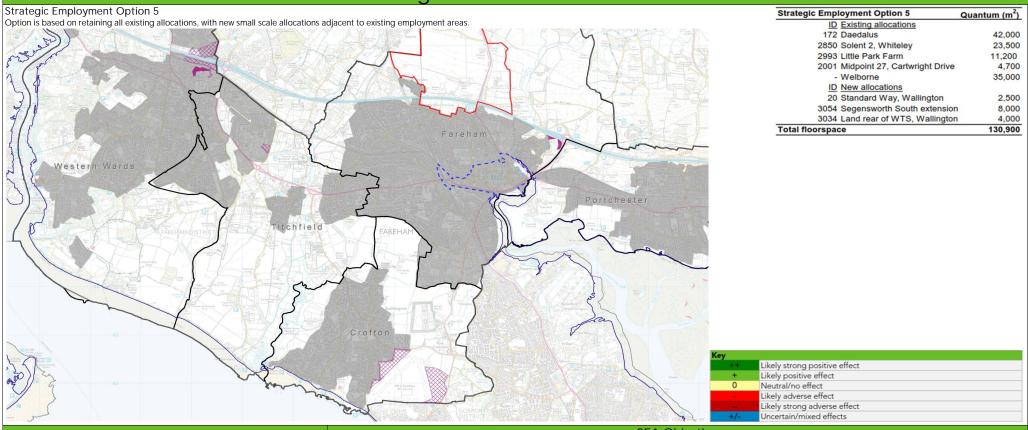


This page is intentionally blank.



			SEA Objective																			
[ID	Site name	SA1	SA2	SA3	SA4	SA5	SA6	SA7	SA8	SA9	SA10	SA11									
	3113	Daedalus East (Faraday) - Extended	0	+/-	+/-	-	+/-	++	+/-	+/-	++	0	0									
	3114	Daedalus West (Swordfish) - Extended	0	+/-	0	+	++	++	+/-	++	++	0	+									
	No.	SEA Objective	Commentary																			
	1	To provide good quality and sustainable housing for all	Neutral - no provision for residential development within the employment allocations.																			
	2	To conserve and enhance built and cultural heritage	proposals for new	Together the proposed allocations at Daedalus contain 20 unlisted historic buildings and a large part of the HMS Daedalus Airfield HCC Archaeology Yellow Alert. The plan should require development proposals for new and intensified employment uses to maximise compatibility with these features, incorporating them into the fabric of development where possible, and be informed by adequate assessment, interpretation and protection of valuable historic assets. Overall effect will be dependent on the scale, massing and design of development.																		
	3	To conserve and enhance the character of the landscape	borough. Howeve	, Daedalus East i	n an area of constrai s adjacent to Wood nis with a design of a	cot - Alver Valley L	CA 8.2c, an area of	high landscape ser														
	4	To promote accessibility and encourage travel by sustainable means	Daedalus West has further encourage		ty, being close to St ustainable modes.	ubbington/Hill He	ad, but Daedalus E	ast is more isolated	. Planned improve	ements to the trans	port network may h	elp to alleviate this	s, but could also									
	5	To minimise carbon emissions and promote adaptation to climate change	Both sites are loca	ed in areas of low	/ flood risk, but Dae	dalus East has limi	ted accessibility by	sustainable transpo	ort. Mixed effects	are predicted over	the long term.											
	6	To minimise air, water, light and noise pollution	Both sites are unco	nstrained by sour	ces of or receptors	sensitive to polluti	on.															
	7	To conserve and enhance biodiversity	Potential for signif site.	cant ecological ir	npacts due to proxi	mity to designated	sites such as SAC,	SPA, Ramsar and S	SSI. However, the	re are no known fea	Potential for significant ecological impacts due to proximity to designated sites such as SAC, SPA, Ramsar and SSSI. However, there are no known features of ecological value within or adjacent to either site.											





		SEA Objective										
ID	Site name	SA1	SA2	SA3	SA4	SA5	SA6	SA7	SA8	SA9	SA10	SA11
20	Land at Standard Way, Wallington	0	0	+	-	+/-	+/-	-		+	0	0
3034	Land rear of Waste Transfer Station, Military Road, Wallington	0	0	+	-	+/-	+/-	+/-		+	0	0
3054	Land at Segensworth West, Telford Way, Fareham	0	0	0	+	++	++	+/-	+/-	++	0	0
No.	SEA Objective	Commentary										
1	To provide good quality and sustainable housing for all	Neutral - no provision for residential development within the employment allocations.										
2	To conserve and enhance built and cultural heritage	Neutral - no know	n heritage features	on site or adjacent	t.							
3	To conserve and enhance the character of the landscape	to reduce develop		other, more sensitiv							ese sites for develo ined in landscape t	
4	To promote accessibility and encourage travel by sustainable means	Site 3054 has goo predicted over the		ng in an employmer	nt area and close to	Swanwick rail stat	ion, but sites 20 an	d 3034 are more iso	plated in relation to	sustainable transp	oort modes. Mixed	effects are
5	To minimise carbon emissions and promote adaptation to climate change	All three sites are	located in areas of	low flood risk, but t	the Wallington site	s have limited acce	ssibility by sustaina	ble transport. Mix	ed effects are pred	icted over the long	j term.	
6	To minimise air, water, light and noise pollution	Site 3054 is unconstrained by receptors sensitive to sources of pollution, but development at the Wallington sites will need to take account of potential impacts to the SPZ. Although no residential development is proposed, specific layout and design measures to mitigate the effects of the adjacent M27 should also be considered.										

			High Level Assessment	
		Employment Option 5	Strategic Employment Option 5 Quant	tum (m ²)
Optio	n is ba	sed on retaining all existing allocations, with new small scale allocations a	adjacent to existing employment areas.	
E S			172 Daedalus	42,000
100	2E		2850 Solent 2, Whiteley	23,500
~	5	Annual Rest for the second sec	2993 Little Park Farm	11,200
5 ~	500		2001 Midpoint 27, Cartwright Drive	4,700
n (R		- Welborne	35,000
11	94		ID New allocations	
2	17-		20 Standard Way, Wallington	2,500
7	1	and the second s	3054 Segensworth South extension	8,000
4/	1		3034 Land rear of WTS, Wallington	4,000
41	r		Fareham Total floorspace	130,900
1	1			
11	5	Western Wards		
N	1		The liter of the second s	
21	4			
1	-	and the second s	Portchester	
)		- Continester	
	51	The state of the s		
	R	Titchfield	FAREHAM	
1	1	A A A A A A A A A A A A A A A A A A A		
	100		3 hrs.	
		and the second s		
		A A A A A A A A A A A A A A A A A A A		
		the second secon		
			The second	
			Continue on the second s	
			and the second sec	
		03	Crofton	
1	-			
a standard	3		Key	
,54	Curro Ante		++ Likely strong positive effect	
AND A	1 5		+ Likely positive effect	
2/	1 4	2 Barne		
			Likely adverse effect	
/=	(Likely strong adverse effect	
unmert	m		Uncertain/mixed effects	
			SEA Objective	
ī				
	_	To service and endowed by all souths	Potential for significant ecological impacts due to proximity to designated sites such as SAC, SPA, Ramsar and SSSI. However, there are no known features of ecological value within or adjacent	to sites
	7	To conserve and enhance biodiversity	3034 or 3054. Site 20 is believed to be almost entirely comprised of coastal floodplain grazing marsh priority habitat, so delivering this site without long term ecological impacts will be problema	
		To consonio and manage natural resources (water, land, minorale, emissible and	Development of sites at Wallington (20 and 3034) are most likely to result in long term negative effects due to the quality of agricultural land in this area, underlying minerals deposits and the SP2	
	8	To conserve and manage natural resources (water, land, minerals, agricultural land, materials)	proposals will need to justify losses of BMV agricultural land and consider whether minerals can be extracted prior to construction while also incorporating measures to prevent groundwater pollu	lution. Site
			3054 is of lower agricultural quality but still contains safeguarded minerals deposits.	
	9	To strengthen the local economy and provide accessible jobs available to	Significant positive effect predicted over the medium to long term.	
	9	residents of the borough	organinaan positive energi predicted over the medium to long term.	
	10	To enhance the vitality and viability of centres and respect the settlement	Neutral - not within nor likely to compete with existing centres.	
	10	hierarchy		
	11	To create a healthy and safe community	Neutral - no provision for health or open space within the employment allocations.	
			• • • • • • • • • • • • • • • • • • • •	

Strategic Employment Option 6	Strategic Employment Option 6	Quantum (m ²)
Option is based on intensification and expansion of Daedalus, complemented by a range of deliverable employment sites, including some retained allocations.	ID Existing allocations	
Little Park Farm not retained as an employment allocation due to uncertainty over its deliverability (although policies still permissive to employment uses if access issues are resolved).	172 Daedalus	42,000
	2850 Solent 2, Whiteley	25,000
	2001 Midpoint 27, Cartwright Drive	4,700
	- Welborne	35,000
	ID New allocations	
	20 Standard Way, Wallington	2,000
	3113 Daedalus East (Faraday)	40,000
	3114 Daedalus West (Swordfish)	12,000
	Total floorspace	160,700
Fareham		
Western Wards		
Portchester		
Titchfield		
PAREHAM DISTRICT		
A Company of the second s		
the second secon		
Crofton Pan		
Key		
	Likely strong positive effect	
	Likely positive effect	
The second secon	Neutral/no effect	
	Likely adverse effect	
	Likely strong adverse effect Uncertain/mixed effects	
	Uncertain/mixed effects	
SEA Objective		

		JLA Objective										
ID	Site name	SA1	SA2	SA3	SA4	SA5	SA6	SA7	SA8	SA9	SA10	SA11
20	Land at Standard Way, Wallington	0	0	+	-	+/-	+/-	-		+	0	0
3113	Daedalus East (Faraday) - Extended	0	+/-	+/-	-	+/-	++	+/-	+/-	++	0	0
3114	Daedalus West (Swordfish) - Extended	0	+/-	0	+	++	++	+/-	++	++	0	+
No.	SEA Objective	Commentary										
1	To provide good quality and sustainable housing for all	Neutral - no provision for residential development within the employment allocations.										
2	To conserve and enhance built and cultural heritage	There are no known heritage features within or adjacent to site 20. Together the proposed allocations at Daedalus contain 20 unlisted historic buildings and a large part of the HMS Daedalus Airfield HCC Archaeology Yellow Alert. The plan should require development proposals for new and intensified employment uses to maximise compatibility with these features, incorporating them into the fabric of development where possible, and be informed by adequate assessment, interpretation and protection of valuable historic assets. Overall effect will be dependent on the scale, massing and design of development.										
3	To conserve and enhance the character of the landscape	Site 20 is assessed as having high development capacity in the landscape study, while neither Daedalus allocation is within an area of constrained landscape capacity - allocation of these sites will help to reduce development pressure in other, more sensitive parts of the borough. However, Daedalus East is adjacent to Woodcot - Alver Valley LCA 8.2c, an area of high landscape sensitivity and low development capacity. The scale, massing and form of development proposals will need to account for this with a design of appropriate quality to overcome landscape constraints. Overall, positive effects are predicted over the long term.										
4	To promote accessibility and encourage travel by sustainable means	Daedalus West has good accessibility, being close to Stubbington/Hill Head, but Daedalus East and site 20 are more isolated in relation to sustainable transport modes. Planned improvements to the transport network may help to alleviate this, but could also further encourage reliance on non-sustainable modes.										
5	To minimise carbon emissions and promote adaptation to climate change	All proposed sites are located in areas of low flood risk, but Daedalus East and site 20 have limited accessibility by sustainable transport. Mixed effects are predicted over the long term.										

		Tigh Level Assessment	
Option is Little Park	to Employment Option 6 based on intensification and expansion of Daedalus, complemented by a ra Farm not retained as an employment allocation due to uncertainty over its western wards western wards	s deliverability (although policies still permissive to employment uses if access issues are resolved). 172 Daedalus 2850 Solent 2, Whiteley 2001 Midpoint 27, Cartwright - Welborne ID New allocations 20 Standard Way, Walling 3113 Daedalus East (Farada 3114 Daedalus West (Sword) Total floorspace	35,000 ton 2,000 y) 40,000
		+++ Likely strong positive effect + Likely positive effect 0 Neutral/no effect - Likely strong adverse effect +/- Uncertain/mixed effects SEA Objective	
4	To minimize air water light and poice pollution	Both Daedalus sites are unconstrained by sources of or receptors sensitive to pollution, but development at the Wallington site will need to take account of potential impacts to	the SPZ. Although no
6	To minimise air, water, light and noise pollution	residential development is proposed, specific layout and design measures to mitigate the effects of the adjacent M27 should also be considered Potential for significant ecological impacts due to proximity to designated sites such as SAC, SPA, Ramsar and SSSI. However, there are no known features of ecological value wi	thin or adjacent to aith
7	To conserve and enhance biodiversity	Potential for significant ecological impacts due to proximity to designated sites such as SAC, SPA, kamsar and SSSI. However, there are no known reatures of ecological value will Daedalus site. Site 20 is believed to be almost entirely comprised of coastal floodplain grazing marsh priority habitat, so delivering this site without long term ecological impacts	
8	land, materials)	Daedalus East contains large areas which overlie safeguarded minerals deposits, and a small section is of Grade 3a agricultural land which could be lost or sterilised by developm unconstrained by the presence of natural resources. Development of site 20 is most likely to result in long term negative effects due to the quality of agricultural land in this area deposits and the SPZ - project proposals will need to justify losses of BMV agricultural land and consider whether minerals can be extracted prior to construction while also incorp prevent groundwater pollution.	, underlying minerals
9	To strengthen the local economy and provide accessible jobs available to residents of the borough	Significant positive effect predicted over the medium to long term.	
10	To enhance the vitality and viability of centres and respect the settlement hierarchy	Neutral - not within nor likely to compete with existing centres.	

11 To create a healthy and safe community

Neutral in relation to the employment allocations, but it is noted that Daedalus West includes land allocated for open space and allotments.

Appendix J: High Level Assessment – Draft Plan Policies

Please see following pages.



This page is intentionally blank.

	Fareham Local Plan Review					SEA	Objec	ctives				
	Draft Plan Proposed Policies	SA1	SA2	SA3	SA4	SA5	SA6	SA7	SA8	SA9	SA10	SA11
ID	Strategic Policies											
SP1	Presumption in Favour of Sustainable Development	+	+	+	+	+	+	+	+	+	+	+
SP2	Strategic Site at Welborne (New Community)	++	+/-	+/-	+	+/-	+/-	+/-	-	++	++	+
SP3	Strategic Development Site at Daedalus (Employment)	0	0	0	+	0	0	0	0	++	+	0
SP4	Strategic Opportunities at Fareham Town Centre	++	+/-	+	++	0	0	0	+	++	++	++
SP5	Development in the Countryside	0	0	++	+	0	0	+	++	+	+	0
SP6	Development in Strategic Gaps	0	0	++	0	0	0	+	+	0	0	+
SP7	New Residential Development in the Countryside	+	0	+	+	0	0	+	+	+	+	0
SP8	Change of Use to Garden Land	0	0	+	0	0	0	0	0	0	0	0
	Housing											
H1	Strategic Housing Provision	++	+/-	+/-	+	+/-	+/-	+/-	+/-	+	+	+/-
H2	Provision of Affordable Housing	+	0	0	0	0	0	0	0	0	0	0
Н3	Affordable Housing Exceptions Sites	+	0	0	0	0	0	0	0	0	0	0
H4	Adaptable and Accessible Dwellings	+	0	0	0	0	0	0	0	0	0	0
H5	Older Persons' and Specialist Housing Provision	+	0	0	0	0	0	0	0	0	0	0
H6	Loss of Older Persons' and Specialist Housing Provision	+	0	0	0	0	0	0	0	0	0	0
H7	Self and Custom Build Homes	+	0	0	0	0	0	0	0	0	0	0
H8	Houses in Multiple Occupation	+	0	0	0	0	0	0	0	0	0	0
H9	Self-Contained Annexes and Extensions	+	0	0	0	0	0	0	0	0	0	0
H10	Gypsies, Travellers and Travelling Showpeople	+	0	0	0	0	0	0	0	0	0	0
H11	Development Proposals within Solent Breezes Holiday Park	0	0	0	0	0	0	0	0	+	0	+
	Employment											
E1	Strategic Employment Land Provision	0	0	0	0	0	0	0	0	++	+	0

	Fareham Local Plan Review					SEA	Objec	tives				
	Draft Plan Proposed Policies	SA1	SA2	SA3	SA4	SA5	SA6	SA7	SA8	SA9	SA10	SA11
E2	Employment Allocations	0	+/-	0	+/-	+/-	+/-	+/-	-	++	+	0
E3	Employment Areas	0	0	0	0	0	0	0	0	++	+	0
E4	Economic Development Outside of the Urban Area	0	0	0	0	0	0	0	0	+	+	0
E5	Boatyards	0	0	0	0	0	0	0	0	+	0	0
	Retail											
R1	Hierarchy of Centres: Protecting the Vitality and Viability of Centres	0	0	0	+	0	0	0	0	+	++	+
R2	Changes of Use	0	0	0	0	0	0	0	0	0	+	0
R3	Other Changes in the Centres or Small Parades	0	0	0	0	0	0	0	0	0	+	0
R4	Out-of-Town Shopping	0	0	0	+	0	0	0	0	0	+	0
R5	Local Shops	0	0	0	0	0	0	0	0	0	+	0
	Design											
D1	High Quality Design	+	+	+	+	0	+	0	+	0	+	+
D2	Impact on Living Conditions	0	0	0	0	0	+	0	0	0	0	+
D3	Historic Environment	0	++	+	0	0	0	0	0	0	+	0
D4	Coordination of Development and Piecemeal Proposals	0	0	0	+	0	0	0	+	0	+	0
D5	Energy and Water Efficiency	+	0	0	0	+	0	0	+	0	0	0
D6	Water Resources	0	0	0	0	0	+	0	+	0	0	0
	Community Facilities and Open Space											
CF1	Community and Leisure Facilities	0	0	0	+	0	0	0	0	0	+	++
CF2	Community and Leisure Facilities Outside of the Urban Area	0	0	0	0	0	0	0	0	0	+	+
CF3	Loss of a Community Facility	0	0	0	+	0	0	0	0	0	+	++
CF4	Educational Facilities Outside of the Urban Area Boundaries	0	0	0	0	0	0	0	0	+	+	+
CF5	Green Infrastructure	+	0	+	+	+	+	+	+	+	+	+

	Fareham Local Plan Review					SEA	Objec	ctives				
	Draft Plan Proposed Policies	SA1	SA2	SA3	SA4	SA5	SA6	SA7	SA8	SA9	SA10	SA11
CF6	Protection and Provision of Open Space	0	0	0	0	+	0	+	+	0	+	+
	Natural Environment											
NE1	Landscape	0	+	++	0	0	0	+	0	0	+	0
NE2	Biodiversity and Nature Conservation	0	0	+	0	0	0	++	0	0	+	0
NE3	Solent Special Protection Areas	0	0	0	0	0	0	++	0	0	0	0
NE4	Coastal Change Management Areas	0	0	0	0	+	0	0	0	0	0	+
NE5	New Moorings	0	+/-	+	+	0	0	0	0	0	0	0
	Infrastructure											
11	Infrastructure Delivery	0	0	0	+	+	+/-	+	+	+	+	+
T1	Sustainable Transport System	0	0	0	++	+	+	0	0	+	+	+
T2	Road Network Improvements	0	+/-	+/-	+	+/-	+/-	+/-	+/-	+	+	0
RE1	Renewable and Low Carbon Energy	0	0	0	0	++	0	0	0	+	0	0
	Development Allocations											
DA1	Development Allocations	++	+/-	+/-	+	+/-	+/-	+/-	+/-	++	+	+/-
		SA1	SA2	SA3	SA4	SA5	SA6	SA7	SA8	SA9	SA10	SA11
	Key to the High Level Assessment Matrix											
++	Likely strong positive effect											
+	Likely positive effect											
0	Neutral/no effect											
-	Likely adverse effect											
	Likely strong adverse effect											
+/-	Uncertain/mixed effects											

Fareham Local Plan Review					SEA	Objec	tives				
Draft Plan Proposed Policies	SA1	SA2	SA3	SA4	SA5	SA6	SA7	SA8	SA9	SA10	SA11
SEA Objectives											
1 To provide good quality and sustainable housing for all											
2 To conserve and enhance built and cultural heritage											
3 To conserve and enhance the character of the landscape											
4 To promote accessibility and encourage travel by sustainable means											
5 To minimise carbon emissions and promote adaptation to climate change											
6 To minimise air, water, light and noise pollution											
7 To conserve and enhance biodiversity											
8 To conserve and manage natural resources (water, land, minerals, agricultural land, materials)											
9 To strengthen the local economy and provide accessible jobs available to residents of the borough											
10 To enhance the vitality and viability of centres and respect the settlement hierarchy											
11 To create a healthy and safe community											

Appendix K: Detailed Assessment Matrices

Please see following pages.



This page is intentionally blank.

Greenfield Cluster 1: ID3126 North & South of Greenaway Lane, Warsash

Key Development Quanta: around 700 dwellings of mixed type/tenure at 15-35dph; 2 LEAPs & 2 junior playing pitches; POS & walk/cycle corridors; retained TPOs & habitats; SUDS & wildlife corridors Spatial Concept Key Principles:

- To retain and strengthen existing trees, woodland and important habitats as a framework for public space and the setting of future development;

- To provide a continuous north-south public space corridor that provides a non vehicular link to existing community facilities and attractions and a focus of shared leisure and sustainable movement activity for the surrounding new development;

To link retained habitats together within the site and to habitats beyond through the use of appropriately scaled and managed space and as part of the central public space corridor;

To focus vehicular access and movement to Brook Lane and Lockswood Road, preventing internal site links between and limit vehicular access onto Greenaway Lane;

To focus low density development to existing road frontages and at the interface of existing development;

No	SEA Objective	Description of predicted effect		Duration		Frequency	Temporary or	Geographic	Magnitude	Level of		Positive or	Mitigation or other	Supporting comments / Proposed mitigation
NO.	SEA Objective		Short term	Medium term	Long term	riequency	permanent	significance	waynituue	certainty	significance	negative	action required?	supporting comments / Proposed mitigation
1	To provide good quality and sustainable housing for all	Major positive effect predicted over the medium to long term, with c.700 dwellings of mixed type/tenure to be provided.	+	++	++	Ongoing	Operation	Sub-Regional	High	High	Major	Positive	No	
2	To conserve and enhance built and cultural heritage	A group of 6 listed buildings located near the junction of Greenaway & Brook Lanes is unlikely to be directly affected due to their distance from the cluster boundary (the closest being the GII listed former barn at Great Brook . 60m west). Their setting is likely to be preserved as a result of interpositioned properties. The GII listed Little Brook further north along Brook Lane is unlikely to be affected for similar reasons. An archaeological Yellow alert located c.5m NE of the northern part of the cluster (Cremation cemetery at Peters Road Locks Heath) could be negatively affected by the scale of development proposed (either directly or its setting): Yellow alert areas are archaeological sites of sub-national importance, and known complexity/extent. However, this is within an adjacent existing allocation under construction, and so is likely to have already been documented, protected or destroyed. Negligible negative effects are predicted.	-			Initial	Con-struction	Local	Negligible	Medium	Negligible	Negative	No	

Greenfield Cluster 1: ID3126 North & South of Greenaway Lane, Warsash

Key Development Quanta: around 700 dwellings of mixed type/tenure at 15-35dph; 2 LEAPs & 2 junior playing pitches; POS & walk/cycle corridors; retained TPOs & habitats; SUDS & wildlife corridors Spatial Concept Key Principles:

- To retain and strengthen existing trees, woodland and important habitats as a framework for public space and the setting of future development;

To provide a continuous north-south public space corridor that provides a non vehicular link to existing community facilities and attractions and a focus of shared leisure and sustainable movement activity for the surrounding new development;

To link retained habitats together within the site and to habitats beyond through the use of appropriately scaled and managed space and as part of the central public space corridor;

To focus vehicular access and movement to Brook Lane and Lockswood Road, preventing internal site links between and limit vehicular access onto Greenaway Lane;

To focus low density development to existing road frontages and at the interface of existing development;

				Duration		_	Temporary	Geographic		Level of	Scale of	Positive or	Mitigation or other	
NO.	SEA Objective	Description of predicted effect	Short term	Medium term	Long term	Frequency	or permanent	significance	Magnitude	certainty	significance	negative	action required?	Supporting comments / Proposed mitigation
3	To conserve and enhance the character of the landscape	The cluster is within the Lower Hamble Valley LLCA 2.2a and is typified by small scale horticulture & smallholdings and wooded valley. The LCA concludes that the site is of low sensitivity, mainly because the character and quality of the landscape has been adversely affected by urban influences and some elements of the landscape are in poor condition. There is limited visibility from surrounding areas and the site does not make a significant contribution to the urban setting, meaning that the landscape is more tolerant of change and there is scope for development to bring about positive opportunities change by creating a coherent identity and sense of place. Short term negative effects on SEA3 are possible, but long term positive effects should be deliverable if opportunities are realised.	-	+	++	Ongoing	Con-struction & Operation	Local	Medium	Medium	Minor	Positive	Yes	Redevelopment of the former nursery sites should be undertaken in accordance with a clear vision for a new distinctive character which in some way reflects its former uses and landscape context (e.g. as a productive landscape) and its distinctive regular, orthogonal patterns, and distinguishes it from the rather anonymous and amorphous sprawl of the Western Wards. Specifically (refer to LCA Part 2, LLCA 2.2): - Avoid damage or disturbance to features of recognised landscape/ecological value - Protect and enhance the extensive cover of woodland, trees, hedgerows - Contribute to a new, distinctive character for the area, with a strong sense of place and local identity, that reflects past uses and landscape context - Avoid coalescence with Locks Heath, Sarisbury Green and Warsash, by providing strong landscape buffers - Use appropriate native species within new planting schemes - Maintain/enhance the function/quality of the existing GI network, taking opportunities to strengthen and extend access and habitat links, particularly around Greenaway Lane
4	To promote accessibility and encourage travel by sustainable means	Despite its position on the urban fringe in the south-west of the borough, the cluster falls wholly or partly within 9 of the 10 key accessibility distances mapped by the Council, the exception being that it is further than 1200m from the nearest GP surgery. It is close to existing local shops and centres, bus stops and accessible greenspace, but parts are >800m from primary schools and >1200m from secondary schools. The Development Framework provides for two new LEAPs and additional green space within the site, and improved pedestrian/cycle access into and through the site. Overall the site has reasonably good accessibility and there are opportunities for sustainable patterns of travel to develop. Significant positive effects are predicted over the long term.	+	+	++	Ongoing	Operation	Local	Medium	Medium	Minor	Positive	Yes	Sustainable transport measures should be maximised (e.g. onsite cycle facilities, strengthened links to public transport). A Travel Plan would help to increase use of sustainable modes and could focus on enhancing bus/cycle access to Swanwick station to reduce reliance on the M27.

Greenfield Cluster 1: ID3126 North & South of Greenaway Lane, Warsash

Key Development Quanta: around 700 dwellings of mixed type/tenure at 15-35dph; 2 LEAPs & 2 junior playing pitches; POS & walk/cycle corridors; retained TPOs & habitats; SUDS & wildlife corridors Spatial Concept Key Principles:

- To retain and strengthen existing trees, woodland and important habitats as a framework for public space and the setting of future development;

- To provide a continuous north-south public space corridor that provides a non vehicular link to existing community facilities and attractions and a focus of shared leisure and sustainable movement activity for the surrounding new development;

To link retained habitats together within the site and to habitats beyond through the use of appropriately scaled and managed space and as part of the central public space corridor;

To focus vehicular access and movement to Brook Lane and Lockswood Road, preventing internal site links between and limit vehicular access onto Greenaway Lane;

To focus low density development to existing road frontages and at the interface of existing development;

					Duration		-	Temporary	Geographic		Level of	Scale of	Positive or	Mitigation or other	
	NO.	SEA Objective	Description of predicted effect	Short term	Medium term	Long term	Frequency	or permanent	significance	Magnitude	certainty	significance	negative	action required?	Supporting comments / Proposed mitigation
SEA Objectives	5	To minimise carbon emissions and promote adaptation to climate change	Proposals will need to comply with D5&RE1 on carbon reduction & sustainable energy. But scale of development and associated traffic emissions are likely to lead to minor significant impacts, particularly during construction phases. Site not subject to flood risk and is generally neutral in relation to adaptation.		-	-	Ongoing	Con-struction & Operation	Local	Medium	Medium	Minor	Negative	Yes	District heating type initiatives could be particularly suitable for larger cluster sites. Designs should consider use of renewable energy (e.g. solar thermal/PV, micro wind, ground source heat, CHP etc.) and provide electric vehicle charging points. Areas of tree cover (carbon sink, urban cooling) should be retained / re-provided, as required by the Development Framework. Sustainable drainage measures will be required to demonstrate how surface water run-off will be attenuated to avoid increasing flood risk on site or in surrounding area.
	6	To minimise air, water, light and noise pollution	The cluster is not subject to significant sources of pollution (e.g. AQMA, M27 or historic landfill) and is not within the SPZ, but localised soil contaminants are possible due to previous uses. An adjacent (east) waterway provides a surface water pathway to Solent Maritime SAC / Solent & Soton Water SPA/Ramsar, albeit over some distance (c.1.2km along the waterway), and hence water pollution during remediation/ construction is a risk. Construction is likely to result in minor noise impacts, while minor increases in air and light pollution are predicted for the operational phase.	-	-	-	Ongoing	Con-struction & Operation	Local	Medium	Medium	Minor	Negative	Yes	Following site investigation, design of remediation strategy should include a CEMP to manage risk of mobilised contaminants entering SAC/SPA/Ramsar via surface water, and to reduce noise impacts. Sustainable transport measures should be incorporated as per the recommendations above (SEA4).
	7	To conserve and enhance biodiversity	The cluster is currently in horticultural use (part disused) but includes small areas of Lowland Deciduous Woodland Priority Habitat, and larger areas of grassland, scrub and hedgerow. Impacts to protected/ notable species (e.g. amphibians, badger, bats, birds, reptiles) are likely. Further afield are the Solent Maritime SAC / Solent & Soton Water SPA/Ramsar/SSSI (c.380m west), Warsash Common LNR (c.220m south-east), and Brook Wood SINC / ancient woodland (c.100m west), although none of these is likely to be directly affected. Minor negative effects are predicted, particularly during the construction phase.		-		Initial	Con-struction	Local	Medium	Medium	Minor	Negative	Yes	Ecological surveys and assessment will be required to establish which (if any) protected species may be using the site and to design a suitable mitigation strategy. Loss of Priority Habitats should be avoided, and elsewhere habitats of greatest interest should be retained, e.g. woodland, hedgerows and mature/veteran trees should be incorporated into development layout. New habitats (e.g. tree and hedgerow planting, wildflower meadow and wetland associated with sustainable drainage measures) should be created via landscaping plans, both to reduce landscape & visual impacts, and to increase robustness of existing habitats.

Greenfield Cluster 1: ID3126 North & South of Greenaway Lane, Warsash

Key Development Quanta: around 700 dwellings of mixed type/tenure at 15-35dph; 2 LEAPs & 2 junior playing pitches; POS & walk/cycle corridors; retained TPOs & habitats; SUDS & wildlife corridors Spatial Concept Key Principles:

- To retain and strengthen existing trees, woodland and important habitats as a framework for public space and the setting of future development;

- To provide a continuous north-south public space corridor that provides a non vehicular link to existing community facilities and attractions and a focus of shared leisure and sustainable movement activity for the surrounding new development;

To link retained habitats together within the site and to habitats beyond through the use of appropriately scaled and managed space and as part of the central public space corridor;

To focus vehicular access and movement to Brook Lane and Lockswood Road, preventing internal site links between and limit vehicular access onto Greenaway Lane;

To focus low density development to existing road frontages and at the interface of existing development;

				Duration			Temporary	Geographic		Level of	Scale of	Positive or	Mitigation or other	
NO.	SEA Objective	Description of predicted effect	Short term	Medium term	Long term	Frequency	or permanent	significance	Magnitude	certainty	significance	negative	action required?	Supporting comments / Proposed mitigation
8	To conserve and manage natural resources (water, land, minerals, agricultural land, materials)	Proposals will need to comply with requirements of D5&D6 regarding sustainability, but resource use is likely to increase over the short and long term (materials during construction, water resources & household waste during operation). Significant parts of the site are ALC Grades 1&2, particularly through the central section, the majority of which would be lost to development. No policy-protected minerals deposits would be affected. Moderate negative effects are predicted.		-	-	Ongoing	Con-struction & Operation	Local	High	Medium	Moderate	Negative	Yes	Soils within built footprint could be removed prior to development for re-use in landscaping and habitat creation elsewhere on site. Waste materials produced during demolition and groundworks should be re-used on site wherever possible, or re-processed off site for future use in aggregates. Designs should incorporate adequate storage space for recycling, and consider providing communal composting facilities. A small scale community orchard or allotment could be considered.
9	To strengthen the local economy and provide accessible jobs available to residents of the borough	Construction phase will provide local and accessible employment opportunities; operation phase would be neutral as no employment or other job-creating uses are proposed. Short to medium term positive effects are predicted.	+	+		Initial	Con-struction	Local	Medium	Medium	Minor	Positive	Yes	Opportunities to provide work-based training during construction should be explored; provision for live/work units may be suitable.
10	To enhance the vitality and viability of centres and respect the settlement hierarchy	Development would not detract from the settlement hierarchy and is likely to support the viability of local centres in Warsash and Sarisbury Green, although their vitality could be diminished through coalescence. On balance, minor positive effects are predicted over the long term.	+	+	++	Ongoing	Operation	Local	Medium	Medium	Minor	Positive	No	
11	To create a healthy and safe community	The proposal has no health, education, leisure, community or cultural elements, but includes sports and play provision, areas of open space, and improved pedestrian/cycle access into and through the site, and the site is well located in relation to existing open spaces. Minor positive effects are predicted.	+	+	++	Ongoing	Operation	Local	Medium	Medium	Minor	Positive	Yes	If space permits a fitness trail or outdoor gym facilities could be provided as part of the open space proposals.

Key							
	Major negative effect				Negative	Positive	
	Negative effect	-		Severe			Optimal
The 'Duration' column is noted as:	Positive effect	+	Scale of significance				Major
	Major positive effect	++	is illustrated as:	Moderate			Moderate
	Mixed effects	+/-		Minor			Minor
	Neutral effect			Negligible			Negligible

Greenfield Cluster 2: ID3128 Southampton Road, Segensworth

<u>Key Development Quanta</u>: around 400 dwellings of mixed type/tenure at 70-90dph; LEAP, central park POS & pedestrian links; retained TPOs, treebelts & habitats; exclusions zones adjacent to Brownwich stream, SINC & overhead cables <u>Spatial Concept Key Principles</u>:

- To retain and strengthen existing boundary trees, woodland and important habitats as a framework to enclose a new, visually self contained neighbourhood;

- To utilise the self-contained context to enable a more intense development form;

- To provide a central north-south public space(s) that provides a shared and collective focus and sense of place for the new neighbourhood, which includes the equipped children's play-ground and any other community facilities;

- To ensure that the central public park(s) is enclosed and overlooked by surrounding development;

To link the central park(s) with the SINC to the east with suitably managed and planted natural green space;

To provide a buffer to the SINC to protect its integrity and provide space for habitat mitigation that has limited public access;

To focus vehicular access and movement to Segensworth Road to reduce impact upon the A27;

	SEA Objective	Description of predicted effect		Duration		Frequency	Temporary or	Geographic	Magnitude	Level of	Scale of	Positive or	Mitigation or other	Supporting comments / Proposed mitigation
VU.	SEA Objective	Description of predicted effect	Short term	Medium term	Long term	riequency	permanent	significance	Magnitude	certainty	significance	negative	action required?	supporting comments / Proposed mitigation
	To provide good quality and sustainable housing for all	Major positive effect predicted over the medium to long term, with c.400 dwellings of mixed type/tenure to be provided.	+	++	++	Ongoing	Operation	Sub-Regional	High	High	Major	Positive	No	
2	To conserve and enhance built and cultural heritage	No known heritage or archaeological features on site or nearby: the only feature within 500m is Course House GII listed building c.430m south- west. No significant effects predicted.									Neutral		No	
3	To conserve and enhance the character of the landscape	The cluster is within the Titchfield Corridor LLCA 5.1a and is typified by horticulture & smallholdings with a wooded valley running down the east side. The LCA concludes that the site is of lower sensitivity, due both to its low intrinsic landscape value and the adverse influences along its western boundary (A27, large employment units etc.), overhead power lines and areas of rough ground and 'vacant' land. Development would alter its character from undeveloped to urban but this would not necessarily result in unacceptable landscape impacts if it is well-integrated within the existing field pattern and structure of vegetation along road and field boundaries, and adequate buffers are incorporated to prevent impacts on the wooded valley landscape to the east. Short term negative effects on SEA3 are possible, but long term positive effects should be deliverable if opportunities are realised.	-	+	++	Ongoing	Con-struction & Operation	Local	Medium	Medium	Minor	Positive	Yes	An LVIA should be carried out to assess and mitigate impacts to sensitive landscape features. In order to protect and enhance the character and quality of landscape resources, views and visual amenity, site proposals should (refer to LCA Part 2, LLCA 5.1): - Protect/extend existing cover of woodland, trees and other mature vegetation to maximise its landscape, wildlife and recreational value, particularly along the eastern boundary of the site and along road corridors - Avoid all buildings or large structures that would be difficult to mitigate - Avoid ribbon development and coalescence - Be integrated within the existing field pattern and vegetation structure, retaining and reinforcing hedgerows, trees and other mature vegetation - Maintain/enhance the function/quality of the existing GI network, taking opportunities to expand public access and connectivity to and through the site

Greenfield Cluster 2: ID3128 Southampton Road, Segensworth

<u>Key Development Quanta</u>: around 400 dwellings of mixed type/tenure at 70-90dph; LEAP, central park POS & pedestrian links; retained TPOs, treebelts & habitats; exclusions zones adjacent to Brownwich stream, SINC & overhead cables <u>Spatial Concept Key Principles</u>:

- To retain and strengthen existing boundary trees, woodland and important habitats as a framework to enclose a new, visually self contained neighbourhood;

- To utilise the self-contained context to enable a more intense development form;

- To provide a central north-south public space(s) that provides a shared and collective focus and sense of place for the new neighbourhood, which includes the equipped children's play-ground and any other community facilities;

- To ensure that the central public park(s) is enclosed and overlooked by surrounding development;

To link the central park(s) with the SINC to the east with suitably managed and planted natural green space;

To provide a buffer to the SINC to protect its integrity and provide space for habitat mitigation that has limited public access;

To focus vehicular access and movement to Segensworth Road to reduce impact upon the A27;

					Duration		_	Temporary	Geographic		Level of	Scale of	Positive or	Mitigation or other	
	No.	SEA Objective	Description of predicted effect	Short term	Medium term	Long term	Frequency	or permanent	significance	Magnitude	certainty	significance	negative	action required?	Supporting comments / Proposed mitigation
	4	To promote accessibility and encourage travel by sustainable means	The cluster falls wholly or partly within 6 of the 10 key accessibility distances mapped by the Council, but is not particularly well located in relation to GP surgeries or secondary schools (>1200m), community centres or primary schools (>800m). It is close to existing local shops and centres, bus stops and accessible greenspace. The Development Framework provides for a new LEAP and additional green space within the site, and improved pedestrian/cycle access into and through the site. Overall the site has reasonably good accessibility and there are opportunities for sustainable patterns of travel to develop, although its proximity to the strategic road network may encourage car use. Small scale positive effects are predicted over the long term.	+	+	÷	Ongoing	Operation	Local	Low	Medium	Negligible	Positive		Sustainable transport measures should be maximised (e.g. onsite cycle facilities, strengthened links to public transport). A Travel Plan would help to increase use of sustainable modes and could focus on enhancing bus/cycle access to Swanwick station to reduce reliance on the M27.
Objectives	5	To minimise carbon emissions and promote adaptation to climate change	Proposals will need to comply with D5&RE1 on carbon reduction & sustainable energy. But scale of development and associated traffic emissions are likely to lead to minor significant impacts, particularly during construction phases. Site not subject to flood risk and is generally neutral in relation to adaptation.		-	-	Ongoing	Con-struction & Operation	Local	Medium	Medium	Minor	Negative	Yes	District heating type initiatives could be particularly suitable for larger cluster sites. Designs should consider use of renewable energy (e.g. solar thermal/PV, micro wind, ground source heat, CHP etc.) and provide electric vehicle charging points. Areas of tree cover (carbon sink, urban cooling) should be retained / re-provided, as required by the Development Framework. Sustainable drainage measures will be required to demonstrate how surface water run-off will be attenuated to avoid increasing flood risk on site or in surrounding area.
SEA	6	To minimise air, water, light and noise pollution	The cluster is not subject to significant sources of pollution (e.g. AQMA, M27 or historic landfill) and is not within the SPZ, but localised soil contaminants are possible due to previous uses. An adjacent (east) waterway provides a surface water pathway to Solent Maritime SAC / Solent & Soton Water SPA/Ramsar, albeit over some distance (c.4.2km along the waterway), and hence water pollution during remediation/ construction is a risk. Construction is likely to result in minor noise impacts, while minor increases in air and light pollution are predicted for the operational phase.	-	-	-	Ongoing	Con-struction & Operation	Local	Medium	Medium	Minor	Negative	Yes	Following site investigation, design of remediation strategy should include a CEMP to manage risk of mobilised contaminants entering SAC/SPA/Ramsar via surface water, and to reduce noise impacts. Sustainable transport measures should be incorporated as per the recommendations above (SEA4).

Greenfield Cluster 2: ID3128 Southampton Road, Segensworth

<u>Key Development Quanta</u>: around 400 dwellings of mixed type/tenure at 70-90dph; LEAP, central park POS & pedestrian links; retained TPOs, treebelts & habitats; exclusions zones adjacent to Brownwich stream, SINC & overhead cables <u>Spatial Concept Key Principles</u>:

- To retain and strengthen existing boundary trees, woodland and important habitats as a framework to enclose a new, visually self contained neighbourhood;

- To utilise the self-contained context to enable a more intense development form;

- To provide a central north-south public space(s) that provides a shared and collective focus and sense of place for the new neighbourhood, which includes the equipped children's play-ground and any other community facilities;

To ensure that the central public park(s) is enclosed and overlooked by surrounding development;

To link the central park(s) with the SINC to the east with suitably managed and planted natural green space;

To provide a buffer to the SINC to protect its integrity and provide space for habitat mitigation that has limited public access;

To focus vehicular access and movement to Segensworth Road to reduce impact upon the A27;

NIE				Duration		F	Temporary	Geographic		Level of	Scale of	Positive or	Mitigation or other	
No.	SEA Objective	Description of predicted effect	Short term	Medium term	Long term	Frequency	or permanent	significance	Magnitude	certainty	significance	negative	action required?	Supporting comments / Proposed mitigation
7	To conserve and enhance biodiversity	The cluster is currently in pastoral / horticultural use but includes small areas of Ancient Woodland and Lowland Deciduous Woodland Priority Habitat, and larger areas of grassland, scrub and hedgerow. Impacts to protected/ notable species (e.g. amphibians, badger, bats, birds, dormouse, reptiles) are likely. Sylvan Glade SINC is partly on site to east, and Kites Croft LNR/SINC is c.35m south. Further afield are the Solent & Soton Water SPA/Ramsar/SSSI (c.2.9km south-east), although none of these is likely to be directly affected. The Development Framework protects and buffers designated features, but moderate negative effects are nevertheless predicted, particularly during the construction phase.		-		Ongoing	Con-struction & Operation	Local	High	Medium	Moderate	Negative	Yes	Ecological surveys and assessment will be required to establish which (if any) protected species may be using the site and to design a suitable mitigation strategy. Loss of Priority Habitats and Ancient Woodland should be avoided, and elsewhere habitats of greatest interest should be retained, e.g. woodland, hedgerows and mature/veteran trees should be incorporated into the layout, as required by the Development Framework. New habitats (e.g. woodland, tree/hedgerow planting, wildflower meadow and wetland associated with sustainable drainage measures) should be created via landscaping plans, both to reduce landscape & visual impacts, and to increase robustness of existing habitats.
8	To conserve and manage natural resources (water, land, minerals, agricultural land, materials)	Proposals will need to comply with requirements of D5&D6 regarding sustainability, but resource use is likely to increase over the short and long term (materials during construction, water resources & household waste during operation). Significant parts of the site are ALC Grade 2 (78%), particularly in the northern section, the majority of which would be lost to development. No policy-protected minerals deposits would be affected. Moderate negative effects are predicted.		-	-	Ongoing	Con-struction & Operation	Local	High	Medium	Moderate	Negative	Yes	Solls within built footprint could be removed prior to development for re-use in landscaping and habitat creation elsewhere on site. Waste materials produced during demolition and groundworks should be re-used on site wherever possible, or re-processed off site for future use in aggregates. Designs should incorporate adequate storage space for recycling, and consider providing communal composting facilities. A small scale community orchard or allotment could be considered.
9	To strengthen the local economy and provide accessible jobs available to residents of the borough	Construction phase will provide local and accessible employment opportunities; operation phase would be neutral as no employment or other job-creating uses are proposed. Short to medium term positive effects are predicted.	+	+		Initial	Con-struction	Local	Medium	Medium	Minor	Positive	Yes	Opportunities to provide work-based training during construction should be explored; provision for live/work units may be suitable.
10	To enhance the vitality and viability of centres and respect the settlement hierarchy	Development would not detract from the settlement hierarchy and is likely to support the viability of local centres in Locks Heath. Minor positive effects are predicted over the long term.	+	+	++	Ongoing	Operation	Local	Medium	Medium	Minor	Positive	No	

Greenfield Cluster 2: ID3128 Southampton Road, Segensworth

Key Development Quanta: around 400 dwellings of mixed type/tenure at 70-90dph; LEAP, central park POS & pedestrian links; retained TPOs, treebelts & habitats; exclusions zones adjacent to Brownwich stream, SINC & overhead cables Spatial Concept Key Principles:

- To retain and strengthen existing boundary trees, woodland and important habitats as a framework to enclose a new, visually self contained neighbourhood;

To utilise the self-contained context to enable a more intense development form;

To provide a central north-south public space(s) that provides a shared and collective focus and sense of place for the new neighbourhood, which includes the equipped children's play-ground and any other community facilities;

To ensure that the central public park(s) is enclosed and overlooked by surrounding development;

To link the central park(s) with the SINC to the east with suitably managed and planted natural green space;

To provide a buffer to the SINC to protect its integrity and provide space for habitat mitigation that has limited public access;

To focus vehicular access and movement to Segensworth Road to reduce impact upon the A27;

	No. SEA Objective	Description of predicted effect	Duration				Temporary	y Geographic significance		Level of	Scale of		Mitigation or other	Supporting comments / Proposed mitigation
			Short term	Medium term	Long term	Frequency	permanent	significance	Magnitude	certainty	significance	0	action required?	supporting comments / Proposed mitigation
	To create a healthy and safe community	The proposal has no health, education, leisure, community or cultural elements, but includes sports and play provision, areas of open space, and improved pedestrian/cycle access into and through the site, and the site is well located in relation to existing open spaces. Potential losses of existing open space (Sylvan Glade) are mitigated by the exclusions zones set out by the Development Framework. Minor positive effects are predicted.		+	++	Ongoing	Operation	Local	Medium	Medium	Minor	Positive		If space permits a fitness trail or outdoor gym facilities could be provided as part of the open space proposals.

	Key							
		jor negative effect			Negative	Positive		
		Negative effect			Severe			Optimal
		Positive effect		Scale of significance				Major
		Major positive effect		is illustrated as:	Moderate			Moderate
		Mixed effects	+/-		Minor			Minor
[Neutral effect			Negligible			Negligible

Greenfield Cluster 3: ID3133 Newgate Lane South, Fareham

Key Development Quanta; around 475 dwellings of mixed type/tenure at 30-40dph; LEAP, retained sports pitches & road buffer / POS; retained TPOs, treebelts & landscape features; retained ditch network as potential SUDS Spatial Concept Key Principles:

- Land west of Newgate Lane excluded

To focus vehicular access and movement to Newgate Lane South, with a potential secondary access from Brookers Lane;

To ensure road links between sites within individual ownerships;

To provide a 25m natural greenspace buffer to both Newgate Lane South and HMS Collingwood playing fields;

To provide a central public space(s) that provides a shared and collective focus and sense of place for the new neighbourhood, which includes the equipped children's play-ground and any other community facilities:

To ensure that the central public space(s) is enclosed and overlooked by surrounding development;

To link the central space(s) with the natural greenspace buffers, Brookers Field recreation ground and Tukes Avenue open space;

To retain and strengthen existing boundary trees, woodland and important habitats;

To retain existing drainage ditches as part of a sustainable drainage system incorporated within the overall green network.

No.	SEA Objective	Description of predicted effect	Short	Duration Medium	Long	Frequency	Temporary or	Geographic significance	Magnitude	Level of certainty	Scale of significance	Positive or negative	Mitigation or other action	Supporting comments / Proposed mitigation
1	To provide good quality and sustainable housing for all	Major positive effect predicted over the medium to long term, with c.475 dwellings of mixed type/tenure to be provided.	term +	term ++	term ++	Ongoing	Operation	Sub-Regional	High	High	Major	Positive	required?	
2	To conserve and enhance built and cultural heritage	The GII listed Foxbury Cottages and Farmhouse, located on Newgate Lane c.80m west of the site, is unlikely to be directly affected due to its distance from the cluster boundary. However, its setting is likely to deteriorate as a result of the scale of development proposed and the unrestricted views between the building and the southern part of the site, which is currently formed of large open fields with low gappy hedgerows and occasional mature trees. Minor negative effects are predicted.	-	-	-	Ongoing	Con-struction & Operation	Local	Low	Medium	Negligible	Negative	Yes	It should be possible to reduce negative effects via a high quality design which responds to and enhances the setting of historical features, and through structural landscaping. A Heritage Statement should be prepared and, where evidence points to potential presence of notable features, mitigation will be required (e.g. recording of special interest features, investigative trenching, watching brief, recovery & interpretation of remains).
3	To conserve and enhance the character of the landscape	The cluster is within the Woodcot - Alver Valley LLCA 8.1a and is typified by open coastal plain arable fields with weak structure, and is within the Stubbington - Fareham Strategic Gap. The LCA concludes that the site is of high sensitivity (moderate to high value, and high susceptibility to change), mainly because of its openness, rural agricultural character, absence of prominent urban features, and position on the coastal plain. However, its value is likely to be adversely affected by the southern section of the proposed Newgate Lane to Peel Common Roundabout link road. Significant development in addition to the road scheme is likely to permanently alter the area's character to urban, and lead to increasing coalescence between the settlements of Fareham and Gosport. Moderate negative effects on SEA3 are predicted over the long term, even with mitigation.	-			Ongoing	Con-struction & Operation	Local	High	High	Moderate	Negative	Yes	An LVIA should be carried out to assess and mitigate impacts to sensitive landscape features. In order to mitigate, to the extent possible, impacts on the character and quality of landscape resources, views and visual amenity, site proposals should (refer to LCA Part 2, LLCA 8.1): - Maintain/strengthen existing cover of trees, hedgerows and other mature vegetation to maximise its landscape & wildlife value, and minimise impacts to the rural character of the surrounding landscape, particularly along the western and southern boundaries of the site and along road corridors - Avoid tall buildings or large structures that would be particularly prominent in the open, flat landscape - Avoid ribbon development and further coalescence - Be integrated within the existing field pattern and vegetation - Maintain/enhance the function/quality of the existing GI network, taking opportunities to expand public access and connectivity to and through the site

Greenfield Cluster 3: ID3133 Newgate Lane South, Fareham

Key Development Quanta: around 475 dwellings of mixed type/tenure at 30-40dph; LEAP, retained sports pitches & road buffer / POS; retained TPOs, treebelts & landscape features; retained ditch network as potential SUDS

Spatial Concept Key Principles:

- Land west of Newgate Lane excluded

- To focus vehicular access and movement to Newgate Lane South, with a potential secondary access from Brookers Lane;

To ensure road links between sites within individual ownerships;

To provide a 25m natural greenspace buffer to both Newgate Lane South and HMS Collingwood playing fields;

To provide a central public space(s) that provides a shared and collective focus and sense of place for the new neighbourhood, which includes the equipped children's play-ground and any other community facilities;

To ensure that the central public space(s) is enclosed and overlooked by surrounding development;

To link the central space(s) with the natural greenspace buffers, Brookers Field recreation ground and Tukes Avenue open space;

To retain and strengthen existing boundary trees, woodland and important habitats;

To retain existing drainage ditches as part of a sustainable drainage system incorporated within the overall green network.

					Duration			Temporary	Geographic		Level of	Scale of	Positive or	Mitigation or other	
	No.	SEA Objective	Description of predicted effect	Short term	Medium term	Long term	Frequency	or permanent	significance	Magnitude	certainty	significance		action required?	Supporting comments / Proposed mitigation
ves	4	To promote accessibility and encourage travel by sustainable means	Situated on the edge of existing urban areas, the cluster falls wholly or partly within 4 of the 10 key accessibility distances mapped by the Council, but is not particularly well located in relation to GP surgeries or local centres (>1200m), community centres, local shops or play equipment (>800m). It is close to schools, bus stops and accessible greenspace. The Development Framework provides for a new LEAP and additional green space within the site, and improved pedestrian/cycle accessi into and through the site. Overall the site has poor accessibility and future travel patterns are likely to be car-oriented, further encouraged by the new link road. Significant negative effects are predicted over the long term.		-	-	Ongoing	Operation	Local	Medium	Medium	Minor	Negative	Yes	Sustainable transport measures should be maximised (e.g. onsite cycle facilities, strengthened links to public transport). A Travel Plan would help to increase use of sustainable modes and could focus on enhancing bus/cycle access to Fareham station and the Fareham- Gosport BRT.
SEA Objectives	5	To minimise carbon emissions and promote adaptation to climate change	Proposals will need to comply with D5&RE1 on carbon reduction & sustainable energy. But scale of development and associated traffic emissions are likely to lead to minor significant impacts, particularly during construction phases. Site not subject to flood risk and is generally neutral in relation to adaptation.		-	-	Ongoing	Con-struction & Operation	Local	Medium	Medium	Minor	Negative	Yes	District heating type initiatives could be particularly suitable for larger cluster sites. Designs should consider use of renewable energy (e.g. solar thermal/PV, micro wind, ground source heat, CHP etc.) and provide electric vehicle charging points. Areas of tree cover (carbon sink, urban cooling) should be retained / re-provided, as required by the Development Framework. Sustainable drainage measures will be required to demonstrate how surface water run-off will be attenuated to avoid increasing flood risk on site or in surrounding area.
	6	To minimise air, water, light and noise pollution	The cluster is not subject to significant sources of pollution (e.g. AQMA, M27 or historic landfill) and is not within the SP2. Construction is likely to result in minor noise impacts, while minor increases in air and light pollution are predicted for the operational phase.	-	-	-	Ongoing	Con-struction & Operation	Local	Low	Medium	Negligible	Negative	Yes	Construction programme should include a CEMP to reduce noise impacts. Sustainable transport measures should be incorporated as per the recommendations above (SEA4).

Greenfield Cluster 3: ID3133 Newgate Lane South, Fareham

Key Development Quanta: around 475 dwellings of mixed type/tenure at 30-40dph; LEAP, retained sports pitches & road buffer / POS; retained TPOs, treebelts & landscape features; retained ditch network as potential SUDS Spatial Concept Key Principles:

- Land west of Newgate Lane excluded

- To focus vehicular access and movement to Newgate Lane South, with a potential secondary access from Brookers Lane;

To ensure road links between sites within individual ownerships;

To provide a 25m natural greenspace buffer to both Newgate Lane South and HMS Collingwood playing fields;

To provide a central public space(s) that provides a shared and collective focus and sense of place for the new neighbourhood, which includes the equipped children's play-ground and any other community facilities;

To ensure that the central public space(s) is enclosed and overlooked by surrounding development;

To link the central space(s) with the natural greenspace buffers, Brookers Field recreation ground and Tukes Avenue open space;

To retain and strengthen existing boundary trees, woodland and important habitats;

To retain existing drainage ditches as part of a sustainable drainage system incorporated within the overall green network.

	No.	SEA Objective	Description of predicted effect	Short term	Duration Medium term	Long term	Frequency	Temporary or permanent	Geographic significance	Magnitude	Level of certainty	Scale of significance	Positive or negative	Mitigation or other action required?	Supporting comments / Proposed mitigation
	7	To conserve and enhance biodiversity	The cluster is currently in arable/pastoral use, with semi-natural habitat limited to the ditch/hedgerow network. Impacts to protected/ notable species (e.g. badger, bats, birds, reptiles) are possible. It includes Brent goose /wader sites F15, F23 and F77 which are of uncertain importance. Further afield are the Portsmouth Harbour SPA/Ramsar/SSSI (c.570m north-east) and Lee-on-Solent Golf Course SINC (c.490m south), although none of these is likely to be directly affected. Small scale negative effects are possible during the construction phase.	-	-		Initial	Con-struction	Local	Medium	Medium	Minor	Negative	Yes	Ecological surveys and assessment will be required to establish which (if any) protected species may be using the site and to design a suitable mitigation strategy, including for Brent goose & waders. Habitats of greatest interest should be retained, e.g. ditches, hedgerows and mature/veteran trees should be incorporated into development layout. New habitats (e.g. tree and hedgerow planting, wildflower meadow and wetland associated with sustainable drainage measures) should be created via landscaping plans, both to reduce landscape & visual impacts, and to increase robustness of existing habitats.
	8	To conserve and manage natural resources (water, land, minerals, agricultural land, materials)	Proposals will need to comply with requirements of D5&D6 regarding sustainability, but resource use is likely to increase over the short and long term (materials during construction, water resources & household waste during operation). Significant parts of the site are ALC Grade 3a (61%), particularly through the south, central and north sections, the majority of which would be lost to development. A similar proportion contains policy-protected minerals deposits (construction sand). Moderate negative effects are predicted.		-	-	Ongoing	Con-struction & Operation	Local	High	Medium	Moderate	Negative	Yes	Soils within built footprint could be removed prior to development for re-use in landscaping and habitat creation elsewhere on site, and commercially viable mineral deposits should be extracted to prevent sterilisation. Waste materials produced during demolition and groundworks should be re-used on site wherever possible, or re-processed off site for future use in aggregates. Designs should incorporate adequate storage space for recycling, and consider providing communal composting facilities. A small scale community orchard or allotment could be considered.
-	9	To strengthen the local economy and provide accessible jobs available to residents of the borough	Construction phase will provide local and accessible employment opportunities; operation phase would be neutral as no employment or other job-creating uses are proposed. Short to medium term positive effects are predicted.	+	+		Initial	Con-struction	Local	Medium	Medium	Minor	Positive	Yes	Opportunities to provide work-based training during construction should be explored; provision for live/work units may be suitable.
	10	To enhance the vitality and viability of centres and respect the settlement hierarchy	Development would not detract from the settlement hierarchy and is likely to support the viability of local centres in south Fareham and Bridgemary, although their vitality could be diminished through coalescence. On balance, minor positive effects are predicted over the long term.	+	+	++	Ongoing	Operation	Local	Medium	Medium	Minor	Positive	No	
	11	To create a healthy and safe community	The proposal has no health, education, leisure, community or cultural elements, but includes play provision and retained sports pitches, areas of open space, and improved pedestrian/cycle access into and through the site, and the site is well located in relation to existing open spaces. Minor positive effects are predicted.	+	+	++	Ongoing	Operation	Local	Medium	Medium	Minor	Positive	Yes	If space permits a fitness trail or outdoor gym facilities could be provided as part of the open space proposals.

Greenfield Cluster 3: ID3133 Newgate Lane South, Fareham

Key Development Quanta: around 475 dwellings of mixed type/tenure at 30-40dph; LEAP, retained sports pitches & road buffer / POS; retained TPOs, treebelts & landscape features; retained ditch network as potential SUDS

Spatial Concept Key Principles:

- Land west of Newgate Lane excluded

To focus vehicular access and movement to Newgate Lane South, with a potential secondary access from Brookers Lane;

To ensure road links between sites within individual ownerships;

To provide a 25m natural greenspace buffer to both Newgate Lane South and HMS Collingwood playing fields;

To provide a central public space(s) that provides a shared and collective focus and sense of place for the new neighbourhood, which includes the equipped children's play-ground and any other community facilities;

To ensure that the central public space(s) is enclosed and overlooked by surrounding development;

To link the central space(s) with the natural greenspace buffers, Brookers Field recreation ground and Tukes Avenue open space;

To retain and strengthen existing boundary trees, woodland and important habitats;

- To retain existing drainage ditches as part of a sustainable drainage system incorporated within the overall green network.

No	SEA Objective	Description of prodicted offect		Duration		F	Temporary	Geographic		Level of	Scale of			Supporting comments / Droposed mitigation
INO.		Description of predicted effect	Short term	Medium term	•	Frequency	permanent	significance	certainty	significance	negative	action required?	supporting comments / Proposed mitigation	

Key							
	Major negative effect Negative Negative effect Severe Severe Positive effect + Scale of significance Major		Negative	Positive			
				Severe			Optimal
The 'Duration' column is noted as:							Major
	Major positive effect	++	is illustrated as:	Moderate			Moderate
	Mixed effects	+/-		Minor			Minor
	Neutral effect			Negligible			Negligible

ID3088 Warsash Maritime Academy Key Development Quanta: c.2.5ha previously developed site proposed for 100 dwellings

				Duration			Temporary	Gaarmankia		Laura La G	Casha af	Desthics	Mitigation	
No.	SEA Objective	Description of predicted effect	Short term	Medium term	Long term	Frequency	or permanent	Geographic significance	Magnitude	Level of certainty	Scale of significance	Positive or negative	or other action required?	Supporting comments / Proposed mitigation
1	To provide good quality and sustainable housing for all	Significant positive effect predicted over the medium to long term, with c.100 dwellings of mixed type/tenure to be provided.	+	++	++	Ongoing	Operation	Local	High	High	Moderate	Positive	No	
2	To conserve and enhance built and cultural heritage	Contains the GII listed buildings at the School of Navigation which would be directly affected by proposals to retain and convert them (subject to feasibility), and whose setting may deteriorate as a result of changed use. However, conversion to residential may be beneficial by providing a long term active use and preventing them from falling into disrepair. Minor mixed effects are predicted.	+/-	+/-	+/-	Ongoing	Con-struction & Operation	Local	Medium	Medium	Minor	Mixed	Yes	It should be possible to reduce negative effects via a high quality design which responds to and enhances the setting of historical features. The listed structures should be retained within the development form and brought into long term active use. A Heritage Statement should be prepared and, where evidence points to potential presence of notable features, mitigation will be required (e.g. recording of special interest features, investigative trenching, watching brief, recovery & interpretation of remains).
3	To conserve and enhance the character of the landscape	The site is within the Lower Hamble Valley LLCA 2.1c and is typified by open coastal amenity land. The LCA concludes that the area is of high sensitivity, has a strong visual relationship with the adjacent high quality river landscape, and the semi-natural habitats at Hook Lake, and has little or no potential to accommodate new development. The mature tree cover, wetlands and open spaces alongside the river within the grounds of the maritime college are also of value and contribute to the setting of the River Hamble. These should be retained as far as possible in any future proposals for redevelopment of the campus land. Reuse of the existing buildings is likely to be compatible with the site's landscape value, although there is a risk of incremental changes in character. Minor negative effects on SEA3 are predicted over the long term.	-			Ongoing	Con-struction & Operation	Local	Medium	High	Minor	Negative	Yes	In order to protect and enhance the character and quality of landscape resources, views and visual amenity, site proposals should (refer to LCA Part 2, LLCA 2.1): - Avoid damage or disturbance to features of recognised landscape/ecological value - Protect and enhance the extensive cover of woodland, trees, hedgerows - Maintain the characteristic mosaic of landscape features along the valley side - Be of a scale and character appropriate to the locality - Avoid tall buildings or large structures that would be particularly prominent in the landscape - Use appropriate native species within new planting schemes - Maintain/enhance the function/quality of the existing GI network, taking opportunities to strengthen and extend access and habitat links
4	To promote accessibility and encourage travel by sustainable means	The site falls wholly or partly within 5 of the 10 key accessibility distances mapped by the Council, but is not particularly well located in relation to GP surgeries or secondary schools (>1200m), community centres or primary schools (>800m). It is close to existing local shops and centres, bus stops, accessible greenspace and play areas. Overall the site has reasonably good accessibility and there are opportunities for sustainable patterns of fravel to develop, although its coastal urban fringe location may encourage car use. Small scale positive effects are predicted over the long term.	+	+	÷	Ongoing	Operation	Local	Low	Medium	Negligible	Positive	Yes	Sustainable transport measures should be maximised (e.g. onsite cycle facilities, strengthened links to public transport). A Travel Plan would help to increase use of sustainable modes and could focus on enhancing bus/cycle access to Swanwick station to reduce reliance on the M27.

ID3088 Warsash Maritime Academy Key Development Quanta: c.2.5ha previously developed site proposed for 100 dwellings

	No.	SEA Objective	Description of predicted effect		Duration		Frequency	Temporary or	Geographic	Magnitude	Level of	Scale of	Positive or	Mitigation or other	Supporting comments / Proposed mitigation
SEA Objectives	5	To minimise carbon emissions and promote adaptation to climate change	Proposals will need to comply with D5&RE1 on carbon reduction & sustainable energy, but construction and operation will both contribute to carbon emissions. The western end of the site is subject to flood risk (28.0%FZ, 27.4%FZ3) and part of its south (7%) falls within the Hook Spit to Workman's Lane CCMA. Minor negative effects are predicted over the long term.	Short term	Medium term	Long term	Ongoing	Con-struction & Operation	Local	Medium	Medium	significance	Negative	action required? Yes	
SE	6	To minimise air, water, light and noise pollution	The site is not subject to significant sources of pollution (e.g. AQMA, M27 or historic landfill) and is not within the SP2, but localised soil contaminants are possible due to previous uses. Adjacent to Solent Maritime SAC / Solent & Soton Water SPA/Ramsar and hence water pollution during remediation/ construction is a risk. Construction is likely to result in minor noise impacts, while minor increases in air and light pollution are predicted for the operational phase.	-	-		Ongoing	Con-struction & Operation	Local	Medium	Medium	Minor	Negative	Yes	Following site investigation, design of remediation strategy should include a CEMP to manage risk of mobilised contaminants entering SAC/SPA/Ramsar via surface water, and to reduce noise impacts. Sustainable transport measures should be incorporated as per the recommendations above (SEA4).
	7	To conserve and enhance biodiversity	The eastern part of the site is dominated by buildings with amenity grassland and mature trees, but the west includes an area of Coastal & Floodplain Grazing Marsh Priority Habitat (30% of site area) with woodland and scrub. Impacts to protected/ notable species (e.g. badger, bats, birds, dormouse, reptiles) are likely. Solent & Soton Water SPA/Ramsar/SSSI, Solent Maritime SAC, Lee-on-Solent to Itchen Estuary SSSI, Hook with Warsash LNR and two Important Brent Goose & Wader sites are all adjacent to the south and west. Further afield are Hook Lake Marshy Grassland (c.40m south) and Hook Park 2 (c.345m south) SINCs, although thesite and re-using existing buildings protects and buffers designated features, but moderate negative effects are nevertheless predicted, particularly during the construction phase.		-	-	Ongoing	Con-struction & Operation	Local	High	Medium	Moderate	Negative	Yes	Ecological surveys and assessment will be required to establish which (if any) protected species may be using the site and to design a suitable mitigation strategy. Loss of Priority Habitats should be avoided, and elsewhere habitats of greatest interest should be retained, e.g. woodland and mature/veteran trees should be incorporated into the layout. New habitats (e.g. woodland, tree/hedgerow planting, wildflower meadow and wetland associated with sustainable drainage measures) should be created via landscaping plans, both to reduce landscape & visual impacts, and to increase robustness of existing habitats.
	8	To conserve and manage natural resources (water, land, minerals, agricultural land, materials)	Proposals will need to comply with requirements of D5&D6 regarding sustainability, but resource use is likely to increase over the short and long term (materials during construction, water resources & household waste during operation). The site is not BMV agricultural land but contains policy-protected minerals deposits towards the western end, although this is outside of the proposed development area. Negligible negative effects are predicted.	-	-	-	Ongoing	Con-struction & Operation	Local	Low	Medium	Negligible	Negative	Yes	Waste materials produced during demolition and groundworks should be re-used on site wherever possible, or re-processed off site for future use in aggregates. Designs should incorporate adequate storage space for recycling, and consider providing communal composting facilities.

ID3088 Warsash Maritime Academy Key Development Quanta: c.2.5ha previously developed site proposed for 100 dwellings

				Duration			Temporary	Geographic		Level of	Scale of	Positive or	Mitigation or other	
NO.	SEA Objective	Description of predicted effect	Short term	Medium term	Long term	Frequency	or permanent	significance	Magnitude	certainty	significance	negative	action required?	Supporting comments / Proposed mitigation
9	To strengthen the local economy and provide accessible jobs available to residents of the borough	Construction phase will provide local and accessible employment opportunities; operation phase would be neutral as no employment or other job-creating uses are proposed. Small scale positive effects are predicted over the short to medium term.	+	+		Initial	Con-struction	Local	Low	Medium	Negligible	Positive		Opportunities to provide work-based training during construction should be explored; provision for live/work units may be suitable.
	To enhance the vitality and viability of centres and respect the settlement hierarchy	Development would not detract from the settlement hierarchy and is likely to support the viability of local centres in south Warsash. Small scale positive effects are predicted over the long term.	+	+	+	Ongoing	Operation	Local	Low	Medium	Negligible	Positive	No	
11	To create a healthy and safe community	The proposal has no specific health, education, leisure, community or cultural elements, but potential for the site to include care home, hotel or leisure uses has been identified. Additional open space would also be provided. The site is well located in relation to existing open spaces. Minor positive effects are predicted.	+	+	++	Ongoing	Operation	Local	Medium	Medium	Minor	Positive	Yes	If space permits a fitness trail or outdoor gym facilities could be provided as part of the open space proposals.

Кеу							
	Major negative effect				Negative	Positive	
	Negative effect	-		Severe			Optimal
The 'Duration' column is noted as:	Positive effect	+	Scale of significance				Major
	Major positive effect	++	is illustrated as:	Moderate			Moderate
	Mixed effects	+/-		Minor			Minor
	Neutral effect			Negligible			Negligible

ID3030 Downend Road East, Portchester

Key Development Quanta: c.21.1ha greenfield site proposed for 350 dwellings

				Duration			Temporary	Geographic		Level of	Scale of	Positive or	Mitigation or other	
No.	SEA Objective	Description of predicted effect	Short term	Medium term	Long term	Frequency	or permanent	significance	Magnitude	certainty	significance	negative	action required?	Supporting comments / Proposed mitigation
1	To provide good quality and sustainable housing for all	Major positive effect predicted over the medium to long term, with c.350 dwellings of mixed type/tenure to be provided.	+	++	++	Ongoing	Operation	Sub-Regional	High	High	Major	Positive	No	
2	To conserve and enhance built and cultural heritage	Fort Nelson scheduled monument, located c.600m north, is unlikely to be directly affected due to its distance from the site. Its setting is unlikely to deteriorate further due to interpositioned development including the M27, although the site would be visible in views south from the Fort. An archaeological Green alert located c.80m north of the site (cremation site near Ellerslie House) could be negatively affected by the scale of development proposed (either directly or its setting): Green alert areas are archaeological sites of known complexity but for which there is not yet a known extent. However, this is within the M27 alignment, and so is likely to have already been documented, protected or destroyed. The nearby Down End Chalk PI (geological) SSS I may contain Palaeolithic remains which would require preservation/ interpretation if affected. Minor negative effects are predicted.	-			Initial	Con-struction	Local	Medium	Low	Minor	Negative	Yes	It should be possible to reduce negative effects via a high quality design which responds to and enhances the setting of historical features, and through structural landscaping. A Heritage Statement should be prepared and, where evidence points to potential presence of notable features, mitigation will be required (e.g. recording of special interest features, investigative trenching, watching brief, recovery & interpretation of remains).
3	To conserve and enhance the character of the landscape	The site is within the Portsdown LLCA 11.3c and is typified by open arable downs of fringe character, forming an area of 'captured' farmland bounded by roads (including the M27), railway and urban areas. The LCA concludes that the area is of lower sensitivity, although the middle and upper slopes are visible in the far distance from over 1km to the south. There is better scope to accommodate new development outside of the site to the south by locating it towards the lower part of the slope (maintaining a sense of green backdrop along the skyline) and through new planting to reinstate former field boundaries and landscape features (e.g. belts of trees and copses) to break up and provide screening of development in views from the south. Significant effects are likely, both during construction and through impacts on the setting of Portchester. Moderate negative effects on SEA3 are predicted over the long term, even with mitigation.	-			Ongoing	Con-struction & Operation	Local	High	High	Moderate	Negative		An LVIA should be carried out to assess and mitigate impacts to sensitive landscape features. In order to protect and enhance the character and quality of landscape resources, views and visual amenity, site proposals should (refer to LCA Part 2, LLCA 11.3): - Avoid significant modification of natural contours through cut & fill operations - Avoid damage or disturbance to features of recognised value e.g. Downend Chalk Pit (geological) SSSI - Locate development towards the lower part of the slops instead of the site as proposed, to maintain the setting of Portchester - Reinstate former field boundaries, and create substantial new woodland belts and copses to break up and provide screening to new development - Use appropriate native species characteristic of diverse chalk landscapes within new planting schemes - Maintain/enhance the function/quality of the existing GI network, taking opportunities to strengthen and extend access and habitat links

ID3030 Downend Road East, Portchester Key Development Quanta: c.21.1ha greenfield site proposed for 350 dwellings

					Duration		_	Temporary	Geographic		Level of	Scale of	Positive or	Mitigation or other	
	No.	SEA Objective	Description of predicted effect	Short term	Medium term	Long term	Frequency	or permanent	significance	Magnitude	certainty	significance	negative	action required?	Supporting comments / Proposed mitigation
SEA Objectives	4	To promote accessibility and encourage travel by sustainable means	The site falls wholly or partly within 7 of the 10 key accessibility distances mapped by the Council, but is not particularly well located in relation to community centres or local shops (>800m). It is close to GP surgeries, secondary/ primary schools, local centres, play equipment, bus stops and accessible greenspace. Overall the site has relatively good accessibility and there are opportunities for sustainable patterns of travel to develop, although its proximity to the M27 may detract from this. Small scale positive effects are predicted over the long term.		+	÷	Ongoing	Operation	Local	Low	Medium	Negligible	Negative	Yes	Sustainable transport measures should be maximised (e.g. onsite cycle facilities, strengthened links to public transport). A Travel Plan would help to increase use of sustainable modes and could focus on enhancing bus/cycle access to Portchester station.
SEA Ob	5	To minimise carbon emissions and promote adaptation to climate change	Proposals will need to comply with D5&RE1 on carbon reduction & sustainable energy. But scale of development and associated traffic emissions are likely to lead to minor significant impacts, particularly during construction phases. Site not subject to flood risk and is generally neutral in relation to adaptation.		-	-	Ongoing	Con-struction & Operation	Local	Medium	Medium	Minor	Negative	Yes	District heating type initiatives could be particularly suitable for larger sites. Designs should consider use of renewable energy (e.g. solar thermal/PV, micro wind, ground source heat, CHP etc.) and provide electric vehicle charging points. Areas of tree cover (carbon sink, urban cooling) should be created. Sustainable drainage measures will be required to demonstrate how surface water run-off will be attenuated to avoid increasing flood risk on site or in surrounding area.
	6	To minimise air, water, light and noise pollution	The site is subject to potential sources of pollution. It partly (c.2%) overlaps with the Down End Quarry historic landfill and localised soil contaminants are possible. It is adjacent to the M27 which will be a long term source of air and noise pollution for future residents. It is not within an AQMA or the SPZ. Construction is likely to result in minor noise impacts, while minor increases in air and light pollution are predicted for the operational phase.				Ongoing	Con-struction & Operation	Local	High	Medium	Moderate	Negative	Yes	Noise and pollution attenuation measures will be required to protect future residents from the effects of the M27. Following site investigation, design of remediation strategy should include a CEMP to manage risk of mobilising contaminants, and to reduce noise impacts during construction. Sustainable transport measures should be incorporated as per the recommendations above (SEA4).
	7	To conserve and enhance biodiversity	The site is currently in arable use and does not contain any areas of Priority Habitat, although woodland and hedgerow are present at the northern and southern boundaries. Impacts to protected/ notable species (e.g. badger, bats, birds) are possible. The site is adjacent to Down End Chalk Pti (geological) SSSI (c.5m north). Further afield are Portsmouth Harbour SPA/Ramsar/SSSI (c.900m south-west) and Down End Road Verge SINC (c.310m north), although none of these is likely to be directly affected. Negligible negative effects are predicted.	-			Initial	Con-struction	Local	Negligible	Medium	Negligible	Negative	Yes	Ecological surveys and assessment will be required to establish which (if any) protected species may be using the site and to design a suitable mitigation strategy. Hedgerow and woodland habitats to the north and south should be protected. New habitats (e.g. tree and hedgerow planting, wildflower meadow and wetland associated with sustainable drainage measures) should be created via landscaping plans, both to reduce landscape & visual impacts, and to increase robustness of existing habitats.

ID3030 Downend Road East, Portchester Key Development Quanta: c.21.1ha greenfield site proposed for 350 dwellings

No	SEA Objective	Description of predicted effect		Duration		Frequency	Temporary or	Geographic	Magnitude	Level of		Positive or	Mitigation or other	Supporting comments / Proposed mitigation
NO.			Short term	Medium term	Long term	Trequency	permanent	significance	Magnitude	certainty	significance	negative	action required?	Supporting comments / Proposed mitigation
8	To conserve and manage natural resources (water, land, minerals, agricultural land, materials)	Proposals will need to comply with requirements of D5&D6 regarding sustainability, but resource use is likely to increase over the short and long term (materials during construction, water resources & household waste during operation). The central part of the site contains significant areas of ALC Grade 3a (59%) and a policy-protected minerals site (19%), the majority of which would be lost to development. Moderate negative effects are predicted.		-	-	Ongoing	Con-struction & Operation	Local	High	Medium	Moderate	Negative	Yes	Soils within built footprint could be removed prior to development for re-use in landscaping and habitat creation elsewhere on site, and commercially viable mineral deposits should be extracted to prevent sterilisation. Waste materials produced during demolition and groundworks should be re-used on site wherever possible, or re-processed off site for future use in aggregates. Designs should incorporate adequate storage space for recycling, and consider providing communal composting facilities. A small scale community orchard or allotment could be considered.
9	To strengthen the local economy and provide accessible jobs available to residents of the borough	Construction phase will provide local and accessible employment opportunities; operation phase would be neutral as no employment or other job-creating uses are proposed. Small scale positive effects are predicted over the short to medium term.	+	+		Initial	Con-struction	Local	Low	Medium	Negligible	Positive	Yes	Opportunities to provide work-based training during construction should be explored; provision for live/work units may be suitable.
10	To enhance the vitality and viability of centres and respect the settlement hierarchy	Development would not detract from the settlement hierarchy and is likely to support the viability of local centres in Portchester. Minor positive effects are predicted over the long term.	+	+	++	Ongoing	Operation	Local	Medium	Medium	Minor	Positive	No	
11	To create a healthy and safe community	The proposal has no health, education, leisure, community or cultural elements, but includes open space provision and improved pedestrian/cycle access into and through the site (to be confirmed). The site is well located in relation to existing open spaces (e.g. Wicor Lane, Cams Hall, Dore Avenue). Minor positive effects are predicted.	+	+	++	Ongoing	Operation	Local	Medium	Medium	Minor	Positive	Yes	If space permits a fitness trail or outdoor gym facilities could be provided as part of the open space proposals.

	Кеу							
		Major negative effect				Negative	Positive	
		Negative effect	-		Severe			Optimal
-	The 'Duration' column is noted as:	Positive effect	+	Scale of significance				Major
		Major positive effect	++	is illustrated as:	Moderate			Moderate
		Mixed effects	+/-		Minor			Minor
		Neutral effect			Negligible			Negligible

ID3105 Funtley Road North, Fareham Key Development Quanta: c.1.0ha greenfield site proposed for 23 dwellings at 20-30dph

					Duration			Temporary	Coorrenhia		Level of	Scale of	Positive or	Mitigation	
	No.	SEA Objective	Description of predicted effect	Short	Medium	Long	Frequency	or permanent	Geographic significance	Magnitude	certainty	significance	negative	or other action	Supporting comments / Proposed mitigation
	1	To provide good quality and sustainable housing for all	Significant positive effect predicted over the medium to long term, with 27 dwellings of mixed type/tenure to be provided.	term +	++	++	Ongoing	Operation	Local	High	High	Minor	Positive	required?	
	2	To conserve and enhance built and cultural heritage	No known heritage or archaeological features on site or within 500m. No significant effects predicted.									Neutral		No	
	3	To conserve and enhance the character of the landscape	The site is within the Meon Valley LLCA 6.2b and is typified by mixed farmland and woodland. The LCA concludes that the area is of high sensitivity, but perhaps less sensitive than the Meon Valley south of the M27, being formed pastures and horse paddocks with somewhat scruffy, fringe character, bordered by woodland and the anomalous area of residential development north of Funtley Road adjacent to the railway line. There is scope to accommodate development on the site provided that it is of a similar character and scale as nearby development and sensitively integrated within the landscape. Minor negative effects are predicted over the long term.	-			Ongoing	Con-struction & Operation	Local	Medium	Medium	Minor	Negative	Yes	An LVIA should be carried out to assess and mitigate impacts to sensitive landscape features. In order to protect and enhance the character and quality of landscape resources, views and visual amenity, site proposals should (refer to LCA Part 2, LLCA 6.2): - Avoid damage or disturbance to features of recognised landscape/ecological value - Protect and enhance the extensive cover of woodland, trees, hedgerows to maximise its screening, landscape and wildlife potential - Maintain the secluded, rural and unspoilt character of the valley landscape - Be of small scale and carefully integrated within the existing field pattern, strongly enclosed by vegetation - Maintain/enhance the function/quality of the existing of network, taking opportunities to strengthen and extend access and habitat links
	4	To promote accessibility and encourage travel by sustainable means	The site falls wholly or partly within 3 of the 10 key accessibility distances mapped by the Council, but is not particularly well located in relation to GP surgeries, secondary schools or local centres (>1200m), community centres or primary schools (>800m). It is close to play equipment, bus stops and accessible greenspace. Overall the site has relatively poor accessibility and future travel patterns are likely to be car-oriented. Minor negative effects are predicted over the long term.		-	-	Ongoing	Operation	Local	Medium	Medium	Minor	Negative	Yes	Sustainable transport measures should be maximised (e.g. onsite cycle facilities, strengthened links to public transport). A Travel Plan would help to increase use of sustainable modes and could focus on enhancing bus/cycle access to Fareham station.
SEA Objectives	5	To minimise carbon emissions and promote adaptation to climate change	Proposals will need to comply with D5&RE1 on carbon reduction & sustainable energy, but development and associated traffic emissions are likely to lead to minor significant impacts. Site is not subject to flood risk and is generally neutral in relation to adaptation.	-	-	-	Ongoing	Con-struction & Operation	Local	Low	Medium	Negligible	Negative	Yes	Designs should consider use of renewable energy (e.g. solar thermal/PV, micro wind, ground source heat, CHP etc.) and provide electric vehicle charging points. Areas of tree cover (carbon sink, urban cooling) should be created. Sustainable drainage measures will be required to demonstrate how surface water run- off will be attenuated to avoid increasing flood risk on site or in surrounding area.
SE	6	To minimise air, water, light and noise pollution	The site is not subject to significant sources of pollution (e.g. AQMA, M27 or historic landfill) and is not within the SPZ. Construction is likely to result in minor noise impacts, while minor increases in air and light pollution are predicted for the operational phase.	-	-	-	Ongoing	Con-struction & Operation	Local	Low	Medium	Negligible	Negative	Yes	Sustainable transport measures should be incorporated as per the recommendations above (SEA4).

ID3105 Funtley Road North, Fareham Key Development Quanta: c.1.0ha greenfield site proposed for 23 dwellings at 20-30dph

Ne	SEA Objective	Description of predicted effect		Duration		F	Temporary	Geographic	Magnitude	Level of	Scale of	Positive or	Mitigation or other	Currenting comments / Dreneoud mitigation
NO.	SEA Objective	Description of predicted effect	Short term	Medium term	Long term	Frequency	or permanent	significance	wagnitude	certainty	significance	negative	action required?	Supporting comments / Proposed mitigation
7	To conserve and enhance biodiversity	The site is currently in pastoral use and does not contain any areas of Priority Habitat, although treelines and hedgerow are present at the boundaries. Impacts to protected/ notable species (e.g. amphibians, badger, bats, birds, reptiles) are possible. There are no designated sites nearby, other than the adjacent Funtley Triangle SINC which may be subject to minor disturbance. Negligible negative effects are predicted.	-			Initial	Con-struction	Local	Negligible	Medium	Negligible	Negative	Yes	Ecological surveys and assessment will be required to establish which (if any) protected species may be using the site and to design a suitable mitigation strategy. Hedgerow and treeline habitats to the boundaries should be protected. New habitats (e.g. tree and hedgerow planting, wildflower meadow and welland associated with sustainable drainage measures) should be created via landscaping plans, both to reduce landscape & visual impacts, and to increase robustness of existing habitats.
8	To conserve and manage natural resources (water, land, minerals, agricultural land, materials)	Proposals will need to comply with requirements of D5&D6 regarding sustainability, but resource use is likely to increase over the short and long term (materials during construction, water resources & household waste during operation). The site is ALC Grade 3 and policy-protected minerals deposits are present (40% of area), the majority of which would be lost to development. Minor negative effects are predicted.		-	-	Ongoing	Con-struction & Operation	Local	Medium	Medium	Minor	Negative	Yes	Soils within built footprint could be removed prior to development for re-use in landscaping and habitat creation elsewhere on site, and commercially viable mineral deposits should be extracted to prevent sterilisation. Waste materials produced during demolition and groundworks should be re-used on site wherever possible, or re-processed off site for future use in aggregates. Designs should incorporate adequate storage space for recycling, and consider providing communal composting facilities.
	To strengthen the local economy and provide accessible jobs available to residents of the borough	Construction phase will provide local and accessible employment opportunities; operation phase would be neutral as no employment or other job-creating uses are proposed. Small scale positive effects are predicted over the short to medium term.	+	+		Initial	Con-struction	Local	Low	Medium	Negligible	Positive	Yes	Opportunities to provide work-based training during construction should be explored; provision for live/work units may be suitable.
	To enhance the vitality and viability of centres and respect the settlement hierarchy	Development would not detract from the settlement hierarchy and is likely to support the viability of local centres in Funtley and Fareham. Small scale positive effects are predicted over the long term.	+	+	+	Ongoing	Operation	Local	Low	Medium	Negligible	Positive	No	
11	To create a healthy and safe community	The proposal has no health, education, leisure, community or cultural elements, but some of these services are relatively accessible from the site. The site is reasonably well located in relation to existing open spaces. No significant effects are predicted.									Neutral		No	

Кеу								
		Major negative effect				Negative	Positive	
		Negative effect	-		Severe			Optimal
The 'Duration' column is ne	oted as:	Positive effect	+	Scale of significance				Major
		Major positive effect	++	is illustrated as:	Moderate			Moderate
		Mixed effects	+/-		Minor			Minor
		Neutral effect			Negligible			Negligible

ID3121 Funtley Road South, Fareham Key Development Quanta: c.3.5ha mainly greenfield site proposed for 55 dwellings at 20-30dph

					Duration			Temporary	a 11					Mitigation	
	No.	SEA Objective	Description of predicted effect	Short	Medium	Long	Frequency	or	Geographic significance	Magnitude	Level of certainty	Scale of significance	Positive or negative	or other action	Supporting comments / Proposed mitigation
	1	To provide good quality and sustainable housing for all	Significant positive effect predicted over the medium to long term, with 53 dwellings of mixed type/tenure to be provided.	term +	term ++	term ++	Ongoing	Operation	Local	High	High	Minor	Positive	required?	
	2	To conserve and enhance built and cultural heritage	No known heritage or archaeological features on site or nearby: the only feature within 500m is the Church of St Francis GII listed building c.495m east. No significant effects predicted.									Neutral		No	
	3	To conserve and enhance the character of the landscape	The site is within the Meon Valley LLCA 6.2b and is typified by mixed farmland and woodland. The LCA concludes that the area is of high sensitivity, but perhaps less sensitive than the Meon Valley south of the M27, being formed pastures and horse paddocks with somewhat scruffy, fringe character, bordered by woodland and the anomalous area of residential development north of Funtley Road adjacent to the railway line. There is scope to accommodate development on the site provided that it is of a similar character and scale as nearby development and sensitively integrated within the landscape. Minor negative effects are predicted over the long term.	-		-	Ongoing	Con-struction & Operation	Local	Medium	Medium	Minor	Negative	Yes	An LVIA should be carried out to assess and mitigate impacts to sensitive landscape features. In order to protect and enhance the character and quality of landscape resources, views and visual amenity, site proposals should (refer to LCA Part 2, LLCA 6.2): - Avoid damage or disturbance to features of recognised landscape/ecological value - Protect and enhance the extensive cover of woodland, trees, hedgerows to maximise its screening, landscape and wildlife potential - Maintain the secluded, rural and unspoilt character of the valley landscape - Be of small scale and carefully integrated within the existing field pattern, strongly enclosed by vegetation - Maintain/enhance the function/quality of the existing GI network, taking opportunities to strengthen and extend access and habitat links
	4	To promote accessibility and encourage travel by sustainable means	The site falls wholly or partly within 3 of the 10 key accessibility distances mapped by the Council, but is not particularly well located in relation to GP surgeries, secondary schools or local centres (>1200m), community centres or primary schools (>800m). It is close to play equipment, bus stops and accessible greenspace. Overall the site has relatively poor accessibility and future travel patterns are likely to be car-oriented. Minor negative effects are predicted over the long term.		-	-	Ongoing	Operation	Local	Medium	Medium	Minor	Negative	Yes	Sustainable transport measures should be maximised (e.g. onsite cycle facilities, strengthened links to public transport). A Travel Plan would help to increase use of sustainable modes and could focus on enhancing bus/cycle access to Fareham station.
SEA Objectives	5	To minimise carbon emissions and promote adaptation to climate change	Proposals will need to comply with D5&RE1 on carbon reduction & sustainable energy, but development and associated traffic emissions are likely to lead to minor significant impacts. Site is not subject to flood risk and is generally neutral in relation to adaptation.	-	-	-	Ongoing	Con-struction & Operation	Local	Low	Medium	Negligible	Negative	Yes	Designs should consider use of renewable energy (e.g. solar thermal/PV, micro wind, ground source heat, CHP etc.) and provide electric vehicle charging points. Areas of tree cover (carbon sink, urban cooling) should be retained / re-provided. Sustainable drainage measures will be required to demonstrate how surface water run-off will be attenuated to avoid increasing flood risk on site or in surrounding area.
SEA OI	6	To minimise air, water, light and noise pollution	The cluster is not subject to significant sources of pollution (e.g. AQMA, M27 or historic landfill) and is not within the SPZ. Construction is likely to result in minor noise impacts, while minor increases in air and light pollution are predicted for the operational phase.	-	-	-	Ongoing	Con-struction & Operation	Local	Low	Medium	Negligible	Negative	Yes	Sustainable transport measures should be incorporated as per the recommendations above (SEA4).

UJE

ID3121 Funtley Road South, Fareham Key Development Quanta: c.3.5ha mainly greenfield site proposed for 55 dwellings at 20-30dph

Nie		Description of an allot of offset		Duration	I	-	Temporary	Geographic	No	Level of	Scale of	Positive or	Mitigation or other	
INO.	SEA Objective	Description of predicted effect	Short term	Medium term	Long term	Frequency	or permanent	significance	Magnitude	certainty	significance	negative	action required?	Supporting comments / Proposed mitigation
7	To conserve and enhance biodiversity	The site is currently in agricultural use and does not contain any areas of Priority Habitat, although woodland and hedgerow are present in the middle of the site and at the boundaries. Impacts to protected/ notable species (e.g. amphibians, badger, bats, birds, dormouse, reptiles) are possible. The site partly overlaps (9%) with Great Beamond Coppice SINC / ancient woodland which continues off-site to the south-east, and may be subject to minor disturbance. There are no other designated sites nearby. Minor negative effects are predicted.	-	-	-	Ongoing	Con-struction & Operation	Local	Medium	Medium	Minor	Negative	Yes	SINC and ancient woodland habitats within the site should be retained and buffered from the impacts of development, both during construction and operation. Ecological surveys and assessment will be required to establish which (if any) protected species may be using the site and to design a suitable mitigation strategy. Hedgerow and treeline habitats to the boundaries should be protected. New habitats (e.g. tree and hedgerow planting, wildflower meadow and welland associated with sustainable drainage measures) should be created via landscaping plans, both to reduce landscape & visual impacts, and to increase robustness of existing habitats.
	To conserve and manage natural resources (water, land, minerals, agricultural land, materials)	Proposals will need to comply with requirements of DS&D6 regarding sustainability, but resource use is likely to increase over the short and long term (materials during construction, water resources & household waste during operation). Significant parts of the site (76%) are ALC Grade 3, the majority of which would be lost to development. No policy- protected minerals deposits would be affected. Negligible negative effects are predicted.	-	-	-	Ongoing	Con-struction & Operation	Local	Low	Medium	Negligible	Negative		Soils within built footprint could be removed prior to development for re-use in landscaping and habitat creation elsewhere on site. Waste materials produced during demolition and groundworks should be re-used on site wherever possible, or re-processed off site for future use in aggregates. Designs should incorporate adequate storage space for recycling, and consider providing communal composting facilities.
	To strengthen the local economy and provide accessible jobs available to residents of the borough	Construction phase will provide local and accessible employment opportunities; operation phase would be neutral as no employment or other job-creating uses are proposed. Small scale positive effects are predicted over the short to medium term.	+	+		Initial	Con-struction	Local	Low	Medium	Negligible	Positive	Yes	Opportunities to provide work-based training during construction should be explored; provision for live/work units may be suitable.
	To enhance the vitality and viability of centres and respect the settlement hierarchy	Development would not detract from the settlement hierarchy and is likely to support the viability of local centres in Funtley and Fareham. Small scale positive effects are predicted over the long term.	+	+	+	Ongoing	Operation	Local	Low	Medium	Negligible	Positive	No	
11	To create a healthy and safe community	The proposal has no specific health, education, leisure, community or cultural elements, but some of these services are relatively accessible from the site, and potential for the site to provide a village hall and local shop has been identified. In addition, a new open space / village green and LEAP will be provided. The site is reasonably well located in relation to existing open spaces. Minor positive effects are predicted.	+	+	++	Ongoing	Operation	Local	Medium	Medium	Minor	Positive	No	

Кеу							
	Major negative effect				Negative	Positive	
	Negative effect	-		Severe			Optimal
The 'Duration' column is noted as:	Positive effect	+	Scale of significance	Major			Major
	Major positive effect	++	is illustrated as:	Moderate			Moderate
	Mixed effects	+/-		Minor			Minor
	Neutral effect			Negligible			Negligible

ID3013 Pinks Hill (south-east), Fareham Key Development Quanta: c.4.6ha greenfield site proposed for 80 dwellings at 20-30dph (sites 3013 and 1352 together form site 1998)

					Duration	I.		Temporary	Geographic		Level of	Scale of	Positive or	Mitigation or other	
Ν	۷o.	SEA Objective	Description of predicted effect	Short term	Medium term	Long term	- Frequency	or permanent	significance	Magnitude	certainty	significance	negative	action required?	Supporting comments / Proposed mitigation
	1	To provide good quality and sustainable housing for all	Significant positive effect predicted over the medium to long term, with 85 dwellings of mixed type/tenure to be provided.	+	++	++	Ongoing	Operation	Local	High	High	Minor	Positive	No	
	2	To conserve and enhance built and cultural heritage	Two archaeological Green alerts are located on site (pillboxes at Fort Wallington) and could be negatively affected by the scale of development proposed (either directly or their setting): Green alert areas are archaeological sites of known complexity but for which there is not yet a known extent. Another three Green alerts are within 300m, and Fort Wallington GII listed building is c.155m west, with a further seven GII listed buildings between 200m and 500m away, mainly to the south and west. In addition, Cams Hall and Fareham High Street conservation areas are c.290m to the south/south-west, and Wallington conservation area is c.440m north- west. The settings of these features could be negatively affect by the proposal. Minor negative effects are predicted over the short and long term.	-		-	Ongoing	Con-struction & Operation	Local	High	Medium	Moderate	Negative	Yes	It should be possible to reduce negative effects via a high quality design which responds to and enhances the setting of historical features, and through structural landscaping. A Heritage Statement should be prepared and, where evidence points to potential presence of notable features, mitigation will be required (e.g. recording of special interest features, investigative trenching, watching brief, recovery & interpretation of remains).
	3	To conserve and enhance the character of the landscape	The site is within the Portsdown LLCA 11.4 and is typified by open arable downs of fringe character, severed from the wider chalk landscape by the M27. The LCA concludes that the area is of low sensitivity due to the presence of large-scale industrial/ commercial buildings and infrastructure with associated parking, the urban character of signage, lighting, road treatments and site entrances, litter, odour from the recycling/waste transfer station, and the visibility of existing residential development. There is scope to accommodate development without unacceptable adverse effects on valuable landscape resources, and opportunities to mitigate the effects of change by appropriate strengthening of the existing landscape framework. However, there may be a case for retaining the open, undeveloped character of the fields on the eastern side to allow the distinctive topography of the chalk spur and the commanding position and setting of the former Fort to be appreciated. Minor negative effects are predicted over the long term.	-		-	Ongoing	Con-struction & Operation	Local	Medium	Medium	Minor	Negative	Yes	An LVIA should be carried out to assess and miligate impacts to sensitive landscape features. In order to protect and enhance the character and quality of landscape resources, views and visual amenity, site proposals should (refer to LCA Part 2, LLCA 11.4): - Avoid significant modification of natural contours through cut & fill operations - Retain and reinforce the existing structure of trees and established vegetation along field boundaries, roads and elsewhere. - Locate development in areas enclosed by existing vegetation or which are less visible - Be well integrated and visually contained by existing vegetation or new planting, or vegetated bunds, to minimise impacts on views and visual amenity. - Be of a scale and character appropriate to existing development in the area. - Avoid tall buildings or structures that would be overly intrusive in this elevated location. - Use appropriate native species characteristic of diverse chalk landscapes within new planting schemes - Maintain/enhance the function/quality of the existing G network, taking opportunities to strengthen and extend access and habitat links

ID3013 Pinks Hill (south-east), Fareham Key Development Quanta: c.4.6ha greenfield site proposed for 80 dwellings at 20-30dph (sites 3013 and 1352 together form site 1998)

					Duration			Temporary	Coographia		Level of	Scale of	Positive or	Mitigation or other	
	No.	SEA Objective	Description of predicted effect	Short term	Medium term	Long term	Frequency	or permanent	Geographic significance	Magnitude	certainty	significance	negative	action required?	Supporting comments / Proposed mitigation
ectives		To promote accessibility and encourage travel by sustainable means	The site falls wholly or partly within 7 of the 10 key accessibility distances mapped by the Council, but is not particularly well located in relation to local shops, primary schools or play equipment (>800m). It is close to existing GP surgeries, secondary schools, local/ community centres, bus stops, and accessible greenspace. Overall the site has reasonably good accessibility and there are opportunities for sustainable patterns of travel to develop, although its position in close proximity to the M27 is likely to encourage car use. Mixed effects are predicted.	+/-	+/-	+/-	Ongoing	Operation	Local	Low	Medium	Negligible	Mixed	Yes	Sustainable transport measures should be maximised (e.g. onsite cycle facilities, strengthened links to public transport). A Travel Plan would help to increase use of sustainable modes and could focus on enhancing bus/cycle access to Fareham station to reduce reliance on the M27.
SEA Objectives		To minimise carbon emissions and promote adaptation to climate change	Proposals will need to comply with D5&RE1 on carbon reduction & sustainable energy, but development and associated traffic emissions are likely to lead to minor significant impacts. Site is not subject to flood risk and is generally neutral in relation to adaptation.	-	-	-	Ongoing	Con-struction & Operation	Local	Low	Medium	Negligible	Negative	Yes	Designs should consider use of renewable energy (e.g. solar thermal/PV, micro wind, ground source heat, CHP etc.) and provide electric vehicle charging points. Areas of tree cover (carbon sink, urban cooling) should be retained / re-provided. Sustainable drainage measures will be required to demonstrate how surface water run-off will be attenuated to avoid increasing flood risk on site or in surrounding area, but without resulting in impacts to groundwater quality within the SPZ.
	6	To minimise air, water, light and noise pollution	The site is undeveloped and there are no known sources of land contamination, but its position within the SPZ presents a risk of groundwater pollution. Construction is likely to result in minor noise impacts, while minor increases in air and light pollution are predicted for the operational phase.	-	-	-	Ongoing	Con-struction & Operation	Local	Medium	Medium	Minor	Negative		Following site investigation, design of remediation strategy should include a CEMP to manage risk of mobilising contaminants to ground water resources, and to reduce noise impacts during construction. Sustainable transport measures should be incorporated as per the recommendations above (SEA4).
	7	To conserve and enhance biodiversity	The site is currently in agricultural use and does not contain any areas of Priority Habitat, although woodland and hedgerow are present at the boundaries. Impacts to protected/ notable species (e.g. amphibians, badger, bats, birds, reptiles) are possible. Further afield are the Portsmouth Harbour SPA/Ramsar/SSSI (c.290m south) and Wallington Way (c.225m west) and Wallington Meadow (c.460m north- west) SINCs, although none of these is likely to be directly affected. Negligible negative effects are predicted.	-			Initial	Con-struction	Local	Negligible	Medium	Negligible	Negative	Yes	Ecological surveys and assessment will be required to establish which (if any) protected species may be using the site and to design a suitable mitigation strategy. Hedgerow and treeline habitats to the boundaries should be protected. New habitats (e.g. tree and hedgerow planting, wildflower meadow) should be created via landscaping plans, both to reduce landscape & visual impacts, and to increase robustness of existing habitats.

ID3013 Pinks Hill (south-east), Fareham Key Development Quanta: c.4.6ha greenfield site proposed for 80 dwellings at 20-30dph (sites 3013 and 1352 together form site 1998)

NIE	CEA Oblighter			Duration		F	Temporary	Geographic	Manual trade	Level of	Scale of	Positive or	Mitigation or other	
NO.	SEA Objective	Description of predicted effect	Short term	Medium term	Long term	Frequency	or permanent	significance	Magnitude	certainty	significance	negative	action required?	Supporting comments / Proposed mitigation
8	To conserve and manage natural resources (water, land, minerals, agricultural land, materials)	Proposals will need to comply with requirements of D5&D6 regarding sustainability, but resource use is likely to increase over the short and long term (materials during construction, water resources & household waste during operation). The majority of the site is ALC Grade 2 (93%) and a policy-protected minerals site (25%) and minerals deposits (100%), the majority of which would be lost or sterilised by development. The site lies within the SPZ. Moderate negative effects are predicted.			-	Ongoing	Con-struction & Operation	Local	High	Medium	Moderate	Negative	Yes	Soils within built footprint could be removed prior to development for re-use in landscaping and habitat creation elsewhere on site, and commercially viable mineral deposits should be extracted to prevent sterilisation. Pollution protection measures will be required to avoid impacts to ground water resources. Waste materials produced during demolition and groundworks should be re-used on site wherever possible, or re-processed off site for future use in aggregates. Designs should incorporate adequate storage space for recycling, and consider providing communal composting facilities. A small scale community orchard or allotment could be considered.
9	To strengthen the local economy and provide accessible jobs available to residents of the borough	Construction phase will provide local and accessible employment opportunities. Small scale employment will be provided to the north of the site to buffer residential uses from the WTS; this will also provide some minor benefits to SEA9 during operation. Small scale positive effects are predicted over the long term.	+	+	+	Ongoing	Con-struction & Operation	Local	Low	Medium	Negligible	Positive		Opportunities to provide work-based training during construction should be explored; provision for live/work units may be suitable.
10	To enhance the vitality and viability of centres and respect the settlement hierarchy	Development would not detract from the settlement hierarchy and is likely to support the viability of local centres in Wallington and Fareham. Small scale positive effects are predicted over the long term.	+	+	+	Ongoing	Operation	Local	Low	Medium	Negligible	Positive	No	
11	To create a healthy and safe community	The proposal has no health, education, leisure, community or cultural elements, but some of these services are relatively accessible from the site. A new area of open space is to be provided east of the site to buffer residential uses from the A27. The site is reasonably well located in relation to existing open spaces. Minor positive effects are predicted.	+	+	++	Ongoing	Operation	Local	Medium	Medium	Minor	Positive	No	

Кеу							
	Major negative effect				Negative	Positive	
	Negative effect	-		Severe			Optimal
The 'Duration' column is noted as:	Positive effect	+	Scale of significance				Major
	Major positive effect	++	is illustrated as:	Moderate			Moderate
	Mixed effects	+/-		Minor			Minor
	Neutral effect			Negligible			Negligible

ID1352 Pinks Hill (north-west), Fareham Key Development Quanta: c.0.7ha greenfield site proposed for 17 dwellings at 20-30dph (sites 3013 and 1352 together form site 1998)

					Duration			Temporary	Geographic		Level of	Scale of	Positive or	Mitigation or other	
1	No.	SEA Objective	Description of predicted effect	Short	Medium	Long	Frequency	/ or permanent	significance	Magnitude	certainty	significance	negative	action	Supporting comments / Proposed mitigation
	1	To provide good quality and sustainable housing for all	Significant positive effect predicted over the medium to long term, with 15 dwellings of mixed type/tenure to be provided.	term +	term ++	term ++	Ongoing	Operation	Local	High	High	Minor	Positive	required?	
	2	To conserve and enhance built and cultural heritage	Fort Wallington GII listed building is c.155m west, with a further six GII listed buildings between 200m and 500m away, mainly to the south and west. Four archaeological Green alerts (Fort Wallington and pillboxes) are located within 300m; Green alert areas are archaeological sites of known complexity but for which there is not yet a known extent. In addition, Wallington conservation area is c.440m north-west. The settings of these features could be negatively affect by the proposal. Minor negative effects are predicted over the short and long term.		-	-	Ongoing	Con-struction & Operation	Local	Medium	Medium	Minor	Negative	Yes	It should be possible to reduce negative effects via a high quality design which responds to and enhances the setting of historical features, and through structural landscaping. A Heritage Statement should be prepared and, where evidence points to potential presence of notable features, mitigation will be required (e.g. recording of special interest features, investigative trenching, watching brief, recovery & interpretation of remains).
	3	To conserve and enhance the character of the landscape	The site is within the Portsdown LLCA 11.4 and is typified by open arable downs of fringe character, severed from the wider chalk landscape by the M27. The LCA concludes that the area is of low sensitivity due to the presence of large-scale industrial/ commercial buildings and infrastructure with associated parking, the urban character of signage, lighting, road treatments and site entrances, litter, odour from the recycling/waste transfer station, and the visibility of existing residential development. There is scope to accommodate development without unacceptable adverse effects on valuable landscape resources, and opportunities to mitigate the effects of change by appropriate strengthening of the existing landscape framework. However, there may be a case for retaining the open, undeveloped character of the fields on the eastern side to allow the distinctive topography of the chalk spur and the commanding position and setting of the former Fort to be appreciated. Minor negative effects are predicted over the long term.			-	Ongoing	Con-struction & Operation	Local	Medium	Medium	Minor	Negative	Yes	 An LVIA should be carried out to assess and mitigate impacts to sensitive landscape features. In order to protect and enhance the character and quality of landscape resources, views and visual amenity, site proposals should (refer to LCA Part 2, LLCA 11.4): Avoid significant modification of natural contours through cut & fill operations Retain and reinforce the existing structure of trees and established vegetation along field boundaries, roads and elsewhere. Locate development in areas enclosed by existing vegetation or which are less visible Be well integrated and visually contained by existing vegetation or which are less visible Be well integrated and visually contained by existing development in the area. Avoid tall buildings or structures that would be overly intrusive in this elevated location. Use appropriate native species characteristic of diverse chalk landscapes within new planting schemes Maintain/enhance the function/quality of the existing GI network, taking opportunities to strengthen and extend access and habitat links
	4	To promote accessibility and encourage travel by sustainable means	The site falls wholly or partly within 5 of the 10 key accessibility distances mapped by the Council, but is not particularly well located in relation to GP surgeries (>1200m), local shops, primary schools or play equipment (>800m). It is close to existing secondary schools, local/ community centres, bus stops, and accessible greenspace. Overall the site has reasonably good accessibility and there are opportunities for sustainable patterns of travel to develop, although its position in close proximity to the M27 is likely to encourage car use. Mixed effects are predicted.	+/-	+/-	+/-	Ongoing	Operation	Local	Low	Medium	Negligible	Mixed	Yes	Sustainable transport measures should be maximised (e.g. onsite cycle facilities, strengthened links to public transport). A Travel Plan would help to increase use of sustainable modes and could focus on enhancing bus/cycle access to Fareham station to reduce reliance on the M27.

ID1352 Pinks Hill (north-west), Fareham Key Development Quanta: c.0.7ha greenfield site proposed for 17 dwellings at 20-30dph (sites 3013 and 1352 together form site 1998)

					Duration			Tommorrow						Mitigation	
	No.	SEA Objective	Description of predicted effect	Short term	Duration Medium term	Long term	Frequency	Temporary or permanent	Geographic significance	Magnitude	Level of certainty	Scale of significance	Positive or negative	or other action required?	Supporting comments / Proposed mitigation
SEA Objectives		To minimise carbon emissions and promote adaptation to climate change	Proposals will need to comply with D5&RE1 on carbon reduction & sustainable energy, but development and associated traffic emissions are likely to lead to minor significant impacts. Site is not subject to flood risk and is generally neutral in relation to adaptation.		-	-	Ongoing	Con-struction & Operation	Local	Low	Medium	Negligible	Negative	Yes	Designs should consider use of renewable energy (e.g. solar thermal/PV, micro wind, ground source heat, CHP etc.) and provide electric vehicle charging points. Areas of tree cover (carbon sink, urban cooling) should be retained / re-provided. Sustainable drainage measures will be required to demonstrate how surface water run-off will be attenuated to avoid increasing flood risk on site or in surrounding area, but without resulting in impacts to groundwater quality within the SPZ.
	6	To minimise air, water, light and noise pollution	The site is undeveloped and there are no known sources of land contamination, but its position within the SPZ presents a risk of groundwater pollution. Construction is likely to result in minor noise impacts, while minor increases in air and light pollution are predicted for the operational phase.	-	-	-	Ongoing	Con-struction & Operation	Local	Medium	Medium	Minor	Negative	Yes	Following site investigation, design of remediation strategy should include a CEMP to manage risk of mobilising contaminants to ground water resources, and to reduce noise impacts during construction. Sustainable transport measures should be incorporated as per the recommendations above (SEA4).
	7	To conserve and enhance biodiversity	The site is currently in agricultural use and does not contain any areas of Priority Habitat, although hedgerows are present at the boundaries. Impacts to protected/ notable species (e.g. amphibians, badger, bats, birds, reptiles) are possible. Further afield are the Portsmouth Harbour SPA/Ramsar/SSSI (c.540m south-west) and Wallington Way (c.440m south- west) and Wallington Meadow (c.445m north- west) SINCs, although none of these is likely to be directly affected. Negligible negative effects are predicted.	-			Initial	Con-struction	Local	Negligible	Medium	Negligible	Negative	Yes	Ecological surveys and assessment will be required to establish which (if any) protected species may be using the site and to design a suitable mitigation strategy. Hedgerow and treeline habitats to the boundaries should be protected. New habitats (e.g. tree and hedgerow planting, wildflower meadow) should be created via landscaping plans, both to reduce landscape & visual impacts, and to increase robustness of existing habitats.
	8	To conserve and manage natural resources (water, land, minerals, agricultural land, materials)	Proposals will need to comply with requirements of D5&D6 regarding sustainability, but resource use is likely to increase over the short and long term (materials during construction, water resources & household waste during operation). The site contains ALC Grade 2 (15%), a policy-protected minerals site (60%) and minerals deposits (100%), the majority of which would be lost or sterilised by development. The site lies within the SPZ. Moderate negative effects are predicted.		-	-	Ongoing	Con-struction & Operation	Local	Medium	Medium	Minor	Negative	Yes	Soils within built footprint could be removed prior to development for re-use in landscaping and habitat creation elsewhere on site, and commercially viable mineral deposits should be extracted to prevent sterilisation. Pollution protection measures will be required to avoid impacts to ground water sources. Waste materials produced during demolition and groundworks should be re-used on site wherever possible, or re-processed off site for future use in aggregates. Designs should incorporate adequate storage space for recycling, and consider providing communal composting facilities.
		To strengthen the local economy and provide accessible jobs available to residents of the borough	Construction phase will provide local and accessible employment opportunities. Small scale employment will be provided to the north of the site to buffer residential uses from the WTS; this will also provide some minor benefits to SEA9 during operation. Small scale positive effects are predicted over the long term.	+	+	+	Ongoing	Con-struction & Operation	Local	Low	Medium	Negligible	Positive	Yes	Opportunities to provide work-based training during construction should be explored; provision for live/work units may be suitable.

ID1352 Pinks Hill (north-west), Fareham Key Development Quanta: c.0.7ha greenfield site proposed for 17 dwellings at 20-30dph (sites 3013 and 1352 together form site 1998)

No	SEA Objective	Description of predicted effect		Duration		Frequency	Temporary	Geographic	Magnituda	Level of	Scale of	Positive or	Mitigation or other	Supporting comments / Proposed mitigation
NO.	SEA Objective	Description of predicted effect	Short term	Medium term	Long term	riequency	permanent	significance	wagnitude	certainty	significance	negative	action required?	supporting comments / Proposed mitigation
10	To enhance the vitality and viability of centres and respect the settlement hierarchy	Development would not detract from the settlement hierarchy and is likely to support the viability of local centres in Wallington and Fareham. Small scale positive effects are predicted over the long term.	+	+	+	Ongoing	Operation	Local	Low	Medium	Negligible	Positive	No	
11	To create a healthy and safe community	The proposal has no health, education, leisure, community or cultural elements, but some of these services are relatively accessible from the site. The site is poorly located in relation to existing open spaces with just one (The Ridgeway) within 300m, but a new area of open space is to be provided east of the site to buffer residential uses from the A27. Small scale positive effects are predicted over the long term.	+	+	+	Ongoing	Operation	Local	Low	Medium	Negligible	Positive	No	

	Кеу							
		Major negative effect				Negative	Positive	
		Negative effect	-		Severe			Optimal
	The 'Duration' column is noted as:	Positive effect	+	Scale of significance				Major
		Major positive effect	++	is illustrated as:	Moderate			Moderate
		Mixed effects	+/-		Minor			Minor
[Neutral effect			Negligible			Negligible

ID324 North Wallington and Standard Way, Fareham Key Development Quanta: c.0.9ha greenfield site proposed for 21 dwellings at 20-30dph

				Duration			Temporary	Coorrenhia		Louglas	Coolo of	Desitive en	Mitigation	
No.	SEA Objective	Description of predicted effect	Short	Medium	Long	Frequency	or permanent	Geographic significance	Magnitude	Level of certainty	Scale of significance	Positive or negative	or other action	Supporting comments / Proposed mitigation
1	To provide good quality and sustainable housing for all	Significant positive effect predicted over the medium to long term, with 28 dwellings of mixed type/tenure to be provided.	term +	++	term ++	Ongoing	Operation	Local	High	High	Minor	Positive	required?	
2	To conserve and enhance built and cultural heritage	Seven GII listed buildings are located within 500m, together with, two archaeological Yellow alerts and four Green alerts. In addition, Wallington conservation area is c.215m south- west. The settings of these features could be negatively affect by the proposal. Minor negative effects are predicted over the short and long term.	-	-	-	Ongoing	Con-struction & Operation	Local	Medium	Medium	Minor	Negative	Yes	It should be possible to reduce negative effects via a high quality design which responds to and enhances the setting of historical features, and through structural landscaping. A Heritage Statement should be prepared and, where evidence points to potential presence of notable features, mitigation will be required (e.g. recording of special interest features, investigative trenching, watching brief, recovery & interpretation of remains).
3	To conserve and enhance the character of the landscape	The site is within the Portsdown LLCA 11.4 and is typified by open arable downs of fringe character, severed from the wider chalk landscape by the M27. The LCA concludes that the area is of low sensitivity due to the presence of large-scale industrial/ commercial buildings and infrastructure with associated parking, the urban character of signage, lighting, road treatments and site entrances, litter, odour from the recycling/waste transfer station, and the visibility of existing residential development. There is scope to accommodate development without unacceptable adverse effects on valuable landscape resources, and opportunities to mitigate the effects of change by appropriate strengthening of the existing landscape framework. However, there may be a case for retaining the open, undeveloped character of the fields on the eastern side to allow the distinctive topography of the chalk spur and the commanding position and setting of the former Fort to be appreciated. Negligible negative effects are predicted over the long term.	-		-	Ongoing	Con-struction & Operation	Local	Low	Medium	Negligible	Negative	Yes	An LVIA should be carried out to assess and mitigate impacts to sensitive landscape features. In order to protect and enhance the character and quality of landscape resources, views and visual amenity, site proposals should (refer to LCA Part 2, LLCA 11.4): - Avoid significant modification of natural contours through cut & fill operations - Retain and reinforce the existing structure of trees and established vegetation along field boundaries, roads and elsewhere. - Locate development in areas enclosed by existing vegetation or which are less visible - Be well integrated and visually contained by existing vegetation or new planting, or vegetated bunds, to minimise impacts on views and visual amenity. - Be of a scale and character appropriate to existing development in the area. -Avoid tall buildings or structures that would be overly intrusive in this elevated location. - Use appropriate native species characteristic of diverse chalk landscapes within new planting schemes - Maintain/enhance the function/quality of the existing Gi network, taking opportunities to strengthen and extend access and habitat links
4	To promote accessibility and encourage travel by sustainable means	The site falls wholly or partly within 6 of the 10 key accessibility distances mapped by the Council, but is not particularly well located in relation to secondary schools (> 1200m), primary schools or play equipment (> 800m). It is close to existing GP surgeries, local/ community centres, bus stops, and accessible greenspace. Overall the site has reasonably good accessibility and there are opportunities for sustainable patterns of travel to develop, although its position in close proximity to the M27 is likely to encourage car use. Mixed effects are predicted.	+/-	+/-	+/-	Ongoing	Operation	Local	Low	Medium	Negligible	Mixed	Yes	Sustainable transport measures should be maximised (e.g. onsite cycle facilities, strengthened links to public transport). A Travel Plan would help to increase use of sustainable modes and could focus on enhancing bus/cycle access to Fareham station to reduce reliance on the M27.

ID324 North Wallington and Standard Way, Fareham Key Development Quanta: c.0.9ha greenfield site proposed for 21 dwellings at 20-30dph

					Duration			Temporary	Geographic		Level of	Scale of	Positive or	Mitigation or other	
	No.	SEA Objective	Description of predicted effect	Short term	Medium term	Long term	Frequency	or permanent	significance	Magnitude	certainty	significance	negative	action required?	Supporting comments / Proposed mitigation
SEA Objectives	5	To minimise carbon emissions and promote adaptation to climate change	Proposals will need to comply with D5&RE1 on carbon reduction & sustainable energy, but development and associated traffic emissions are likely to lead to minor significant impacts. Site is not subject to flood risk and is generally neutral in relation to adaptation.	-	-	-	Ongoing	Con-struction & Operation	Local	Low	Medium	Negligible	Negative	Yes	Designs should consider use of renewable energy (e.g. solar thermal/PV, micro wind, ground source heat, CHP etc.) and provide electric vehicle charging points. Areas of tree cover (carbon sink, urban cooling) should be retained / re-provided. Sustainable drainage measures will be required to demonstrate how surface water run-off will be attenuated to avoid increasing flood risk on site or in surrounding area, but without resulting in impacts to groundwater quality within the SPZ.
	6	To minimise air, water, light and noise pollution	The site is undeveloped and there are no known sources of land contamination, but its position within the SPZ presents a risk of groundwater pollution. The adjacent (west) Wallington River provides a surface water pathway to Portsmouth Harbour SPA/Ramsar/SSSI, albeit over some distance (c.1.3km along the waterway), and hence water pollution during remediation/ construction is a risk. It is also adjacent to the M27 which will be a long term source of air and noise pollution for future residents. Construction is likely to result in minor noise impacts, while minor increases in air and light pollution are predicted for the operational phase.				Ongoing	Con-struction & Operation	Local	High	Medium	Moderate	Negative	Yes	Noise and pollution attenuation measures will be required to protect future residents from the effects of the M27. Following site investigation, design of remediation strategy should include a CEMP to manage risk of mobilising contaminants to surface and ground water resources, and to reduce noise impacts during construction. Sustainable transport measures should be incorporated as per the recommendations above (SEA4).
	7	To conserve and enhance biodiversity	The site is currently in pastoral use but comprised entirely of Coastal & floodplain grazing marsh Priority Habitat, and woodland and hedgerows are present at the boundaries. Impacts to protected/notable species (e.g. amphibians, badger, bats, birds, reptiles) are possible. Further afield are the Portsmouth Harbour SPA/Ramsar/SSSI (c.875m south) and Wallington Meadow SINC (c.40m west), although none of these is likely to be directly affected. Minor negative effects are predicted.	-	-	-	Ongoing	Con-struction & Operation	Local	Medium	Medium	Minor	Negative	Yes	Ecological surveys and assessment will be required to establish which (if any) protected species may be using the site and to design a suitable mitigation strategy. Loss of Priority Habitats should be avoided/minimised, and habitats of greatest interest should be retained. New habitats (e.g. tree and hedgerow planting, wildflower meadow) should be created via landscaping plans, both to reduce landscape & visual impacts, and to increase robustness of existing habitats.
	8	To conserve and manage natural resources (water, land, minerals, agricultural land, materials)	Proposals will need to comply with requirements of D5&D6 regarding sustainability, but resource use is likely to increase over the short and long term (materials during construction, water resources & household waste during operation). The site is 100% ALC Grade 2 and contains policy-protected minerals deposits (66%), the majority of which would be lost or sterilised by development. The site lies within the SPZ. Moderate negative effects are predicted.			-	Ongoing	Con-struction & Operation	Local	High	Medium	Moderate	Negative	Yes	Soils within built footprint could be removed prior to development for re-use in landscaping and habitat creation elsewhere on site, and commercially viable mineral deposits should be extracted to prevent sterilisation. Pollution protection measures will be required to avoid impacts to ground water sources. Waste materials produced during demolition and groundworks should be re-used on site wherever possible, or re-processed off site for future use in aggregates. Design should incorporate adequate storage space for recycling, and consider providing communal composting facilities.

ID324 North Wallington and Standard Way, Fareham Key Development Quanta: c.0.9ha greenfield site proposed for 21 dwellings at 20-30dph

No	SEA Objective	Description of predicted effect		Duration		Frequency	Temporary	Geographic	Magnitude	Level of		Positive or	Mitigation or other	Supporting comments / Proposed mitigation
NO.	SEA Objective	Description of predicted effect	Short term	Medium term	Long term	Trequency	permanent	significance	Magnitude	certainty	significance	negative	action required?	Supporting comments / Proposed mitigation
9	To strengthen the local economy and provide accessible jobs available to residents of the borough	Construction phase will provide local and accessible employment opportunities; operation phase would be neutral as no employment or other job-creating uses are proposed. Small scale positive effects are predicted over the short to medium term.	+	+		Initial	Con-struction	Local	Low	Medium	Negligible	Positive	Yes	Opportunities to provide work-based training during construction should be explored; provision for live/work units may be suitable.
10	To enhance the vitality and viability of centres and respect the settlement hierarchy	Development would not detract from the settlement hierarchy and is likely to support the viability of local centres in Wallington and Fareham. Small scale positive effects are predicted over the long term.	+	+	+	Ongoing	Operation	Local	Low	Medium	Negligible	Positive	No	
11	To create a healthy and safe community	The proposal has no health, education, leisure, community or cultural elements, but some of these services are relatively accessible from the site. The site is poorly located in relation to existing open spaces with just one (Wallington Water Meadow) within 300m. Minor negative effects are predicted over the long term.	-	-	-	Ongoing	Operation	Local	Medium	Medium	Minor	Negative	No	Opportunities should be explored to provide new open spaces or improve access to existing areas.

Key								
		Major negative effect				Negative	Positive	
		Negative effect	-		Severe			Optimal
The 'Du	uration' column is noted as:	Positive effect	+	Scale of significance				Major
		Major positive effect	++	is illustrated as:	Moderate			Moderate
		Mixed effects	+/-		Minor			Minor
		Neutral effect			Negligible			Negligible

ID3032 Moraunt Drive, Portchester

Key Development Quanta: c.1.1ha greenfield site proposed for 49 dwellings

					Duration			Temporary	Geographic		Level of	Scale of	Positive or	Mitigation or other	
	No.	SEA Objective	Description of predicted effect	Short term	Medium term	Long term	Frequency	or permanent	significance	Magnitude	certainty	significance	negative	action required?	Supporting comments / Proposed mitigation
	1	To provide good quality and sustainable housing for all	Significant positive effect predicted over the medium to long term, with c.40 dwellings of mixed type/tenure to be provided.	+	++	++	Ongoing	Operation	Sub-Regional	High	High	Minor	Positive	No	
	2	To conserve and enhance built and cultural heritage	No known heritage or archaeological features on site or within 500m. No significant effects predicted.									Neutral		No	
	3	To conserve and enhance the character of the landscape	The site is within the Cams - Wicor Coastal Plain LLCA 12.1c and is typlified by open coastal plain of fringe character, forming an area of 'captured' farmland bounded by roads (including the M27), railway and urban areas. The LCA concludes that the area is of moderate sensitivity, characterised by a small-scale patchwork of open amenity grassland, strong belts of trees and areas of woodland, scrub and rough grassland, squeezed between built development to the north and the open water of Portsmouth Harbour to the south. The vegetation cover makes a significant contribution to the character and quality of the open spaces within this corridor, providing urban development. Overall the LLCA is of moderate to high landscape quality. Significant effects are likely, both during construction and through impacts on the setting of Portsmouth Harbour. Moderate negative effects on SEA3 are predicted over the long term.				Ongoing	Con-struction & Operation	Local	High	High	Moderate	Negative	Yes	An LVIA should be carried out to assess and mitigate impacts to sensitive landscape features. In order to protect and enhance the character and quality of landscape resources, views and visual amenity, site proposals should (refer to LCA Part 2, LLCA 12.1): - Avoid damage or disturbance to features of recognised ecological value - Be of a scale and character appropriate to the locality (e.g. individual or small groups of detached dwellings in large, well-treed plots) - Avoid the introduction of buildings or structures that would be visually prominent within the open, flat landscape - Use native species appropriate to the locality and soil conditions within new planting schemes - Maintain/enhance the function/quality of the existing GI network, taking opportunities to strengthen and extend access and habitat links
	4	To promote accessibility and encourage travel by sustainable means	The site falls wholly or partly within 5 of the 10 key accessibility distances mapped by the Council, but is not particularly well located in relation to GP surgeries, secondary schools or local centres (>1200m), or community centres (>800m). It is close to primary schools, play equipment, local shops, bus stops and accessible greenspace. Overall the site has moderately good accessibility and there are opportunities for sustainable patterns of travel to develop. Small scale positive effects are predicted over the long term.		+	+	Ongoing	Operation	Local	Low	Medium	Negligible	Negative	Yes	Sustainable transport measures should be maximised (e.g. onsite cycle facilities, strengthened links to public transport). A Travel Plan would help to increase use of sustainable modes and could focus on enhancing bus/cycle access to Portchester station.
SEA Objectives	5	To minimise carbon emissions and promote adaptation to climate change	Proposals will need to comply with D5&RE1 on carbon reduction & sustainable energy, but development and associated traffic emissions are likely to lead to minor significant impacts. Site is not subject to flood risk and is generally neutral in relation to adaptation.	-	-	-	Ongoing	Con-struction & Operation	Local	Low	Medium	Negligible	Negative	Yes	Designs should consider use of renewable energy (e.g. solar thermal/PV, micro wind, ground source heat, CHP etc.) and provide electric vehicle charging points. Areas of tree cover (carbon sink, urban cooling) should be retained / re-provided. Sustainable drainage measures will be required to demonstrate how surface water run-off will be attenuated to avoid increasing flood risk on site or in surrounding area.

ID3032 Moraunt Drive, Portchester

Key Development Quanta: c.1.1ha greenfield site proposed for 49 dwellings

				Duration			Temporary	Geographic		Level of	Scale of	Positive or	Mitigation or other	
No.	SEA Objective	Description of predicted effect	Short term	Medium term	Long term	Frequency	or permanent	significance	Magnitude	certainty	significance		action required?	Supporting comments / Proposed mitigation
6	To minimise air, water, light and noise pollution	The site is undeveloped, not subject to significant sources of pollution (e.g. AQMA, M27 or historic landfill) and is not within the SPZ. Construction is likely to result in minor noise impacts, while minor increases in air and light pollution are predicted for the operational phase.	-	-	-	Ongoing	Con-struction & Operation	Local	Low	Medium	Negligible	Negative	Yes	Sustainable transport measures should be incorporated as per the recommendations above (SEA4).
7	To conserve and enhance biodiversity	The site is comprised of rough grassland and scrub and does not contain any areas of Priority Habitat, although woodland is present at the western boundary. Impacts to protected/ notable species (e.g. badger, bats, birds, reptiles) are possible. Further afield are the Portsmouth Harbour SPA/Ramsar/SSSI (c.240m south), although none of these is likely to be directly affected. Negligible negative effects are predicted.	-			Initial	Con-struction	Local	Negligible	Medium	Negligible	Negative	Yes	Ecological surveys and assessment will be required to establish which (if any) protected species may be using the site and to design a suitable mitigation strategy. Woodland habitats to the west should be protected. New habitats (e.g. tree and hedgerow planting, wildflower meadow and wetland associated with sustainable drainage measures) should be created via landscaping plans, both to reduce landscape & visual impacts, and to increase robustness of existing habitats.
8	To conserve and manage natural resources (water, land, minerals, agricultural land, materials)	Proposals will need to comply with requirements of D5&D6 regarding sustainability, but resource use is likely to increase over the short and long term (materials during construction, water resources & household waste during operation). No policy-protected minerals deposits or land of high agricultural quality would be affected. Negligible negative effects are predicted.	-	-	-	Ongoing	Con-struction & Operation	Local	Low	Medium	Negligible	Negative	Yes	Waste materials produced during demolition and groundworks should be re-used on site wherever possible, or re-processed off site for future use in aggregates. Designs should incorporate adequate storage space for recycling, and consider providing communal composting facilities.
9	To strengthen the local economy and provide accessible jobs available to residents of the borough	Construction phase will provide local and accessible employment opportunities; operation phase would be neutral as no employment or other job-creating uses are proposed. Small scale positive effects are predicted over the short to medium term.	+	+		Initial	Con-struction	Local	Low	Medium	Negligible	Positive	Yes	Opportunities to provide work-based training during construction should be explored; provision for live/work units may be suitable.
10	To enhance the vitality and viability of centres and respect the settlement hierarchy	Development would not detract from the settlement hierarchy and is likely to support the viability of local centres in Portchester. Small scale positive effects are predicted over the long term.	+	+	+	Ongoing	Operation	Local	Low	Medium	Negligible	Positive	No	
11	To create a healthy and safe community	The site forms part of Commodore Park open space, and would result in its partial loss. The proposal has no health, education, leisure, community or cultural elements, but is reasonably well located in relation to existing open spaces. Minor negative effects are predicted.	-	-	-	Ongoing	Con-struction & Operation	Local	Medium	Medium	Minor	Negative	Yes	Provision should be made to maintain or improve access to the remaining part of Commodore Park for nearby residents.

Кеу							
	Major negative effect				Negative	Positive	
	Negative effect	-		Severe			Optimal
The 'Duration' column is noted as:	Positive effect	+	Scale of significance				Major
	Major positive effect	++	is illustrated as:	Moderate			Moderate
	Mixed effects	+/-		Minor			Minor
	Neutral effect			Negligible			Negligible

ID20 Standard Way, Wallington <u>Key Development Quanta</u>: c.0.6ha greenfield site proposed for 2,000m² employment (B2/B8) floorspace

				Duration			Temporary					D	Mitigation	
No.	SEA Objective	Description of predicted effect	Short term	Medium term	Long term	Frequency	or permanent	Geographic significance	Magnitude	Level of certainty	Scale of significance	Positive or negative	or other action required?	Supporting comments / Proposed mitigation
1	To provide good quality and sustainable housing for all	Neutral in relation to housing provision									Neutral		No	
2	To conserve and enhance built and cultural heritage	Five GII listed buildings are located within 500m, together with one archaeological Yellow alert and five Green alerts. In addition, Wallington conservation area is c.425m west. The settings of these features could be negatively affect by the proposal. Minor negative effects are predicted over the short and long term.	-	-	-	Ongoing	Con-struction & Operation	Local	Medium	Medium	Minor	Negative	Yes	It should be possible to reduce negative effects via a high quality design which responds to and enhances the setting of historical features, and through structural landscaping. A Heritage Statement should be prepared and, where evidence points to potential presence of notable features, mitigation will be required (e.g. recording of special interest features, investigative trenching, watching brief, recovery & interpretation of remains).
3	To conserve and enhance the character of the landscape	The site is within the Portsdown LLCA 11.4 and is typified by open arable downs of fringe character, severed from the wider chalk landscape by the M27. The LCA concludes that the area is of low sensitivity due to the presence of large-scale industrial/ commercial buildings and infrastructure with associated parking, the urban character of signage, lighting, road treatments and sile entrances, litter, odour from the recycling/waste transfer station, and the visibility of existing residential development. There is scope to accommodate development without unacceptable adverse effects on valuable landscape resources, and opportunities to mitigate the effects of change by appropriate strengthening of the existing landscape framework. Furthermore, allocation will help to reduce development pressure in other, more sensitive parts of the borough. Minor positive effects are predicted over the long term.	+	÷	+	Ongoing	Con-struction & Operation	Local	Medium	Medium	Minor	Positive	Yes	In order to protect and enhance the character and quality of landscape resources, views and visual amenity, site proposals should (refer to LCA Part 2, LLCA 11.4): - Avoid significant modification of natural contours through cut & fill operations - Retain and reinforce the existing structure of trees and established vegetation along field boundaries, roads and elsewhere. - Locate development in areas enclosed by existing vegetation or which are less visible - Be well integrated and visually contained by existing vegetation or we planting, or vegetated bunds, to minimise impacts on views and visual amenity. - Be of a scale and character appropriate to existing development in the area. -Avoid tall buildings or structures that would be overly intrusive in this elevated location. - Use appropriate native species characteristic of diverse chalk landscapes within new planting schemes - Maintain/enhance the function/quality of the existing GI network, taking opportunities to strengthen and extend access and habitat links
4	To promote accessibility and encourage travel by sustainable means	The site falls wholly or partly within 3 of the 10 key accessibility distances mapped by the Council, but is not particularly well located in relation to GP surgeries or secondary schools (>1200m), primary schools or play equipment (>800m) or bus stops (>600m). It is close to existing local/community centres and accessible greenspace. Overall the site has poor accessibility and there are limited opportunities for sustainable patterns of travel to develop, and its position in close proximity to the M27 is likely to encourage car use. Small scale negative effects are predicted.			-	Ongoing	Operation	Local	Low	Medium	Negligible	Negative	Yes	Sustainable transport measures should be maximised (e.g. onsite cycle facilities, strengthened links to public transport). A Travel Plan would help to increase use of sustainable modes and could focus on enhancing bus/cycle access to Fareham station to reduce reliance on the M27.

ID20 Standard Way, Wallington Key Development Quanta: c.0.6ha greenfield site proposed for 2,000m² employment (B2/B8) floorspace

					Duration			Temporary						Mitigation	
	No.	SEA Objective	Description of predicted effect	Short term	Medium term		Frequency	or permanent	Geographic significance	Magnitude	Level of certainty	Scale of significance	Positive or negative	or other action required?	Supporting comments / Proposed mitigation
SEA Objectives		To minimise carbon emissions and promote adaptation to climate change	Proposals will need to comply with D5&RE1 on carbon reduction & sustainable energy, but development and associated traffic emissions are likely to lead to minor significant impacts. Site is not subject to flood risk and is generally neutral in relation to adaptation.	-	-	-	Ongoing	Con-struction & Operation	Local	Low	Medium	Negligible	Negative	Yes	Designs should consider use of renewable energy (e.g. solar thermal/PV, micro wind, ground source heat, CHP etc.) and provide electric vehicle charging points. Areas of tree cover (carbon sink, urban cooling) should be retained / re-provided. Sustainable drainage measures will be required to demonstrate how surface water run-off will be attenuated to avoid increasing flood risk on site or in surrounding area, but without resulting in impacts to groundwater quality within the SPZ.
	6	To minimise air, water, light and noise pollution	The site is undeveloped and there are no known sources of land contamination, but its position within the SPZ presents a risk of groundwater pollution. The adjacent M27 will be a long term source of air and noise pollution for future workers at the site. Construction is likely to result in minor noise impacts, while minor increases in air and light pollution are predicted for the operational phase.	-	-	-	Ongoing	Con-struction & Operation	Local	Medium	Medium	Minor	Negative	Yes	Noise and pollution attenuation measures should be considered to protect future workers from the effects of the M27. Following site investigation, design of remediation strategy should include a CEMP to manage risk of mobilising contaminants to ground water resources, and to reduce noise impacts during construction. Sustainable transport measures should be incorporated as per the recommendations above (SEA4).
	7	To conserve and enhance biodiversity	The site is currently in pastoral use but comprised entirely of Coastal & floodplain grazing marsh Priority Habitat, and woodland and hedgerows are present at the boundaries. Impacts to protected/ notable species (e.g. amphibians, badger, bats, birds, reptiles) are possible. Further afield are the Portsmouth Harbour SPA/Ramsar/SSSI (c.880m south) and Wallington Meadow SINC (c.205m west), although none of these is likely to be directly affected. Minor negative effects are predicted.	-	-	-	Ongoing	Con-struction & Operation	Local	Medium	Medium	Minor	Negative	Yes	Ecological surveys and assessment will be required to establish which (if any) protected species may be using the site and to design a suitable mitigation strategy. Loss of Priority Habitats should be avoided/ minimised, and habitats of greatest interest should be retained. New habitats (e.g. tree and hedgerow planting, wildflower meadow) should be created via landscaping plans, both to reduce landscape & visual impacts, and to increase robustness of existing habitats.
		To conserve and manage natural resources (water, land, minerals, agricultural land, materials)	Proposals will need to comply with requirements of D5&D6 regarding sustainability and resource efficiency, but resource use is likely to increase over the short and long term (materials during construction, water resources & waste during operation). The site is 100% ALC Grade 2 and contains policy-protected minerals deposits (100%), which would be lost or sterilised by development. The site lies within the SPZ. Moderate negative effects are predicted.			-	Ongoing	Con-struction & Operation	Local	High	Medium	Moderate	Negative	Yes	Soils within built footprint could be removed prior to development for re-use in landscaping and habitat creation elsewhere on site, and commercially viable mineral deposits should be extracted to prevent sterilisation. Pollution protection measures will be required to avoid impacts to ground water sources. Waste materials produced during demolition and groundworks should be re-used on site wherever possible, or re-processed off site for future use in aggregates. Designs should incorporate adequate storage space for recycling, and consider providing communal composting facilities.
	9	To strengthen the local economy and provide accessible jobs available to residents of the borough	The allocation makes a relatively minor but important contribution to overall employment land needs, and will provide additional jobs and economic productivity. Construction phase will provide local and accessible employment opportunities. Minor positive effects are predicted over the long term.	+	+	+	Ongoing	Con-struction & Operation	Local	Medium	Medium	Minor	Positive	Yes	Opportunities to provide work-based training during construction should be explored.

ID20 Standard Way, Wallington

Key Development Quanta: c.0.6ha greenfield site proposed for 2,000m² employment (B2/B8) floorspace

No	SEA Objective	Description of predicted effect		Duration		Frequency	Temporary or	Geographic	Magnitude	Level of	Scale of	Positive or	Mitigation or other	Supporting comments / Proposed mitigation
INO.	SEA Objective	Description of predicted effect	Short term	Medium term	Long term	Frequency	permanent	significance	wagnitude	certainty	significance	negative	action required?	supporting comments / Proposed mitigation
	To enhance the vitality and viability of centres	Development is neither likely to detract from the settlement hierarchy, nor significantly support the viability of local centres in Wallington and Fareham.									Neutral		No	
11	To create a healthy and safe community	The proposal has no open space, health, education, leisure, community or cultural elements, but there will be no loss of these facilities either.									Neutral		No	

Ke	≩y							
		Major negative effect				Negative	Positive	
		Negative effect	-		Severe			Optimal
Th	e 'Duration' column is noted as:	Positive effect	+	Scale of significance				Major
		Major positive effect	++	is illustrated as:	Moderate			Moderate
		Mixed effects	+/-		Minor			Minor
		Neutral effect			Negligible			Negligible

ID3113 Daedalus East (Faraday) - Extended

Key Development Quanta: intensification and expansion of the existing strategic employment allocation to provide 40,000m² employment (B1/B2/B8) floorspace

					Duration			Temporary	Geographic		Level of	Scale of	Positive or	Mitigation or other	
	No.	SEA Objective	Description of predicted effect	Short	Medium	Long	Frequency	or permanent	significance	Magnitude	certainty	significance	negative	action	Supporting comments / Proposed mitigatio
	1	To provide good quality and sustainable housing for all	Neutral in relation to housing provision	term	term	term						Neutral		required? No	
	2	To conserve and enhance built and cultural heritage	Daedalus East contains 14 unlisted historic buildings (the hangers) and a large part of the HMS Daedalus Airfield HCC Archaeology Yellow Alert. Yellow Alerts are archaeological sites of known complexity, importance and extent. Depending on the scale, massing and design of development proposals, the historic buildings and archaeological remains could be negatively affected directly, while their setting would also be at risk of deteriorating. The next nearest heritage assets are a group of GII listed buildings at Shoot Farm c.340m east, which are unlikely to be directly affected due to their distance from the site. Minor negative effects are predicted.	-	-	-	Ongoing	Con-struction & Operation	Local	Medium	Medium	Minor	Negative	Yes	It should be possible to reduce negative effect via a high quality design which responds to and enhances the setting of historical features, and/or incorporates them into the fabric of development. A Heritage Statement should be prepared and, where evidence points to potential presence of notable features, mitigation will be required (e.g. recording of special interest features, investigative trenching watching brief, recovery & interpretation of remains).
	3	To conserve and enhance the character of the landscape	The site is not within an area of directly constrained landscape capacity, and allocation will help to reduce development pressure in other, more sensitive parts of the borough. It is, however, adjacent to Woodcot - Alver Valley LCA 8.2c, an area of open coastal plain and enclosed coastal amenity land of high landscape sensitivity (within the Stubbington - Fareham Strategic Gap) and low development capacity. Depending on the scale, massing and form of development, significant landscape impacts are possible by diminishing the coastal and rural character of adjacent land and impinging on the role of the strategic gap. On balance, mixed effects are predicted over the long term.	+/-	+/-	+/-	Ongoing	Con-struction & Operation	Local	Medium	Low	Minor	Mixed	Yes	In order to mitigate impacts on the character and quality of adjacent landscape resources, views and visual amenity, site proposals should (refer to LCA Part 2, LLCA 8.2): - Maintain/strengthen existing cover of trees, hedgerows and other mature vegetation at the east boundary to minimise impacts to the rural character of the surrounding landscape - Avoid tall buildings or large structures that would be particularly prominent in the open, fla landscape
	4	To promote accessibility and encourage travel by sustainable means	Daedalus East is relatively isolated from local shops, facilities and sustainable transport connections other than the local bus network. Planned improvements to the transport network may help to alleviate this, but could also further encourage reliance on non-sustainable modes. Future travel patterns are likely to be car- oriented, further encouraged by the new link road. Small scale negative effects are predicted over the long term.		-	-	Ongoing	Operation	Local	Low	Medium	Negligible	Negative	Yes	Sustainable transport measures should be maximised (e.g. onsite cycle facilities, strengthened links to public transport). A Trav Plan would help to increase use of sustainable modes and could focus on enhancing bus/cycl access to Fareham station and the Fareham- Gosport BRT.
SEA Objectives	5	To minimise carbon emissions and promote adaptation to climate change	Proposals will need to comply with D5&RE1 on carbon reduction & sustainable energy. But scale of development and associated traffic emissions are likely to lead to minor significant impacts, particularly during construction phases Site not subject to flood risk and is generally neutral in relation to adaptation.		-	-	Ongoing	Con-struction & Operation	Local	Medium	Medium	Minor	Negative	Yes	Designs should consider use of renewable energy (e.g. solar thermal/PV, micro wind, ground source heat, CHP etc.) and provide electric vehicle charging points. Sustainable drainage measures will be required to demonstrate how surface water run-off will be attenuated to avoid increasing flood risk on site or in surrounding area.
SE/	6	To minimise air, water, light and noise pollution	The site is not subject to significant sources of pollution (e.g. AQMA, M27 or historic landfill) and is not within the SPZ. Construction is likely to result in minor noise impacts, while minor increases in air and light pollution are predicted for the operational phase.	-	-	-	Ongoing	Con-struction & Operation	Local	Low	Medium	Negligible	Negative	Yes	Construction programme should include a CEMP to reduce noise impacts. Sustainable transport measures should be incorporated as per the recommendations above (SEA4).

ID3113 Daedalus East (Faraday) - Extended

Key Development Quanta: intensification and expansion of the existing strategic employment allocation to provide 40,000m² employment (B1/B2/B8) floorspace

 				Duration			Temporary						Mitigation	
No.	SEA Objective	Description of predicted effect	Short term	Medium	Long term	Frequency	or permanent	Geographic significance	Magnitude	Level of certainty	Scale of significance	Positive or negative	or other action required?	Supporting comments / Proposed mitigation
7	To conserve and enhance biodiversity	Undeveloped parts of the site are dominated by managed grassland, although there is a small area of woodland at the east boundary. Impacts to protected/ notable species (e.g. badger, bats, birds, reptiles) are possible. It forms part of Brent goose/wader site F13 which is of uncertain importance. Further afield are the Solent & Soton Water SPA/Ramsar/SSSI (c.950m west) and Shoot Farm Wood & Fen and Lee-on- Solent Golf Course SINCs (c.30m east), although none of these is likely to be directly affected. Small scale negative effects are possible during the construction phase.	-			Initial	Con-struction	Local	Medium	Medium	Minor	Negative	Yes	Ecological surveys and assessment will be required to establish which (if any) protected species may be using the site and to design a suitable mitigation strategy, including for Brent goose & waders. Habitats of greatest interest should be retained, e.g. woodland and mature hedgerows should be incorporated into development layout. New habitats (e.g. tree and hedgerow planting, wildflower meadow and wetland associated with sustainable drainage measures) should be created via landscaping plans, both to reduce landscape & visual impacts, and to increase robustness of existing habitats.
8	To conserve and manage natural resources (water, land, minerals, agricultural land, materials)	Proposals will need to comply with requirements of D5&D6 regarding sustainability, but resource use is likely to increase over the short and long term (materials during construction, water resources & commercial waste during operation). A small area in the north-east of the site is ALC Grade 3a (2%), while 88% overlies policy-protected minerals deposits (sand/gravel), the majority of which would be lost/sterilised by development, although given the site is designated as an Enterprise Zone and in use as an airfield, these resources are perhaps unlikely to be called upon in any case. Minor negative effects are predicted.			-	Ongoing	Con-struction & Operation	Local	Medium	Medium	Minor	Negative	Yes	Soils within built footprint could be removed prior to development for re-use in landscaping and habitat creation elsewhere on site, and commercially viable mineral deposits should be extracted to prevent sterilisation. Waste materials produced during demoiltion and groundworks should be re-used on site wherever possible, or re-processed off site for future use in aggregates. Designs should incorporate adequate storage space for recycling.
9	To strengthen the local economy and provide accessible jobs available to residents of the borough	The allocation makes a significant contribution to the borough's overall employment land needs, while economic productivity at the Solent Enterprise Zone is of sub-regional importance. Construction phase will provide local and accessible employment opportunities. Positive effects are predicted over the long term.	+	++	++	Ongoing	Con-struction & Operation	Sub-regional	High	Medium	Major	Positive	Yes	Opportunities to provide work-based training during construction should be explored.
10	To enhance the vitality and viability of centres and respect the settlement hierarchy	Development is neither likely to detract from the settlement hierarchy, nor significantly support the viability of local centres in Wallington and Fareham.									Neutral		No	
11	To create a healthy and safe community	The proposal has no open space, health, education, leisure, community or cultural elements, but there will be no loss of these facilities either.									Neutral		No	

К	ley							
		Major negative effect				Negative	Positive	
		Negative effect	-		Severe			Optimal
Т	he 'Duration' column is noted as:	Positive effect	+	Scale of significance	Major			Major
		Major positive effect	++	is illustrated as:	Moderate			Moderate
		Mixed effects	+/-		Minor			Minor
		Neutral effect			Negligible			Negligible

Urban Edge Environmental Consulting Ltd

Unit 5 | Westergate Business Centre | Brighton | BN2 4QN T: 01273 68 67 66 | E: enquiries@ueec.co.uk www.ueec.co.uk | 🥑 @UrbanEdgeEnviro © Urban Edge Environmental Consulting Ltd 2017

Urban Edge Environmental Consulting Ltd

Unit 5 | Westergate Business Centre | Brighton | BN2 4QN

T: 01273 68 67 66 | E: enquiries@ueec.co.uk

www.ueec.co.uk | 🔰 @UrbanEdgeEnviro

© Urban Edge Environmental Consulting Ltd 2017

URBAN EDGE ENVIRONMENTAL CONSULTING

NATURAL PROGRESSION